STRATEGIC ENVIRONMENTAL ASSESSMENT ENVIRONMENTAL REPORT

FOR THE

WILD ATLANTIC WAY OPERATIONAL PROGRAMME 2015-2019

for: Fáilte Ireland

88-95 Amiens Street Dublin 1



by: CAAS Ltd.

2nd Floor, The Courtyard,25 Great Strand Street,Dublin 1



AUGUST 2015

Table of Contents

List of A	Abbreviations	V
Glossar	у	vi
Section	1 SEA Introduction and Background	1
1.1	Introduction and Terms of Reference	1
1.2	SEA Definition	
1.3	SEA Directive and its transposition into Irish Law	
1.4	Implications for the Programme and Fáilte Ireland	1
Section	2 The Operational Programme	3
2.1	Introduction	3
2.2	Background and Context	
2.3	Programme Area and Route	7
2.4	Route Development	
2.5	Wild Atlantic Way Vision and Goals	
2.6	Relationship with other relevant Plans and Programmes	10
Section	3 SEA Methodology	28
3.1	Introduction to the Iterative Approach	28
3.2	Appropriate Assessment and Integrated Biodiversity Impact Assessment	
3.3	Decision to Undertake SEA	
3.4	Scoping	
3.5	Environmental Report	
3.6	SEA Statement	
3.7	Difficulties Encountered	35
Section	4 Relevant aspects of the current state of the Environment	37
4.1	Introduction	
4.2	Likely Evolution of the Environment in the Absence of a new Programme	
4.3	Biodiversity and Flora and Fauna	
4.4	Population and Human Health	
4.5	Soil	
4.6	Water	
4.7	Air and Climatic Factors	
4.8 4.9	Material Assets	
4.9 4.10	Cultural Heritage Landscape	
	·	
Section	5 Strategic Environmental Objectives	70
5.1	Introduction	
5.2	Biodiversity, Flora and Fauna	
5.3	Population and Human Health	
5.4	Soil	
5.5	Water	
5.6	Air and Climatic Factors	
5.7 5.8	Material AssetsCultural Heritage	
5.0	Cultural Fictilaus	/9

5.9	Landscape	80
Section	6 Description of Alternatives	82
6.1	Introduction	82
6.2	Rational for Alternative Development	
6.3	Alternatives	
Section	7 Evaluation of Alternatives	84
7.1	Introduction	84
7.2	Methodology	
7.3	Cumulative Effects	
7.4	Detailed Evaluation of Alternatives	
Section	8 Evaluation of Programme Provisions	97
8.1	Overall Findings (including Transboundary)	97
8.2	Methodology	97
8.3	Appropriate Assessment	
8.4	Residual Non-Significant Adverse Effects	100
8.5	Interrelationship between Environmental Components	
8.6	Regional Assessment	
8.7	Detailed Evaluation of Operational Programme Provisions	105
Section	9 Mitigation Measures	122
9.1	Introduction	122
9.2	Engagement by Fáilte Ireland	
9.3	Consultation with Environmental Authorities	122
9.4	Early Consideration of Alternatives	
9.5	Iterative Approach to Preparation of the Operational Programme	
9.6	Detailed Monitoring Strategy and Guidelines for Local Authorities	124
Section	10 Monitoring Measures	130
10.1	Introduction	130
10.2	Updating Monitoring Measures	130
10.3	Indicators and Targets	130
10.4	Sources	
10.5	Reporting	
10.6	Thresholds and Corrective Action	131
Section	11 SEA Summary Table	136
Appendi	lix I: Detailed Assessment of candidate Discovery Point	s and Embarkment
	in 11 Detailed Assessment of Canadacte Discovery Found	
	lix II: Non-Technical Summary	_

List of Figures

Figure 2.1 Tourists motoring past Long Tunnel Cottage, Glengariff, Co. Cork, circa 1906/	07. NLI ref.
LCAB 08742	5
Figure 2.2 Wild Atlantic Way Route	9
Figure 3.1 Overview of Operational Programme/SEA/AA Process and Outputs	29
Figure 3.2 SEA and AA Requirements	
Figure 4.1 Natura 2000 sites within 15km of the Wild Atlantic Way Programme Area and	River Basin
Districts	42
Figure 4.2 CORINE Landcover Mapping 2012	43
Figure 4.3 Natural Heritage Areas, Proposed NHAs and Areas likely to contain Annex I H	labitats and
Water Management Units	44
Figure 4.4 Natural Heritage Regional Zones	45
Figure 4.5 River Basin Management Districts and International River Basin Districts across	Ireland and
Northern Ireland	51
Figure 4.6 Surface Water Status in Ireland	
Figure 4.7 Surface Water Status in Northern Ireland	53
Figure 4.8 Ground Water Status in Ireland	54
Figure 4.9 Entries to the Register of Protected Areas in Ireland	55
Figure 4.10 Entries to the Record of Monuments and Places	63
Figure 4.11 Cultural Heritage Regional Zones	64
Figure 4.12 Landscape Regional Zones	68
Figure 7.1 Decision Tree for Selected Alternative	96
Figure 8.1 Assessment of Regional Assimilative Capacity	104

List of Tables

Table 2.1 Visitor Numbers at the Cliffs of Moher Visitor centre 2007 - 2014	6
Table 2.2 Relationship with Legislation and Other Plans and Programmes	11
Table 3.1 Checklist of Information included in this Environmental Report	36
Table 4.1 Regional Assessment of Natural Heritage	46
Table 4.2 Regional Assessment of Cultural Heritage	65
Table 4.3 Regional Assessment of Landscape	
Table 7.1 Strategic Environmental Objectives	
Table 7.2 Criteria for appraising the effect of Alternatives on SEOs	85
Table 7.3 SEA Availability for Selected Policies/Strategies/Plans/Programmes	86
Table 7.4 Strategic Evaluation of Alternatives against SEOs	93
Table 7.5 Further Detail on Effects Arising from the Selected Alternative	95
Table 8.1 Criteria for appraising the effect of Programme provisions on SEOs	99
Table 8.2 Strategic Environmental Objectives	99
Table 8.3 Residual Adverse Effects	100
Table 8.4 Presence of Interrelationships between Environmental Components	102
Table 9.1 Provisions contained in Operational Programme Appendix 'Environmental M	anagement for
Local Authorities and Others'	125
Table 10.1 Selected Indicators, Targets and Monitoring Sources	133
Table 11.1 SEA Summary Table	

List of Abbreviations

AA Appropriate Assessment

ACA Architectural Conservation Area

ATSEBI Assessment of Trophic Status of Estuaries and Bays in Ireland

CFRAM Catchment Flood Risk Assessment and Management

CSO Central Statistics Office

DAHG Department of Arts, Heritage and the Gaeltacht

DCENRDepartment of Communications, Energy and Natural Resources**DEHLG**Department of the Environment, Heritage and Local Government**DECLG**Department of the Environment, Community and Local Government

EPA Environmental Impact Assessment
EPA Environmental Protection Agency
EQS Environmental Quality Standard

EU European Union

GSI Geological Survey of Ireland

NHA Natural Heritage Area

NIAH National Inventory of Architectural Heritage

NRA National Roads Authority

NSS National Spatial Strategy

OPW Office of Public Works

PAS Priority Action Substance

RAL Remedial Action List

RBD River Basin District

RMP Record of Monuments and Places

RPA Register of Protected Areas
RPS Record of Protected Structures
RPGs Regional Planning Guidelines
RBMP River Basin Management Plan
SAC Special Area of Conservation

SEA Strategic Environmental Assessment
SEO Strategic Environmental Objective
SFRA Strategic Flood Risk Assessment
SI No. Statutory Instrument Number

SPA Special Protection Area

WFD Water Framework Directive
WSSP Water Services Strategic Plan

Glossary

Appropriate Assessment

The obligation to undertake Appropriate Assessment derives from Article 6(3) and 6(4) of the Habitats Directive 92/43/EEC. AA is a focused and detailed impact assessment of the implications of a strategic action (such as a plan or programme) or project, alone and in combination with other strategic actions and projects, on the integrity of a Natura 2000 site in view of its conservation objectives.

Biodiversity and Flora and Fauna

Biodiversity is the variability among living organisms from all sources including inter alia, terrestrial, marine and other aquatic ecosystems and the ecological complexes of which they are a part; this includes diversity within species, between species and of ecosystems' (United Nations Convention on Biological Diversity 1992).

Flora is all of the plants found in a given area.

Fauna is all of the animals found in a given area.

Biotic Index Values (Q Values)

The Biotic Index Values, or Q values, are assigned to rivers in accordance with biological monitoring of surface waters - low Q ratings, as low as Q1, are indicative of low biodiversity and polluted waters, and high Q ratings, as high as Q5, are indicative of high biodiversity and unpolluted waters. Good status as defined by the Water Framework Directive equates to approximately Q4 in the national scheme of biological classification of rivers as set out by the Environmental Protection Agency.

Environmental Problems

Annex I of Directive 2001/42/EC of the European Parliament and of the Council of Ministers, of 27th June 2001, on the assessment of the effects of certain Plans and programmes on the environment (the Strategic Environmental Assessment Directive) requires that information is provided on 'any existing environmental problems which are relevant to the plan or programme', thus, helping to ensure that the proposed strategic action does not make existing environmental problems worse.

Environmental problems arise where there is a conflict between current environmental conditions and ideal targets. If environmental problems are identified at the outset they can help focus attention on important issues and geographical areas where environmental effects of the plan or programme may be likely.

Environmental Vectors

Environmental vectors are environmental components, such as air, water or soil, through which contaminants or pollutants, which have the potential to cause harm, can be transported so that they come into contact with human beings.

Mitigate

To make or become less severe or harsh.

Mitigation Measures

Mitigation measures are measures envisaged to prevent, reduce and, as fully as possible, offset any significant adverse impacts on the environment of implementing a human action, be it a plan, programme or project. Mitigation involves ameliorating significant negative effects. Where there are significant negative effects, consideration should be given in the first instance to preventing such effects or, where this is not possible, to lessening or offsetting those effects. Mitigation measures can be roughly divided into those that: avoid effects; reduce the magnitude or extent, probability and/or severity of effects; repair effects after they have occurred; and compensate for effects, balancing out negative impacts with other positive ones.

Protected Structure

Protected Structure is the term used in the Planning and Development Act 2000 as amended to define a structure included by a local authority in its Record of Protected Structures. Such a structure shall not be altered or demolished in whole or part without obtaining planning permission or confirmation from the local authority that the part of the structure to be altered is not protected.

Recorded Monument

A monument included in the list and marked on the map which comprises the Record of Monuments and Places that is set out county by county under Section 12 of the National Monuments (Amendment) Act, 1994 by the Archaeological Survey of Ireland. The definition includes Zones of Archaeological Potential in towns and all other monuments of archaeological interest which have so far been identified. Any works at or in relation to a recorded monument requires two months' notice to the former Department of the Environment, Heritage and Local Government (now Department of Arts, Heritage and the Gaeltacht) under Section 12 of the National Monuments (Amendment) Act, 1994.

Scoping

Scoping is the process of determining what issues are to be addressed, and setting out a methodology in which to address them in a structured manner appropriate to the plan or programme. Scoping is carried out in consultation with appropriate environmental authorities.

Strategic Environmental Assessment (SEA)

Strategic Environmental Assessment (SEA) is the formal, systematic evaluation of the likely significant environmental effects of implementing a plan or programme before a decision is made to adopt it.

Strategic Environmental Objective (SEO)

Strategic Environmental Objectives (SEOs) are methodological measures developed from policies which generally govern environmental protection objectives established at international, Community or Member State level and are used as standards against which the provisions of the Programme and the alternatives can be evaluated in order to help identify which provisions would be likely to result in significant environmental effects and where such effects would be likely to occur, if - in the case of adverse effects - unmitigated.

Section 1 SEA Introduction and Background

1.1 Introduction and Terms of Reference

This is the Strategic Environmental Assessment (SEA) Environmental Report for the Wild Atlantic Way Operational Programme 2015-2019. It has been undertaken by CAAS Ltd. on behalf of Fáilte Ireland.

The purpose of this report is to provide a clear understanding of the likely environmental consequences of decisions regarding the adoption and implementation of the Operational Programme. The SEA is carried out in order to comply with the provisions of the European Communities (Environmental Assessment of Certain Plans and Programmes) Regulations 2004 (Statutory Instrument Number (SI No. 435 of 2004) as amended. This report should be read in conjunction with the Programme.

1.2 **SEA Definition**

Environmental assessment is a procedure that ensures that the environmental implications of decisions are taken into account before such decisions are made. Environmental Impact Assessment, or EIA, is generally used for describing the process of environmental assessment for individual projects, while Strategic Environmental Assessment or SEA is the term which has been given to the environmental assessment of plans and programmes, which help determine the nature and location of individual projects taking place. SEA is a systematic process of predicting and evaluating the likely significant environmental effects of implementing a proposed plan or programme, in order to insure that these effects are adequately addressed at the earliest appropriate stages of decision-making in tandem with economic, social and other considerations.

1.3 SEA Directive and its transposition into Irish Law

Directive 2001/42/EC of the European Parliament and of the Council of Ministers, of

27th June 2001, on the Assessment of the Effects of Certain Plans and Programmes on the Environment, referred to hereafter as the SEA Directive, introduced the requirement that SEA be carried out on plans and programmes which are prepared for a number of sectors, including tourism.

The SEA Directive was transposed into Irish Law through the European Communities (Environmental Assessment of Certain Plans and Programmes) Regulations 2004 (Statutory Instrument Number (SI No. 435 of 2004) and the Planning and Development (Strategic Environmental Assessment) Regulations 2004 (SI No. 436 of 2004). Both sets of Regulations became operational on 21st July 2004. The Regulations have been amended by the European Communities (Environmental Assessment of Certain Plans and Programmes) (Amendment) Regulations 2011 (SI No. 200 of 2011) and the Planning and Development (Strategic Environmental Assessment) (Amendment) Regulations 2011 (SI No. 201 of 2011).

1.4 Implications for the Programme and Fáilte Ireland

Although the Operational Programme does not provide a decision-making framework for future development consent of projects listed in Annexes I and II to the EIA Directive (Fáilte Ireland is co-ordinating future WAW works relating to the Discovery Points through the Operational Programme, but not developing any of these works – they will be developed by the relevant local authorities and others), the undertaking of SEA provides an opportunity that would otherwise be lost to examine interregional and inter-county environmental effects.

Furthermore, the Operational Programme would be considered as a 'plan' as per the European Communities (Birds and Natural Habitats) Regulations 2011 (Part 5)¹ and therefore must be subject to Appropriate Assessment (AA). Stage 2 AA is required to be undertaken on the Programme – this necessitates the undertaking of SEA as per the requirements of the SEA Directive.

The findings of the SEA are expressed in this Environmental Report, which accompanies the Programme on public display and may be altered in order to take account of recommendations contained in submissions and in order to take account of any changes which are made to the Programme on foot of submissions. Fáilte Ireland have taken into account the findings of this Report and other related SEA output during their consideration of the Programme and before it is finalised. On finalisation of the Programme, an SEA Statement been prepared has summarises, inter alia, how environmental considerations have been integrated into the Programme.

¹ Plan, subject to the exclusion, except where the contrary intention appears, of any plan that is a land use plan within the meaning of the Planning Acts 2000 to 2011, includes:

⁽a) any plan, programme or scheme, statutory or non-statutory, that establishes public policy in relation to land use and infrastructural development in one or more specified locations or regions, including any development of land or on land, the extraction or exploitation of mineral resources or of renewable energy resources and the carrying out of land use activities, that is to be considered for adoption or authorisation or approval or for the grant of a licence, consent, permission, permit, derogation or other authorisation by a public authority, or

⁽b) a proposal to amend or extend a plan or scheme referred to in subparagraph (a).

Section 2 The Operational Programme

2.1 Introduction

The Wild Atlantic Way (WAW) is a new tourism brand for the west of Ireland. The most tangible expression of the brand comprises the coordination and linking of a number of existina touring routes stretching approximately 2,500km along the Atlantic coast from Donegal to West Cork (see Figure 2.2). Along the route, candidate Discovery Points (viewing points and lay-bys), all of which are existing and in use, in addition to 28 Embarkation Points to the 26 off-shore islands, are identified. Fáilte Ireland is co-ordinating future WAW works relating to the Discovery Points through the Operational Programme, but not developing any of these works - they will be developed by the relevant local authorities (Part 8 requirements as set out in the Planning and Development Act as amended still apply) and others. The route and the candidate Discovery Points may change if the environmental monitoring strategy produces results that show that visitor activity and/or visitor intensification is predicted or observed to result in a negative impact on the environment in particular locations. For this reason, a mid-term review of the route and the candidate Discovery Points has been built into the Operational Programme.

The Operational Programme for the Wild Atlantic Way sets out a strategy and a framework and programme – including goals and objectives – for sustainable implementation over the period 2015-2019.

The Operational Programme is the first in a series of strategies which will set out a vision for the continued evolution of the Wild Atlantic Way over the decades to come.

The Operational Programme, together with future Programmes, will constitute an iterative process which will continually adapt to meet the needs of visitors, the local community and culture, the environment and the tourism industry and trade, while striving all the time to strike a balance between them.

Fáilte Ireland's evidence is that well managed tourism can lead to better protection of sensitive environments. The proposed

environmental management of the Wild Atlantic Way will help it to:

- Become an international brand of quality;
- Deliver real benefits for local communities and businesses in the west of Ireland;
- Provide visitors with unforgettable experiences; and
- Provide a focus for the protection of the environment.

2.2 Background and Context

2.2.1 Introduction

Tourism is a critical component of the economic health of the West of Ireland with the accommodation and hospitality sectors a key driver of employment. Indirectly, tourism supports key service sectors including retail, transport and food producers. It is also a sector that delivers substantial social and community benefits. International tourism to the West of Ireland declined significantly in both visitor numbers and share of holiday visits to Ireland in the period 2007 -2010. This was further compounded by the challenging economic climate in Ireland since 2008.

In order to arrest and reverse this decline, overseas growth in tourism is required. In an attempt to achieve this, Fáilte Ireland has developed the Wild Atlantic Way as a tourism initiative of scale and singularity which will play a pivotal role in the delivery of Fáilte Ireland's overall strategic objectives of generating incremental international tourist revenues and job creation.

2.2.2 Background to Tourism Growth and Development in Ireland

Tourism and its promotion are existing and long-established activities in Ireland.

It is important to understand that all WAW routes are existing and long-established touring routes, on existing and long established public roads that have been

subject both to recent and long-established promotion activities. Thus the routes, their promotion and the intensity of their use are not new.

Many are unaware of the long-established pattern of tourism promotion in Ireland - and in the west of Ireland, in particular. The first promotion of Irish tourism is generally credited to Thomas 4th Viscount Kenmare who began to promote Killarney and its environs in the 1750s. Touring guides to Ireland date to the late 18th century2 and large-scale touring in Ireland dates back to the latter part of the 19th century. At that time railways and associated large hotels³ offered access to areas, such as the West of Ireland, that had hitherto been remote and inaccessible. Indeed one major part of the WAW (between Killarney and Glengarriff) has been in existence since the 1860's - when it was known as The Prince of Wales Route (see Figure 2.1).

Many of the routes and viewing points that are proposed as part of the Wild Atlantic Way were also included in a range of itineraries contained in the 1914 edition of the Michelin *Guide to the British Isles,* and have featured in numerous annual travel guides since then.

By the beginning of the 20th century, tourism was being actively branded and promoted on a national scale, initially by the Irish Tourism Association and subsequently by Bord Fáilte since 1955 — who have continually and consistently promoted Ireland as a tourist destination — both as a country and as specific local/iconic destinations.

² A Tour in Ireland 1776-1779 Arthur Young.

³ Killarney Great Southern Hotel (1854) was one of the first, followed by others at Parknasilla, Waterville and Caragh Lake. In the West, the Midland, Great Western Railway built hotels at Galway (Eyre Square), Recess and Mulranny.



Figure 2.1 Tourists motoring past Long Tunnel Cottage, Glengariff, Co. Cork, circa 1906/07. NLI ref. LCAB 08742

2.2.3 Intensity of Tourism

Visitors consist of both domestic and international travellers and their numbers can vary significantly from year-to-year in response to factors such as the economy and consumer confidence. Additional factors such as weather can have a further influence on domestic visitors.

Tourist numbers in Ireland peaked at 7.7 million in 2007 but by 2013 had declined 14% to 6.6 million. This is also reflected in the numbers visiting counties hosting the WAW⁴ which peaked at 3.3 million in 2007 and experienced a 13% decline to 2.9 million by 2013.

Preliminary data indicate a 7% increase in tourist numbers to 7.2 million in 2014, still 7% below peak levels of 2007.

It should also be noted that WAW counties received 42% of overseas visitors in 2007, and 43% in 2013, implying that the growth in visitor numbers to the WAW counties to date is following the national trend.

Notwithstanding these trends there is also evidence of individual sites experiencing counter-cyclical trends – such as the Cliffs of Moher Visitor Experience in County Clare (opened in 2007) which has been growing significantly since 2010^5 . This is an example of 'internal displacement' of visitors that can lead to local growth contrary to regional or national trends.

Name of	Visitor Numb	oers per Annu	m					
Attraction	2007	2008	2009	2010	2011	2012	2013	2014
Cliffs of								
Moher	808,310	763,758	720,574	809,474	873,988	960,134	940,455	1,000,000+
Visitor	000,310	703,736	720,374	009,474	673,966	900,134	940,433	1,000,000+
Centre								

Table 2.1 Visitor Numbers at the Cliffs of Moher Visitor centre 2007 - 20146

CAAS for Fáilte Ireland 6

-

⁴ Donegal, Leitrim, Sligo, Mayo, Galway, Clare, Limerick, Kerry, Cork

⁵ The Cliffs of Moher Visitor Experience exceeded the one millionth visitor mark in October 2014

⁶ Table 2.1 is not intended to be a full and comprehensive review of EU Directives, the transposing regulations or the regulatory framework for environmental protection and management. The information is not exhaustive and it is recommended to consult the Directive, Regulation, Plan or Programme to become familiar with the full details of each.

2.2.4 Effects of Branding and Promotion

As stated above, visitor numbers respond to a variety of macro and micro drivers – these may be further influenced by branding and promotion activities.

The good weather in 2014 and the effects of previous promotion initiatives (*The Gathering*) may also have influenced some of the growth from overseas markets as word of mouth and recommendation from family and friends inform the choice of about one third (36%) of our holidaymakers. The good weather in Ireland in 2014 and evidence of improvement in the national economy may also have encouraged the domestic market to holiday at home.

The international promotion of the WAW – beginning in 2014, was intended to have an effect on bookings during late 2014 – with resultant visitors beginning to arrive in Spring 2015 - at the earliest.

Evidence from localised trends within these patterns – such as at the Cliffs of Moher – suggest that some growth has been occurring since well before the WAW branding exercise began.

The West of Ireland has been marketed overseas for over 150 years. Sites such as the Cliffs of Moher (see visitor numbers above), are elements of the iconic imagery of Ireland in the minds of overseas markets and as such have been used in the promotion of Ireland as a tourist destination long before the development of the WAW concept.

New promotional activity - centred about building the "brand" of the WAW is part of a long term strategy that will take time to take hold before effects that can be readily differentiated from the long established endeavour of promoting the west of Ireland as a tourism destination.

2.2.5 Conclusion on Tourism and Promotion

Tourism numbers in Ireland as a whole, and also in the counties hosting the WAW, are growing but this growth appears to represent a recovery to a peak experienced more than 6 years ago. Thus growth, to date, appears to

be part of an existing national and international trend that has been occurring for a number of years rather than as a result of a promotion exercise intended for visitors arriving in 2015.

2.3 Programme Area and Route

The Wild Atlantic Way encompasses the coastline and hinterland of the nine coastal counties of the West of Ireland – Donegal, Leitrim, Sligo, Mayo, Galway, Clare, Limerick, Kerry and Cork. The route itself stretches for almost 2,500km from the village of Muff on the Inishowen Peninsula in County Donegal to Kinsale in West Cork.

The route (see Figure 2.2) has been selected through the consideration of different options (see Section 6 and Section 7) and extends from the northern end through the village of Muff in County Donegal and from the southern end through the town of Kinsale in County Cork.

The immediate catchment of the Wild Atlantic Way is the area surrounding the spine of the route itself, the landmass to the west of the route as far as the coast and the immediate landmass to the east of the route.

While the immediate catchment of the WAW is the coastal zone, the Programme Area for the purpose of the Operational Programme is the totality of the nine coastal counties. This aids with monitoring and measuring given that most data, including tourism and environmental data sets, are most readily available at the level of the county.

In addition, a number of urban centres have been identified as gateways to the Wild Atlantic Way, namely; Cork, Killarney, Limerick, Ennis, Galway, Westport, Sligo, Donegal and Letterkenny, which, even though some are not located directly on the route, have an important role to play as key accommodation hubs which service the wider area in addition to having an appeal in their own right.

2.4 Route Development

In mid-2012, Fáilte Ireland initiated a collaborative and consultative process to

identify the route of the Wild Atlantic Way. In May 2013, the Route Identification Report was published, which documents the process followed in identifying the route. Four Regional Steering Groups were established which comprised representatives from Fáilte Ireland, the Local Authorities, the Leader Companies, Údarás na Gaeltachta and the Western Development Commission. Four meetings of each group were held to advise on the route options, following which an extensive public consultation process was undertaken.

The route was identified by primarily 'stitching' together a number of pre-existing touring routes, where appropriate, and providing linkages between them to form a contiguous touring route from Donegal to West Cork. While it was considered that all of this route had the capacity to accommodate two-way car and camper van traffic, it was not considered wide enough to accommodate larger coaches. In particular, 31% of the route was identified as not being able to accommodate coach traffic. For this reason, a separate coach route was identified, which diverts from the main 'independent travellers route', taking coaches onto roads that have the capacity to accommodate them. This approach to the use of existing roads allowed for the avoidance of adverse effects that could have occurred were new roads to be developed or existing roads widened. The route identification process also identified 161 candidate Discovery Points (viewing points and lay-bys), all of which are existing and in use, in addition to 28 Embarkation Points to the 26 off-shore islands.

A key objective of the Operational Programme is to identify a series of loops off the main route to further encourage visitors to explore the wider region and to increase the dwell time of international visitors. The reason why this wasn't done immediately was because it was considered that it would result in a dilution of the brand during the formative years if a large portion of the route was inland as opposed to predominately coastal and, thereby, not directly 'on-brand'.

2.5 Wild Atlantic Way Vision and Goals

The vision for the Wild Atlantic Way brand is as follows:

To create a world class, sustainable and un-missable destination brand that engages and energises the visitor so that they become powerful advocates and leaves them wanting to return for more.

The goals for the Wild Atlantic Way brand are as follows:

- To ensure that the Wild Atlantic Way brand is compelling to our target market segments and that the Wild Atlantic Way itself becomes a worldclass visitor experience.
- 2. To ensure that the Wild Atlantic Way delivers balanced and sustainable revenue and jobs growth with greater geographic and seasonal spread.
- 3. To ensure that the Wild Atlantic Way delivers benefits to local communities in the west of Ireland and contributes to a better place to live for everyone.
- 4. To ensure that the implementation of the Wild Atlantic Way Operational Programme protects, enhances and raises awareness of the environment of the west of Ireland as the fundamental asset that is the basis of the Wild Atlantic Way.



Figure 2.2 Wild Atlantic Way Route

2.6 Relationship with other relevant Plans and Programmes

The Programme sits within a hierarchy of strategic actions such as plans and programmes, including those detailed on Table 2.2 below⁷ (see also Section 4, Section 5 and Section 9). The Programme must comply with relevant higher level strategic actions and may, in turn, guide lower level strategic actions.

The Programme is subject to a number of high level environmental protection policies and objectives with which it must comply, including those which have been identified as Strategic Environmental Objectives in Section 5. of Environmental Examples Protection Objectives include the aim of the EU Habitats Directive - which is to contribute towards ensuring biodiversity through the conservation of natural habitats and of wild fauna and flora in the European territory of Member States and the purpose of the Water Framework Directive - which is to establish a framework for the protection of inland surface waters, transitional waters, coastal waters and groundwater which, among other things, prevents deterioration in the status of all water bodies and protects, enhances and restores all waters with the aim of achieving good status by 2015.

⁷ Table 2.1 is not intended to be a full and comprehensive review of EU Directives, the transposing regulations or the regulatory framework for environmental protection and management. The information is not exhaustive and it is recommended to consult the Directive, Regulation, Plan or Programme to become familiar with the full details of each.

Table 2.2 Relationship with Legislation and Other Plans and Programmes⁸

European				
Directive/ Plan/ Programme	Highest Level Aim/ Purpose/ Objective	Lower level objectives, actions etc.	Relevant legislation in Ireland	Relevance to the Operational Programme
Habitats Directive (92/43/EEC)	 Promote the preservation, protection and improvement of the quality of the environment, including the conservation of natural habitats and of wild fauna and flora Contribute towards ensuring biodiversity through the conservation of natural habitats and of wild fauna and flora Maintain or restore to favourable conservation status, natural habitats and species of wild fauna and flora of Community interest Promote the maintenance of biodiversity, taking account of economic, social, cultural and regional requirements. 	 Propose and protect sites of importance to habitats, plant and animal species Establish a network of Natura 2000 sites hosting the natural habitat types listed in Annex I and habitats of the species listed in Annex II, to enable the natural habitat types and the species' habitats concerned to be maintained or, where appropriate, restored at a favourable conservation status in their natural range Carry out comprehensive assessment of habitat types and species present Establish a system of strict protection for the animal species and plant species listed in Annex IV 	European Communities (Birds and Natural Habitats) Regulations 2011 (S.I. No. 477/2011) The Wildlife Act 1976 and the Wildlife (Amendment) Act 2000	Implementation of the Programme is obliged to comply with, as relevant and appropriate, the requirements of the Directive and transposing regulations
Birds Directive (2009/147/EC)	Conserve all species of naturally occurring birds in the wild state including their eggs, nests and habitats Protect, manage and control these species and comply with regulations relating to their exploitation The species included in Annex I shall be the subject of special conservation measures concerning their habitat in order to ensure their survival and reproduction in their area of distribution	 Preserve, maintain or re-establish a sufficient diversity and area of habitats for all the species of birds referred to in Annex 1. Preserve, maintain and establish biotopes and habitats to include the creation of protected areas (Special Protection Areas); ensure the upkeep and management in accordance with the ecological needs of habitats inside and outside the protected zones, re-establish destroyed biotopes and creation of biotopes Measures for regularly occurring migratory species not listed in Annex I is required as regards their breeding, moulting and wintering areas and staging posts along their migration routes. The protection of wetlands and particularly wetlands of international importance. 	European Communities (Birds and Natural Habitats) Regulations 2011 (S.I. No. 477/2011)	Implementation of the Programme is obliged to comply with, as relevant and appropriate, the requirements of the Directive and transposing regulations
European Union Biodiversity Strategy to 2020	 Aims to halt or reverse biodiversity loss and speed up the EU's transition towards a resource efficient and green economy Halting the loss of biodiversity and the degradation of ecosystem services in the EU by 2020, and restoring them in so far as feasible 	Outlines six targets and twenty actions to aid European in halting the loss to biodiversity and eco-system services The six targets cover: Full implementation of EU nature legislation to protect biodiversity Maintaining, enhancing and protecting for ecosystems, and green infrastructure Ensuring sustainable agriculture, and forestry Sustainable management of fish stocks	Actions for 2011-2016 Ireland's National Plan, 2011	Implementation of the Programme to cumulatively contribute towards – in combination with other users and bodies – the achievement of the objectives of the regulatory framework for environmental protection and management

⁸ Table 2.1 is not intended to be a full and comprehensive review of EU Directives, the transposing regulations or the regulatory framework for environmental protection and management. The information is not exhaustive and it is recommended to consult the Directive, Regulation, Plan or Programme to become familiar with the full details of each.

The Clean Air for Europe Directive (2008/50/EC)	The CAFE Directive merges existing legislation into a single directive (except for the fourth daughter directive) Sets new air quality objectives for PM2.5 (fine particles) including the limit value and exposure related objectives Accounts for the possibility to discount natural sources of pollution when assessing compliance against limit values Allows the possibility for time extensions of three years (PM10) or up to five years (NO2, benzene) for complying with limit values, based on conditions and the assessment by the European Commission.	 Reducing invasive alien species Addressing the global need to contribute towards averting global biodiversity loss Sets objectives for ambient air quality designed to avoid, prevent or reduce harmful effects on human health and the environment as a whole Aims to assess the ambient air quality in Member States on the basis of common methods and criteria; Obtains information on ambient air quality in order to help combat air pollution and nuisance and to monitor long-term trends and improvements resulting from national and Community measures; Ensures that such information on ambient air quality is made available to the public; Aims to maintain air quality where it is good and 	Air Quality Standards Regulations 2011 (S.I. No. 180 of 2011) Arsenic, Cadmium, Mercury, Nickel and Polycyclic Aromatic Hydrocarbons in Ambient Air Regulations 2009 (S.I. No. 58 of 2009)	Implementation of the Programme is obliged to comply with, as relevant and appropriate, the requirements of the Directive and transposing regulations
Fourth Daughter Directive (2004/107/EC)	The Fourth Daughter Directive lists pollutants, target values and monitoring requirements for the following: arsenic, cadmium, mercury, nickel and polycyclic aromatic hydrocarbons in ambient air	 improving it in other cases; Aims to promote increased cooperation between the Member States in reducing air pollution. 		
UN Kyoto Protocol and the Second European Climate Change Programme (ECCP II)	The UN Kyoto Protocol set of policy measures to reduce greenhouse gas emissions The Second European Climate Change Programme (ECCP II) aims to identify and develop all the necessary elements of an EU strategy to implement the Kyoto Protocol	The Kyoto Protocol is implemented through the European Climate Change Programme (ECCP II) EU member states implement measures to improve on or compliment the specified measures and policies arising from the ECCP	National Policy Position and final Heads of the Climate Action and Low- Carbon Development Bill	Implementation of the Programme to cumulatively contribute towards — in combination with other users and bodies — the achievement of the objectives of the regulatory framework for environmental protection and management
EU 2020 climate and energy package	Binding legislation which aims to ensure the European Union meets its climate and energy targets for 2020 Aims to achieve a 20% reduction in EU greenhouse gas emissions from 1990 levels Aims to raise the share of EU energy consumption produced from renewable resources to 20% Achieve a 20% improvement in the EU's energy efficiency	Four pieces of complimentary legislation: Reform of the EU Emissions Trading System (EU ETS) to include a cap on emission allowances in addition to existing system of national caps Member States have agreed national targets for non-EU ETS emissions from countries outside the EU Meet the national renewable energy targets of 16% for Ireland by 2020 Preparing a legal framework for technologies in carbon capture and storage	The Framework for Climate Change Bill European Communities (Renewable Energy) Regulations 2011 (S.I. No. 147/2011)	Implementation of the Programme to cumulatively contribute towards — in combination with other users and bodies — the achievement of the objectives of the regulatory framework for environmental protection and management
Flood Directive (2007/60/EC)	Establishes a framework for the assessment and management of flood risks Reduce adverse consequences for human health, the environment, cultural heritage and economic activity associated with floods in the Community	 Assess all water courses and coast lines at risk from flooding through Flood Risk Assessment Prepare flood hazard maps and flood risk maps outlining the extent or potential of flooding and assets and humans at risk in these areas at River Basin District level (Article 3(2) (b)) and areas covered by Article 5(1) and Article 13(1) (b) in accordance with paragraphs 2 	European Communities (Assessment and Management of Flood Risks) Regulations (S.I. 122/2010)	Implementation of the Programme is obliged to comply with, as relevant and appropriate, the requirements of the Directive and transposing regulations

Water Framework Directive (2000/60/EC)	 Establish a framework for the protection of water bodies to include inland surface waters, transitional waters, coastal waters and groundwater and their dependent wildlife and habitats Preserve and prevent the deterioration of water status and where necessary improve and maintain "good status" of water bodies Promote sustainable water usage The Water Framework Directive repealed the following Directives: The Drinking Water Abstraction Directive Sampling Drinking Water Directive Exchange of Information on Quality of Surface Freshwater Directive Shellfish Directive Freshwater Fish Directive Groundwater (Dangerous Substances) Directive 	 and 3 Implement flood risk management plans and take adequate and coordinated measures to reduce flood risk for the areas covered by the Articles listed above Inform the public and allow the public to participate in planning process Protect, enhance and restore all water bodies and meet the environmental objectives outlined in Article 4 of the Directive Achieve "good status" for all waters by December 2015 Manage water bodies based on identifying and establishing river basins districts Involve the public and streamline legislation Prepare and implement a River Basin Management Plan for each river basin districts identified and a Register of Protected Areas Establish a programme of monitoring for surface water status, ground water status and protected areas Recover costs for water services 	(Environmental Impact Assessment) (Flood Risk) Regulations 2012 (S.I. No. 470/2012) European Communities (Water Policy) Regulations 2003 (S.I. No. 722 of 2003) (as amended)	Implementation of the Programme is obliged to comply with, as relevant and appropriate, the requirements of the Directive and transposing regulations
Groundwater Directive (2006/118/EC)	 Protect, control and conserve groundwater Prevent the deterioration of the status of all bodies of groundwater Implements measures to prevent and control groundwater pollution, including criteria for assessing good groundwater chemical status and criteria for the identification of significant and sustained upward trends and for the definition of starting points for trend reversals. 	 Meet minimum groundwater standards listed in Annex 1 of Directive Meet threshold values adopted by national legislation for the pollutants, groups of pollutants and indicators of pollution which have been identified as contributing to the characterisation of bodies or groups of bodies of groundwater as being at risk, also taking into account Part B of Annex II 	European Communities Environmental Objectives (Groundwater) Regulations 2010 (S.I. No. 9/2010) (as amended)	Implementation of the Programme is obliged to comply with, as relevant and appropriate, the requirements of the Directive and transposing regulations
Bathing Water Directive (2006/7/EC)	Preserve, protect and improve the quality of the environment and to protect human health by complementing the Water Framework Directive 2000/60/EC	 Identify all bathing waters and define the length of the bathing season Monitor bathing water quality as per Annex 1, Column A at the frequency outlined in Annex IV of the Directive Determine the quality status of the bathing water Achieve at least 'sufficient' standard by 2015 with the aim increase the standard to 'excellent' or 'good' Prepare, review and update a bathing water profile of each in accordance with Annex III Manage bathing water areas in exceptional circumstances to prevent an adverse impact on bathing 	Bathing Water Quality (Amendment) Regulations 2008 (S.I. No. 79 of 2008) (as amended)	Implementation of the Programme is obliged to comply with, as relevant and appropriate, the requirements of the Directive and transposing regulations

				water quality and on bathers' health		
			•	Provide public information on bathing water quality		
Drinking Water Directive (98/83/EC)	•	Improve and maintain the quality of water intended for human consumption Protect human health from the adverse effects of any contamination of water intended for human consumption by ensuring that it is wholesome and clean		Set values applicable to water intended for human consumption for the parameters set out in Annex I Set values for additional parameters not included in Annex I, where the protection of human health within national territory or part of it so requires. The values set should, as a minimum, satisfy the requirements of Article 4(1) (a) Implement all measures necessary to ensure that regular monitoring of the quality of water intended for human consumption is carried out, in order to check that the water available to consumers meets the requirements of this Directive and in particular the parametric values set in accordance with Article 5 Ensure that any failure to meet the parametric values set in accordance with Article 5 is immediately investigated in order to identify the cause Ensure that the necessary remedial action is taken as soon as possible to restore its quality and shall give priority to their enforcement action Undertake remedial action to restore the quality of the water where necessary to protect human health Notify consumers when remedial action is being undertaken except where the competent authorities consider the non-compliance with the parametric value to be trivial	European Union (Drinking Water) Regulations 2014 (S.I. No. 106 of 2007) (as amended) European Communities (Water Policy) Regulations 2003 (S.I. No. 722 of 2003)	Implementation of the Programme is obliged to comply with, as relevant and appropriate, the requirements of the Directive and transposing regulations
Urban Waste Water Treatment Directive (91/271/EEC)	•	This Directive concerns the collection, treatment and discharge of urban waste water and the treatment and discharge of waste water from certain industrial sectors. The objective of the Directive is to protect the environment from the adverse effects of waste water discharges.	•	Urban waste water entering collecting systems shall before discharge, be subject to secondary treatment Annex II requires the designation of areas sensitive to eutrophication which receive water discharges Establishes minimum requirements for urban waste water collection and treatment systems in specified agglomerations to include special requirements for sensitive areas and certain industrial sectors	European Communities (Urban Waste Water Treatment) Regulations 2001 (S.I. No. 254/2001)	Implementation of the Programme is obliged to comply with, as relevant and appropriate, the requirements of the Directive and transposing regulations
Environmental Liability Directive (2004/35/EC)	•	Establish a framework of environmental liability based on the 'polluter-pays' principle, to prevent and remedy environmental damage	•	Relates to environmental damage caused by any of the occupational activities listed in Annex III, and to any imminent threat of such damage occurring by reason of any of those activities; damage to protected species and natural habitats caused by any occupational activities other than those listed in Annex III, and to any imminent threat of such damage occurring by reason of any of those activities, whenever the operator has been at fault or negligent Where environmental damage has not yet occurred but there is an imminent threat of such damage occurring, the operator shall, without delay, take the necessary preventive measures Where environmental damage has occurred the	European Communities (Environmental Liability) Regulations, 2008	Implementation of the Programme is obliged to comply with, as relevant and appropriate, the requirements of the Directive and transposing regulations

SEA Directive	• Contribute to the integration of	authority of all relevant aspects of the situation and take all practicable steps to immediately control, contain, remove or otherwise manage the relevant contaminants and/or any other damage factors in order to limit or to prevent further environmental damage and adverse effects on human health or further impairment of services and the necessary remedial measures, in accordance with Article 7. The operator shall bear the costs for the preventive and remedial actions taken pursuant to this Directive The competent authority shall be entitled to initiate cost recovery proceedings against the operator The operator may be required to provide financial security guarantees to ensure their responsibilities under the directive are met	European Communities	Implementation of the
(2001/42/EC)	environmental considerations into the preparation and adoption of plans and programmes with a view to promoting sustainable development Provide for a high level of protection of the environment by carrying out an environmental assessment of plans and programmes which are likely to have significant effects on the environment	programmes referred to in Articles 2 to 4 of the Directive Prepare an environmental report which identifies, describes and evaluates the likely significant effects on the environment of implementing the plan or programme and reasonable alternatives that consider the objectives and the geographical scope of the plan or programme Consult with relevant authorities, stakeholders and public allowing sufficient time to make a submission Consult other Member States where the implementation of a plan or programme is likely to have transboundary environmental effects Inform relevant authorities and stakeholders on the decision to implement the plan or programme Issue a statement to include requirements detailed in Article 9 of the Directive Monitor and mitigate significant environmental effects identified by the assessment	(Environmental Assessment of Certain Plans and Programmes) Regulations 2004 (S.I. No. 435/ 2004) (as amended) Planning and Development (Strategic Environmental Assessment) Regulations 2004 (S.I. No. 436/2004) (as amended)	Programme is obliged to comply with, as relevant and appropriate, the requirements of the Directive and transposing regulations

		,		
EIA Directive (2011/92/EU as amended by 2014/52/EU)	 Requires the assessment of the environmental effects of public and private projects which are likely to have significant effects on the environment Aims to assess and implement avoidance or mitigation measures to eliminate environmental effects, before consent is given of projects likely to have significant effects on the environment by virtue, inter alia, of their nature, size or location are made subject to a requirement for development consent and an assessment with regard to their effects. Those projects are defined in Article 4 	 All projects listed in Annex I are considered as having significant effects on the environment and require an EIA For projects listed in Annex II, a "screening procedure" is required to determine the effects of projects on the basis of thresholds/criteria or a case by case examination. This should take into account Annex III. The environmental impact assessment shall identify, describe and assess in an appropriate manner, in the light of each individual case and in accordance with Articles 4 to 12, the direct and indirect effects of a project on the following factors: human beings, fauna and flora, soil, water, air, climate and the landscape, material assets and the cultural heritage, the interaction between each factor Consult with relevant authorities, stakeholders and public allowing sufficient time to make a submission before a decision is made The information to be provided by the developer in accordance with paragraph 1 shall include at least: a description of the project comprising information on the site, design and size of the project; a description of the measures envisaged in order to avoid, reduce and, if possible, remedy significant adverse effects; the data required to identify and assess the main effects which the project is likely to have on the environment; an outline of the main alternatives studied by the developer and an indication of the main reasons for his choice, taking into account the environmental effects; a non-technical summary of the information 	European Communities (Environmental Impact Assessment) Regulations 1989 (S.I. No. 349/1989) (as amended) European Union (Environmental Impact Assessment) (Flood Risk) Regulations 2012 (S.I. No. 470/2012)	Implementation of the Programme is obliged to comply with, as relevant and appropriate, the requirements of the Directive and transposing regulations
Marine Strategy Framework Directive (2008/56/EC)	The aim of the European Union's ambitious Marine Strategy Framework Directive is to protect more effectively the marine environment across Europe.	referred to each of the above. The initial assessment of the current environmental status of national marine waters and the environmental impact and socio-economic analysis of human activities in these waters (by 15 July 2012) The determination of what GES means for national marine waters (by 15 July 2012) The establishment of environmental targets and associated indicators to achieve GES by 2020 (by 15 July 2012) The establishment of a monitoring programme for the ongoing assessment and the regular update of targets (by 15 July 2014) The development of a programme of measures designed to achieve or maintain GES by 2020 (by 2015)	European Communities (Marine Strategy Framework) Regulations 2011 (S.I. No. 249/2011)	Implementation of the Programme is obliged to comply with, as relevant and appropriate, the requirements of the Directive and transposing regulations

		The review and preparation of the second cycle (2018 – 2021)		
National/Regional				1
Plan/Programme	Highest Level Aim/ Purpose/ Objective	Lower level relevant objectives , actions etc.	Relevant legislation	Relevance to the Operational Programme
Infrastructure and Capital Investment 2012-16: Medium Term Exchequer Framework	Reviews infrastructure and capital spending over a medium timeframe to ensure investment is made in the best areas Identifies gaps in existing infrastructure that require addressing to aid economic recovery, social cohesion and environmental sustainability	The approach identifies four main components of the investment strategy as follows: Economic infrastructure – encompassing transport networks, energy provision and telecommunications capacity Investment in the productive sector and human capital – such as direct supports for enterprise development; science, technology and innovation advancement; supports for tourism, agriculture, fisheries and forestry; and capital investment in education infrastructure Environmental infrastructure – including our waste and water systems and investment for environmental sustainability Critical social investment – such as the health service and social housing programmes	not applicable	Implementation of the Programme to cumulatively contribute towards – in combination with other users and bodies – the achievement of the objectives of the regulatory framework for environmental protection and management
Sustainable Development – A Strategy for Ireland (1997)	 Provides an analysis and a strategic framework for sustainable development in Ireland Identifies the approaches required to support sustainable development 	not applicable	not applicable	Implementation of the Programme to cumulatively contribute towards – in combination with other users and bodies – the achievement of the objectives of the regulatory framework for environmental protection and management
Wildlife Act of 1976 Wildlife (Amendment) Act, 2000	The act provides protection and conservation of wild flora and fauna	 Provides protection for certain species, their habitats and important ecosystems Give statutory protection to NHAs Enhances wildlife species and their habitats Includes more species for protection 	not applicable	Implementation of the Programme is obliged to comply with, as relevant and appropriate, the requirements of the Directive and transposing regulations
Actions for Biodiversity 2011-2016 Ireland's National Biodiversity Plan, 2011	Sets out strategic objectives, targets and actions to conserve and restore Ireland's biodiversity and to prevent and reduce the loss of biodiversity in Ireland and globally	 To mainstream biodiversity in the decision making process across all sectors To substantially strengthen the knowledge base for conservation, management and sustainable use of biodiversity To increase awareness and appreciation of biodiversity and ecosystems services To conserve and restore biodiversity and ecosystem services in the wider countryside To conserve and restore biodiversity and ecosystem services in the marine environment To expand and improve on the management of protected areas and legally protected species To substantially strengthen the effectiveness of international governance for biodiversity and 	not applicable	Implementation of the Programme to cumulatively contribute towards – in combination with other users and bodies – the achievement of the objectives of the regulatory framework for environmental protection and management

		ecosystem services		
Smarter Travel Initiative 2012-2016	Sustainable transport investment programme to encourage transport initiatives such as cycling, car sharing, the use of public transport etc.	Limerick, Dungarvan and Westport were targeted demonstration areas for smarter transport initiatives and allocated funds to implement same	not applicable	Implementation of the Programme to cumulatively contribute towards – in combination with other users and bodies – the achievement of the objectives of the regulatory framework for environmental protection and management
Smarter Travel – A Sustainable Transport Future – A New Transport Policy for Ireland 2009 – 2020 (2009)	Outlines a policy for how a sustainable travel and transport system can be achieved Sets out five key goals:	Others lower level aims include: reduce distance travelled by private car and encourage smarter travel, including focusing population growth in areas of employment and to encourage people to live in close proximity to places of employment ensuring that alternatives to the car are more widely available, mainly through a radically improved public transport service and through investment in cycling and walking improving the fuel efficiency of motorised transport through improved fleet structure, energy efficient driving and alternative technologies strengthening institutional arrangements to deliver the targets	not applicable	Implementation of the Programme to cumulatively contribute towards – in combination with other users and bodies – the achievement of the objectives of the regulatory framework for environmental protection and management
Ireland's First National Cycle Policy Framework (2009)	Outlines objectives and actions aimed at developing a strong cycle network in Ireland Sets out 19 specific objectives, and details the 109 actions, aimed at ensuring that a cycling culture is developed	Sets a target where 10% of all journeys will be made by bike by 2020 Proposes the planning, infrastructure, communication, education and stakeholder participations measures required to implement the initiative	not applicable	Implementation of the Programme to cumulatively contribute towards – in combination with other users and bodies – the achievement of the objectives of the regulatory framework for environmental protection and management
Scoping Study for a National Cycle Network (NCN)	Investigated the feasibility of developing a National Cycle Network for recreational routes in rural areas, urban areas and connecting larger urban areas The scoping study and subsequent workshops resulted in a recommended National Cycle Network	not applicable	not applicable	Implementation of the Programme to cumulatively contribute towards — in combination with other users and bodies — the achievement of the objectives of the regulatory framework for environmental protection and management
National Climate Change Strategy 2007 – 2012 (2007)	Outlines measures to be undertaken to meet the commitments under the Kyoto Protocol Identifies specific measures to meet the commitment up to 2012 and further measures to meet the 2020 target	not applicable	not applicable	Implementation of the Programme to cumulatively contribute towards – in combination with other users and bodies – the achievement of the objectives of the regulatory framework for environmental

						protection and management
Delivering a Sustainable Energy Future for Ireland — The Energy Policy Framework 2007 — 2020 (2007)		White paper setting out a framework for delivering a sustainable energy future in Ireland Outlines strategic Goals for: Security of Supply Sustainability of Energy Competitiveness of Energy Supply	The	underpinning Strategic Goals are: Ensuring that electricity supply consistently meets demand Ensuring the physical security and reliability of gas supplies to Ireland Enhancing the diversity of fuels used for power generation Delivering electricity and gas to homes and businesses over efficient, reliable and secure networks Creating a stable attractive environment for hydrocarbon exploration and production Being prepared for energy supply disruptions	not applicable	Implementation of the Programme to cumulatively contribute towards — in combination with other users and bodies — the achievement of the objectives of the regulatory framework for environmental protection and management
National Renewable Energy Action Plan	!	A strategic approach for Ireland including measures to meet European targets for 2020 including Ireland's 16% target of gross final consumption to come from renewables by 2020	not	applicable	Renewable Energy Directive 2009/28/EC	Implementation of the Programme to cumulatively contribute towards – in combination with other users and bodies – the achievement of the objectives of the regulatory framework for environmental protection and management
National Energy Efficiency Action Plan for Ireland 2007 – 2020 (2007)		This is the second National Energy Efficiency Action Plan for Ireland	•	The Plan reviews the original 90 actions outlined in the first Plan and updates/renews/removes them as appropriate	not applicable	Implementation of the Programme to cumulatively contribute towards — in combination with other users and bodies — the achievement of the objectives of the regulatory framework for environmental protection and management
The Planning System and Flood Risk Management — Guidelines for Planning Authorities (2009)	•	Sets out comprehensive mechanisms for the incorporation of flood risk identification, assessment and management into the planning process Ensures flood risk is a key consideration in preparing development plans and local area plans and in the assessment of planning applications Implementation of the Guidelines is through actions at national, regional, local authority and site-specific levels	•	Avoid inappropriate development in areas at risk of flooding Avoid new developments increasing flood risk elsewhere, including that which may arise from surface water run-off Ensure effective management of residual risks for development permitted in floodplains Avoid unnecessary restriction of national, regional or local economic and social growth Improve the understanding of flood risk among relevant stakeholders Ensure that the requirements of EU and national law in relation to the natural environment and nature conservation are complied with at all stages of flood risk management.	Planning and Development Act 2000 (as amended) S.I. No. 122/2010 EC (Assessment and Management of Flood Risks) Regulations 2010 S.I. No. 470/2012 European Union (Environmental Impact Assessment) (Flood Risk) Regulations 2012.	Implementation of the Programme is obliged to comply with, as relevant and appropriate, the requirements of the Directive and transposing regulations
European Communities (Water Policy) Regulations of 2003 (SI 722 of 2003)	•	Transposes the Water Framework Directive into legislation Outlines the general duty of public authorities in relation to water Identifies the competent authorities in	•	Implements River basin districts and characterisation of RBDs and River Basin Management Plans Requires the public to be informed and consulted on the Plan and for progress reports to be published on RBDs	Water Framework Directive 2000/60/EC	Implementation of the Programme is obliged to comply with, as relevant and appropriate, the requirements of the Directive and transposing

SEA Environmental Report for the Wild Atlantic Way Operational Programme

European Communities (Water Policy) Regulations of 2003 (SI 350 of 2014)		charge of water policy (amended to Irish Water in 2013) and gives EPA and the CER the authority to regulate and supervise their actions	•	Implements a Register of protected areas, Classification systems and Monitoring programmes for water bodies Allows the competent authority to recover the cost of damage/destruction of status of water body Outlines environmental objectives and programme of measures and environmental quality standards for priority substances Outlines criteria for assessment of groundwater		regulations
European Communities Environmental Objectives (Surface waters) Regulations of 2009 (SI 272 of 2009)	•	Transposes the requirements of the Water Framework Directive into Irish Legislation	•	Outlines environmental objectives to be achieved for surface water bodies Outlines surface water quality standards Establishes threshold values for the classification and protection of surface waters against pollution and deterioration in quality	Water Framework Directive 2000/60/EC	Implementation of the Programme is obliged to comply with, as relevant and appropriate, the requirements of the Directive and transposing regulations
European Communities Environmental Objectives (Groundwater) Regulations of 2010 (SI 9 of 2010)	•	Transposes the requirements of the Groundwater Directive 2006/118/EC into Irish Legislation	•	Outlines environmental objectives to be achieved for groundwater bodies of groundwater against pollution and deterioration in quality Sets groundwater quality standards Outlines threshold values for the classification and protection of groundwater	Water Framework Directive 2000/60/EC Groundwater Directive (2006/118/EC) European Communities Environmental Objectives (Groundwater) Regulations 2010 (S.I. No. 9/2010) (as amended)	Implementation of the Programme is obliged to comply with, as relevant and appropriate, the requirements of the Directive and transposing regulations
Water Pollution Acts 1977 to 1990	•	The Water Pollution Acts allow Local Authorities the authority regulate and supervise actions relating to water in their division	The	e Water Pollution Acts enable local authorities to: prosecute for water pollution offences; attach appropriate pollution control conditions in the licensing of effluent discharges from industry, etc., made to waters; issue notices ("section 12 notices") to farmers, etc., specifying measures to be taken within a prescribed period to prevent water pollution; issue notices requiring a person to cease the pollution of waters and requiring the mitigation or remedying of any effects of the pollution in the manner and within the period specified in such notices; seek court orders, including High Court injunctions, to prevent, terminate, mitigate or remedy pollution/its effects; prepare water quality management plans for any waters in or adjoining their functional areas	Water Services Act 2013	Implementation of the Programme is obliged to comply with, as relevant and appropriate, the requirements of the Directive and transposing regulations

Groundwater Protection Schemes	•	Aims to maintain and improve the quantity and quality of groundwater, by using a risk assessment-based approach to groundwater protection and sustainable development.	•	Provides a system that brings together land surface zoning and groundwater protection responses Provides a framework to guide relevant Authorities in undertaking functions, decision making	Groundwater Directive (2006/118/EC) European Communities Environmental Objectives (Groundwater) Regulations 2010 (S.I. No. 9/2010) (as amended)	Implementation of the Programme is obliged to comply with, as relevant and appropriate, the requirements of the Directive and transposing regulations
Water Quality Management Plans	•	Ensure that the quality of waters covered by the plan is maintained Maintain and improve the quantity and quality of water included in the Plan scope	•	Monitoring of water bodies against quality standards Outlines management programmes for water catchments Purpose is to maintain and improve the quantity and quality of groundwater	Water Pollution Acts 1977 to 1990	Implementation of the Programme to cumulatively contribute towards – in combination with other users and bodies – the achievement of the objectives of the regulatory framework for environmental protection and management
European Communities (Urban Waste Water Treatment) Regulations 2001 (S.I. No. 254/2001)	•	Transposes the Urban Waste Water Treatment Directive into Irish Legislation Aims to protect receiving waters from environmental damage arising from Urban Wastewater	•	Sets out the legislative requirements for urban waste water collection and treatment systems Provides for monitoring programmes of discharges Specifies threshold values and minimum standards for water quality	Urban Waste Water Treatment Directive (91/271/EEC)	Implementation of the Programme is obliged to comply with, as relevant and appropriate, the requirements of the Directive and transposing regulations
Water Services Act 2007 Water Services (Amendment) Act 2012 Water Services Act 2013	•	Provides the water services infrastructure Outlines the responsibilities involved in delivering and managing water services Identifies the authority in charge of provision of water and waste water supply Irish Water was given the responsibility of the provision of water and wastewater services in the amendment act during 2013, therefore these services are no longer the responsibility of the 34 Local Authorities in Ireland	Key	strategic objectives include: Ensuring Irish Water delivers infrastructural projects that meet key public health, environmental and economic objectives in the water services sector. Ensuring the provision of adequate water and sewerage services in the gateways and hubs listed in the National Spatial Strategy, and in other locations where services need to be enhanced. Ensuring good quality drinking water is available to all consumers of public and group water supplies, in compliance with national and EU drinking water standards Ensuring the provision of the remaining infrastructure needed to provide secondary wastewater treatment, for compliance with the requirements of the EU Urban Wastewater Treatment Directive. Promoting water conservation through Irish Water's Capital Investment Plan, the Rural Water Programme and other measures. Monitoring the on-going implementation of septic tanks inspection regime and the National Inspection Plan for Domestic Waste Water Treatment Systems. Ensuring a fair funding model to deliver water services. Overseeing the establishment of an economic regulation function under the CER.	not applicable	Implementation of the Programme is obliged to comply with, as relevant and appropriate, the requirements of the Directive and transposing regulations

SEA Environmental Report for the Wild Atlantic Way Operational Programme

National Spatial Strategy 2002-2020 (2002)	Planning framework for Ireland Aims to achieve a better balance of social, economic and physical development across Ireland, supported by effective planning Framework for the development of the	Proposes that areas of sufficient scale and critical mass will be built up through a network of gateways, hubs and key town Seeks to implement the provisions of the 2007	Local Government (Planning and Development) Act, 1963 (as amended) Requirement of the Planning and Development (Amendment) Act (2010)	Implementation of the Programme to cumulatively contribute towards – in combination with other users and bodies – the achievement of the objectives of the regulatory framework for environmental protection and management Implementation of the
Implementation Programme	Framework for the development of the electricity transmission grid in the short, medium and long terms, to support a long-term sustainable and reliable electricity supply	Government White Paper on Energy - "Delivering a Sustainable Energy Future for Ireland" in terms of development of electricity transmission infrastructure	not applicable	Programme to cumulatively contribute towards – in combination with other users and bodies – the achievement of the objectives of the regulatory framework for environmental protection and management
Water Services Strategic Plan	Irish Water is currently preparing a Water Services Strategic Plan (referred to as the WSSP below) which will set out Irish Water's high level strategies for providing water services to their customers over a 25 year horizon and how they will meet their environmental compliance commitments.	 The objectives of the WSSP are set out under the Water Service (No. 2) Act 2013 as follows: Drinking water quality; The prevention of risks to human health or the environment relating to the provision of water services; The existing and projected demand for water services; Arrangements for the provision of water services by Irish Water; Existing and reasonably foreseeable deficiencies in the provision of water services by Irish Water; Water conservation measures; and Management of the property of Irish Water. 	Water Service (No. 2) Act 2013	Implementation of the Programme to cumulatively contribute towards – in combination with other users and bodies – the achievement of the objectives of the regulatory framework for environmental protection and management
National Landscape Strategy 2015-2025	The National Landscape Strategy aims to implement the European Landscape Convention in Ireland by providing for specific measures to promote the protection, management and planning of the landscape.	The objectives of the Sttrategy are to: Recognise landscapes in law Develop a National Landscape Character Assessment Develop Landscape Policies Increase Landscape Awareness Identity Education, Research and Training Needs Strengthen Public Participation	not applicable	Implementation of the Programme to cumulatively contribute towards — in combination with other users and bodies — the achievement of the objectives of the regulatory framework for environmental protection and management
National Rural Development Programme (draft/in preparation)	The National Rural Development Programme, prepared by the Department of Agriculture, Fisheries and Food, sets out a national programme based on the EU framework for rural development and prioritises improving the competitiveness of agriculture, improving the environment and improving the quality of life in rural areas	 At a more detailed level, the programme also: Supports structural change at farm level including training young farmers and encouraging early retirement, support for restructuring, development and innovation; Aims to improve the environment, biodiversity and the amenity value of the countryside by support for land management through funds such as Natura 2000 payments etc.; and Aims to improve quality of life in rural areas and encouraging diversification of economic activity 	not applicable	Implementation of the Programme to cumulatively contribute towards – in combination with other users and bodies – the achievement of the objectives of the regulatory framework for environmental protection and management

		through the implementation of local development strategies such as non-agricultural activities		
National Profestry Programme 2014-2020	The Programme identifies the following objectives: i. Afforestation and Creation of Woodland ii. NeighbourWood Scheme iii. Forest Roads iv. Reconstitution Scheme v. Woodland Improvement (Thinning and Tending) vi. Native Woodland Conservation vii. Knowledge Transfer and Innovation viii. Producer Groups ix. Innovative Forestry Technology x. Forest Genetic Reproductive Material xi. Forest Management Plans	not applicable	not applicable	Implementation of the Programme to cumulatively contribute towards – in combination with other users and bodies – the achievement of the objectives of the regulatory framework for environmental protection and management
National Peatlands Strategy (draft/in preparation)	This Draft Strategy, prepared by the National Parks and Wildlife Service, will, when finalised, establish principles in relation to Irish peatlands in order to guide Government policy. The Draft Strategy aims to provide a framework for which all of the peatlands within the State can be managed responsibly in order to optimise their social, environmental and economic contribution.	not applicable	not applicable	Implementation of the Programme to cumulatively contribute towards — in combination with other users and bodies — the achievement of the objectives of the regulatory framework for environmental protection and management
Raised Bog SAC Management Plan and Review of Raised Bog Natural Heritage Areas	Aims to meet nature conservation obligations while having regard to national and local economic, social and cultural needs	 Ensure that the implications of management choices for water levels, quantity and quality are fully explored, understood and factored into policy making and land use planning Review the current raised bog NHA network in terms of its contribution to the national conservation objective for raised bog habitats and determine the most suitable sites to replace the losses of active raised bog habitat and high bog areas within the SAC network and to enhance the national network of NHAs 		Implementation of the Programme to cumulatively contribute towards — in combination with other users and bodies — the achievement of the objectives of the regulatory framework for environmental protection and management
Flood Risk Management Plans arising from National Catchment Flood Risk Assessment and Management Programme (draft/in preparation)	The national Catchment Flood Risk Assessment and Management (CFRAM) programme commenced in Ireland in 2011 and is being overseen by the Office of Public Works. The CFRAM Programme is intended to deliver on core components of the National Flood Policy, adopted in 2004, and on the requirements of the EU Floods Directive. The Programme is being implemented through CFRAM Studies which are being undertaken for each of the six river basin districts in Ireland.	CFRAM Studies are being undertaken for all River Basin Districts. The studies are focusing on areas known to have experienced flooding in the past and areas that may be subject to flooding in the future either due to development pressures or climate change. Draft Flood Maps were published in 2015. The final output from the studies will be CFRAM Plans, to be published in December 2016. The Plans will define the current and future flood risk in the River Basin Districts and set out how this risk can be managed.	not applicable	Implementation of the Programme to cumulatively contribute towards – in combination with other users and bodies – the achievement of the objectives of the regulatory framework for environmental protection and management

Our Great Outdoors – The Outdoor Recreation Action Plan for Northern Ireland Draft Tourism Strategy	Seven year Action Plan for development of outdoor recreation Outlines targets for increased participation, sustainable access and improved infrastructure in Northern Ireland Sets our Northern Irelands Tourism Strategy	Provides recommendations and challenges to be addressed to meet the requirements of the Action Plan to deliver: Healthy active lifestyles for local people from all communities Economic growth through visitors coming to use outdoors Protection of landscapes and ecosystems Sets targets for:	Implementation of the Programme to cumulatively contribute towards — in combination with other users and bodies — the achievement of the objectives of the regulatory framework for environmental protection and management Implementation of the
for Northern Ireland to 2020	 until 2020 Vision is to "Create the new Northern Ireland experience and get it on everyone's destination wish list" Details an Action Plan to achieving targets for People, Products and Places, Promotion and Partnership 	 Increasing visitor numbers Increasing tourism earnings Accelerating visitor spend Targeting specific markets and segments Supporting indigenous high quality businesses Being visitor inspired Plan provides for development of at least 22 key sites on Causeway Coastal Route 	Programme to cumulatively contribute towards – in combination with other users and bodies – the achievement of the objectives of the regulatory framework for environmental protection and management
Harvest 2020	 Aims to innovate and expand the Irish food industry in response to increased global demand for quality foods Sets out a vision for the potential growth in agricultural output after the removal of milk quotas in 2015 	(H Z Z	European Communities (Food and Feed Hygiene) Regulations 2009 (S.I. No. 432 of 2009)(as amended) Communities (Hygiene of Foodstuffs) (S.I. No. 369 of 2006)
Agri-vision 2015 Action Plan	Outlines the vision for agricultural industry to improve competitiveness and response to market demand while respecting and enhancing the environment		Implementation of the Programme to cumulatively contribute towards — in combination with other users and bodies — the achievement of the objectives of the regulatory framework for environmental protection and management
Rural Environmental Protection Scheme (REPS) Agri-Environmental Options Scheme(AEOS) Green, Low-Carbon, Agri-environment Scheme (GLAS)	 Agri-environmental funding schemes aimed at rural development for the environmental enhancement and protection GLAS is the new replacement for REPS and AEOS which are both expiring 	 Establish best practice farming m methods and production methods in order to protect landscapes and maximise conservation Protect biodiversity, endangered species of flora and fauna and wildlife habitats Ensure food is produced with the highest regard to the environment Implement nutrient management plans and grassland management plans Protect and maintain water bodies, wetlands and cultural heritage 	Implementation of the Programme to cumulatively contribute towards — in combination with other users and bodies — the achievement of the objectives of the regulatory framework for environmental protection and management

Regional, County and Plan/Programme	Highest Level Aim/ Purpose/ Objective	Lower level relevant objectives , actions etc.	Relevant legislation	Relevance to the
riaii/ ri ografiffile	ingliest Level Allii/ Furpose/ Objective	Lower level relevant objectives, actions etc.	in Ireland	Operational Programme
Regional Planning Guidelines	Provides a long-term strategic planning framework for the development of regions	 Aim to give regional effect to the National Spatial Strategy Guide the Development Plans and lower tier plans of local authorities 	Requirement of the Planning and Sustainable Development Act (2000), as amended	Implementation of the Programme to cumulatively contribute towards — in combination with other users and bodies — the achievement of the objectives of the regulatory framework for environmental protection and management
Regional Development Strategy 2035 (Northern Ireland)	 Spatial strategy for the future development of Northern Ireland Strategic planning framework to facilitate and guide public and private sectors 	 Aims to provide long-term policy direction with a strategic spatial perspective Outlines eight aims for the RDS 	Strategic Planning (Northern Ireland) Order 1999	Implementation of the Programme to cumulatively contribute towards — in combination with other users and bodies — the achievement of the objectives of the regulatory framework for environmental protection and management
Development Plans including those for Donegal, Sligo, Mayo Galway, Clare, Limerick, Kerry and Cork	 Outlines planning objectives for County/Town development over six year lifespan (including greenway and other transport objectives) Strategic framework for planning and sustainable development including those set out in National Spatial Strategy and Regional Planning Guidelines 	 Identifies future infrastructure, development and zoning required Protects and enhances amenities and environment Guides planning authority in assessing proposals 	Requirement of the Planning and Development Act (2000), as amended	Implementation of the Programme to cumulatively contribute towards – in combination with other users and bodies – the achievement of the objectives of the regulatory framework for environmental protection and management
Northern Ireland Areas Plans (Derry Area Plan 2011)	Sets out the policies and proposals to guide development in the specific Local Authority area	 Aims to guide development in the area and the amount of nature of the planned development Aims to promote sustainable development Provide for economic development and protect natural environmental, heritage 	Part III of the Planning (NI) Order 1991	
Local Plans	 Statutory document which provides detailed planning policies to ensure proper planning and sustainable development of area Sets out objectives for future planning and development 	 Identifies issues of relevance to the area and outlines principles for future development of area Is consistent with relevant County/Town Development Plans, National Spatial Strategy and Regional Planning Guidelines 	Local Government (Planning and Development) Act, 1963 (as amended)Requirement of the Planning and Development (Amendment) Act (2010)	Implementation of the Programme to cumulatively contribute towards — in combination with other users and bodies — the achievement of the objectives of the regulatory framework for environmental protection and management
Regional & County Green Infrastructure Plans/Strategies	 Promotes the maintenance and improvement of green infrastructure in an area Aims to protect and enhance biodiversity and habitats 	not applicable	not applicable	Implementation of the Programme to cumulatively contribute towards – in combination with other users and bodies – the achievement of the objectives of the regulatory

River Basin	Establish a framework for the protection of	Aims to protect and enhance all water bodies in the	Requirement of the	framework for environmental protection and management Implementation of the
Management Plans and associated Programmes of	water bodies at River Basin District (RBD) level	RBD and meet the environmental objectives outlined in Article 4 of the Water Framework Directive	Water Framework Directive (2000/60/EC)	Programme to cumulatively contribute towards – in combination with other users
Measures	 Preserve, prevent the deterioration of water status and where necessary improve and maintain "good status" of water bodies in that RBD before 2015 Promote sustainable water usage 	 Identifies and manages water bodies in the RBD Establishes a programme of measures for monitoring and improving water quality in the RBD Involves the public through consultations 	European Communities (Water Policy) Regulations, 2003 (SI No. 722) (as amended)	and bodies – the achievement of the objectives of the regulatory framework for environmental protection and management
			Guidelines for the Establishment of River Basin District Advisory Councils (RBDAC)	
Biodiversity Action Plans	 Aims to protect, conserve, enhance and restore biodiversity and ecosystem services across all spectrums 	 Outlines the status of biodiversity and identifies species of importance Outlines objectives and targets to be met to maintain and improve biodiversity Aims increase awareness 	not applicable	Implementation of the Programme to cumulatively contribute towards – in combination with other users and bodies – the achievement of the objectives of the regulatory framework for environmental protection and management
Heritage Plans	Aims to highlight the importance of heritage at a strategic level	 Manage and promote heritage as well as increase awareness Aim to conserve and protect heritage 	not applicable	Implementation of the Programme to cumulatively contribute towards – in combination with other users and bodies – the achievement of the objectives of the regulatory framework for environmental protection and management
County Landscape Character Assessments	Characterises the geographical dimension of the landscape	 Identifies the quality, value, sensitivity and capacity of the landscape area Guides strategies and guidelines for the future development of the landscape 	Requirement of the Planning and Development) Act, 2000 (as amended) Landscape and Landscape Assessment Guidelines	Implementation of the Programme to cumulatively contribute towards – in combination with other users and bodies – the achievement of the objectives of the regulatory framework for environmental protection and management
Freshwater Pearl Mussel Sub-Basin Management Plans	 Identifies the current status of the species and the reason for loss or decline Identifies measure required to improve or restore current status 	 Identifies pressures on Freshwater Pearl Mussels for each of the designated populations in Ireland Outlines restoration measures required to ensure favourable conservation status 	Requirement of Water Framework Directive (2000/60/EC) and Habitats Directive (92/43/EEC) European Communities (Water Policy) Regulations 2003 (S.I. No. 722 of 2003) European Communities	Implementation of the Programme to cumulatively contribute towards – in combination with other users and bodies – the achievement of the objectives of the regulatory framework for environmental protection and management

Local Catchment Flood	Produced by Local Authorities	not applicable	(Birds and Natural Habitats) Regulations 2011 (S.I. No. 477/2011) The Wildlife Act 1976 and the Wildlife (Amendment) Act 2000 Floods Directive	Implementation of the
Risk Management Plans	Outlines areas local flood risk Sets out measures to manage and prevent flood risk at a local level		2007/60/EC Planning and Development Act 2000 (as amended) S.I. No. 122/2010 EC (Assessment and Management of Flood Risks) Regulations 2010 S.I. No. 470/2012 European Union (Environmental Impact Assessment) (Flood Risk) Regulations 2012	Programme to cumulatively contribute towards – in combination with other users and bodies – the achievement of the objectives of the regulatory framework for environmental protection and management
Strategic Integrated Framework Plan for the Shannon Estuary	Inter-jurisdictional land and marine based framework plan to guide the future development and management of the Shannon Estuary Statutory planning policy to be included in relevant Local Area Plans County/Town Development Plans	 Research and develop an integrated approach to facilitating economic growth and promoting environmental management within and adjacent to the Shannon Estuary 		Implementation of the Programme to cumulatively contribute towards – in combination with other users and bodies – the achievement of the objectives of the regulatory framework for environmental protection and management
Shellfish Pollution Reduction Programmes	Aims to improve water quality and ensure the protection or improvement of designated shellfish waters in order to support shellfish life and growth and contribute to the high quality of shellfish products directly edible by man	 Identifies key and secondary pressures on water quality in designated shellfish areas Outlines specific measures to address identified key and secondary pressures on water quality Addresses the specific pressures acting on water quality in each area 	European Communities (Quality of Shellfish Waters) Regulations 2006 (SI 268/2006)(as amended) Requirement of Shellfish Waters Directive (2006/113/EC) for designated shellfish waters	Implementation of the Programme to cumulatively contribute towards – in combination with other users and bodies – the achievement of the objectives of the regulatory framework for environmental protection and management
Projects	Projects considered by the assessment include the Causeway Coastal Route (included for by the Draft Tourism Strategy for Northern Ireland to 2020, this is a waymarked coastal drive between Belfast and Londonderry including a number of key sites), the Eurovelo 1 European Cycle route (this runs along existing roads from run from Donegal to Wexford and picks up greenways where they exist). The Borders, Midland and Western Regional Assembly and the National Trails Office are leading the Ireland part of an application for Interreg funding with a few other countries) and the works referred to under Section 8.7.2 of this SEA Environmental Report and Section 3.1 of the WAW Operational Programme document.			See Section 8.7.2. Also implementation of the Programme to cumulatively contribute towards — in combination with other users and bodies — the achievement of the objectives of the regulatory framework for environmental protection and management

Section 3 SEA Methodology

3.1 Introduction to the Iterative Approach

Figure 3.1 provides an overview of the integrated Programme preparation, SEA and AA processes. The preparation of the Programme, SEA and AA have taken place concurrently and the findings of the SEA and AA have informed the Programme.

The process is currently at a stage where this SEA Environmental Report has been prepared and is being placed on public display alongside the Programme.

Taking into account the content of the previously prepared SEA Scoping Report, scoping submissions from environmental authorities and continuous scoping of the SEA, environmental impacts have been predicted, evaluated and mitigated. The findings of this assessment is presented in this SEA Environmental Report, an earlier version of which accompanied the Programme on public display as part of the required statutory public consultation (this earlier version was updated to take account of both submissions made on

the the SEA and AA documents and changes to the Programme which were made after public display).

A Stage 2 Appropriate Assessment (AA) Natura Impact Report also accompanies the Programme on public display. The Programme and associated SEA and AA documents were prepared in an iterative manner whereby multiple revisions of each document were prepared, each informing subsequent iterations of the others.

Submissions made on the Programme were responded to in a "Report on Submissions" and the Programme was revised as appropriate. On finalisation of the Programme, an SEA Statement has been prepared which summarises, inter alia, how environmental considerations have been integrated into the Programme. The Programme will be implemented and environmental monitoring will be undertaken.

Implementation will involve development at project level including the undertaking of EIA and AA.

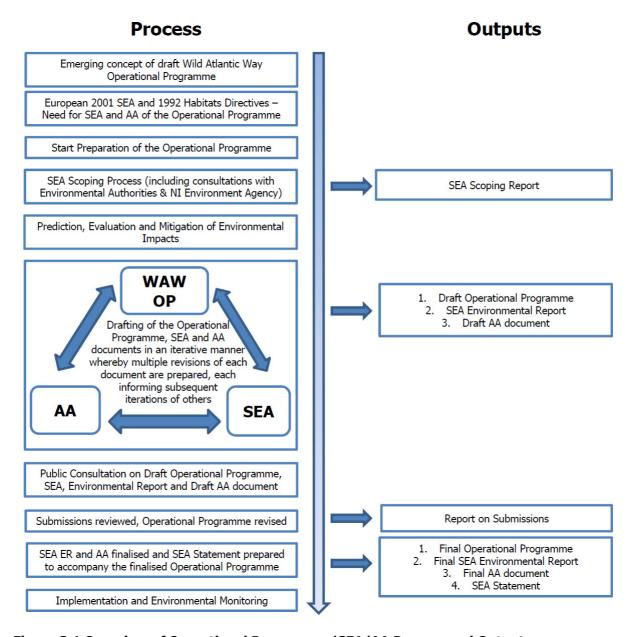


Figure 3.1 Overview of Operational Programme/SEA/AA Process and Outputs

3.2 Appropriate Assessment and Integrated Biodiversity Impact Assessment

3.2.1 Appropriate Assessment

A Stage 2 Appropriate Assessment (AA) has been undertaken alongside the preparation of the Programme.

The requirement for AA is provided under the EU Habitats Directive (Directive 1992/43/EEC).

The AA concluded that the Programme will not affect the integrity of the Natura 2000 network⁹.

The preparation of the Programme, SEA and AA has taken place concurrently and the findings of the AA have informed both the Programme and the SEA. All recommendations made by the AA were integrated into the Programme.

3.2.2 Integrated Biodiversity Impact Assessment

Many elements of Integrated Biodiversity Impact Assessment as detailed in the EPA's (2013) Practitioner's Manual have been aligned with in the undertaking of the SEA for the Programme. These include:

Scoping

- Biodiversity-relevant issues were identified for consideration at scoping stage and these are now detailed in Section 4.3.
- Reference to a zone of influence is provided, including at Section 4.3.

Current State of the Environment

- Biodiversity data sources relevant for this national level assessment have been identified.
- Designated sites and other habitats and species of ecological value are identified.
- AA information has been incorporated into the SEA.

Alternatives

 Impacts upon biodiversity are considered under each of the alternatives and certain potential conflicts can be mitigated.

Impact assessment

 Effects on biodiversity are identified and assessed and the AA gives consideration to the interrelationship between biodiversity and potential effects on European sites.

Mitigation and monitoring

- Taking into account all measures contained within the Programme, all the proposed mitigation measures deriving from the various processes were generally consistent and compatible.
- Indicators and associated targets have been included in SEA for monitoring European sites.

Reporting

- This SEA ER addresses all biodiversity-related considerations relevant for this level of assessment.
- This SEA ER contains all biodiversity-relevant information, data, figures and maps relevant for this level of assessment.
- This SEA ER has been informed by the AA findings.

Communication and consultation

- Submissions from various environmental authorities have been taken on board.
- The preparation of the Programme, SEA and AA has taken place concurrently and the findings of the AA have informed both the Programme and the SEA.

3.3 Decision to Undertake SEA

Arising from Article 9 of the European Communities (Environmental Assessment of Certain Plans and Programmes) Regulations 2004, as amended, there is a requirement to carry out environmental assessment of certain types of plans. This includes plans and programmes for the tourism sector which are not directly connected with or necessary to the management of a European site but, either individually or in combination with other plans, are likely to have a significant effect on any such site.

The WAW initiative has two parts; the first consists of the branding and linking together of a series of existing separate touring routes as a single tourism proposition, and the signing of the consolidated route (comprising Stages 1-3: Proposition and Brand Development; Identification of Route; and Way-finding Strategy). The second part (comprising Stages 4-6: Delivery of Discovery Points; Selling WAW Experiences; and Marketing and Communications) consists of

⁹ Except as provided for in Section 6(4) of the Habitats Directive, viz. There must be:

⁽a) No alternative solution available;

⁽b) Imperative reasons of overriding public interest for the programme to proceed; and

⁽c) Adequate compensatory measures in place.

the implementation of this proposition by planning and implementing, interpretation, development of Discovery Points, marketing, trade engagement and experience development projects to create a consistent and coherent visitor experience. The objectives relating to second part of the initiative are set out in the Operational Programme.

Although Stages 4-6¹⁰ of the WAW initiative, which includes the Operational Programme (Stage 4), do not provide a decision-making framework for future development consent of projects listed in Annexes I and II to the EIA Directive (Fáilte Ireland is co-ordinating future WAW works relating to the Discovery Points through the Operational Programme, but not developing any of these works – they will be developed by the relevant local authorities and others), the undertaking of SEA on Stage 4 provides an opportunity that would otherwise be lost to examine inter-regional and intercounty environmental effects.

Furthermore, the Operational Programme (Stage 4) would be considered as a 'plan' as per the European Communities (Birds and Natural Habitats) Regulations 2011 (Part 5)¹¹ and therefore must be subject to Appropriate Assessment (AA). Stage 2 AA is required to be undertaken on the Programme – this necessitates the undertaking of SEA as per the requirements of the SEA Directive.

Although the Operational Programme (Stage 4) includes will include various strategies (e.g. Brand Strategy, Wild Atlantic Way Route and Discovery Points Strategy, Visitor Management Strategy, Trade Engagement Strategy, Sales and Marketing Strategy, Community

scheme referred to in subparagraph (a).

Strategy Environmental Management and Sustainability Strategy and Building Effective Partnerships Strategy), implementation of the selling of WAW Experiences, Marketing and Communications will take place as part of Stages 5 and 6 which will not be subject to SEA and AA as: these stages do not provide a decision making framework and will not give rise to works or physical effects that could impact on the environment; and none of the outputs are considered a 'plan' as per the Bird and Natural Habitats Regulations.

Engagement Strategy, Culture and Heritage

The preceding Branding Stages (Stages 1 to 3¹²) do not provide a decision making framework and will not give rise to works or physical effects that could impact on the environment because these are existing, long established touring routes and other roads with established patterns of use and renewal. Unlike Stages 4-6, these stages will not give rise to the need for other permits, permissions or assessments, are not considered a 'plan' as per the Bird and Natural Habitats Regulations 2011 and are therefore outside the scope of this assessment.

Figure 3.2 provides a flow chart which describes SEA and AA requirements with respect to the various stages of the WAW Signature Tourism Experience and WAW outputs.

In addition to this a review of the the Wild Atlantic Way will be undertaken every five years and this will take account of the requirements of the SEA and Habitats Directive.

Projects will generally be undertaken by local authorities. Occasionally projects will be undertaken by others e.g. local development groups, community groups etc. When discussing the undertaking etc. of projects, the Operational Programme and associated documents generally refer to local authorities. Such references should be taken as being applicable to others (e.g. local development groups, community groups etc.) where relevant.

¹⁰ Stage 4 Delivery of Discovery Points (the Operational Programme), Stage 5 (Selling WAW Experiences) and Stage 6 (Marketing and Communications)

 $^{^{11}}$ Plan, subject to the exclusion, except where the contrary intention appears, of any plan that is a land use plan within the meaning of the Planning Acts 2000 to 2011, includes:

⁽a) any plan, programme or scheme, statutory or non-statutory, that establishes public policy in relation to land use and infrastructural development in one or more specified locations or regions, including any development of land or on land, the extraction or exploitation of mineral resources or of renewable energy resources and the carrying out of land use activities, that is to be considered for adoption or authorisation or approval or for the grant of a licence, consent, permission, permit, derogation or other authorisation by a public authority, or (b) a proposal to amend or extend a plan or

 $^{^{\}rm 12}$ The following documents were prepared as part of Stages 1-3:

 [&]quot;WAW Brand Proposition" (2012), prepared by Colliers on behalf of Fáilte Ireland; and

 [&]quot;WAW (Initial) Route Identification Report" (2013), prepared by Hogarts on behalf of Fáilte Ireland.

Projects undertaken by others (e.g. local development groups, community groups etc.) will be required to comply with relevant Planning and Development Regulations etc.

Proposals for development must be screened for the need to undertake appropriate assessment as per the European Communities (Birds and Natural Habitats) Regulations 2011 (Part 5, Section 42).

A local authority is unlikely to carry out an appropriate assessment of their own development as the competent authority in such instances is likely to be An Bord Pleanála. A local authority must screen proposed developments for appropriate assessment to determine whether a Section 177AE application to An Bord Pleanála is required.

If proposals are screened out then planning exemptions are not lost. If a Stage 2 AA is required then planning exemptions are lost and planning permission must be sought. If a local authority is applying for the permission and Stage 2 AA is required, then the application must go to An Bord Pleanála.

Developments or works by other groups or individuals may require planning permission or, if not, may require Ministerial consent in European sites. Local authorities are likely to be responsible for deciding whether there are restrictions on exemptions in the case of exempted development by a group or individual.

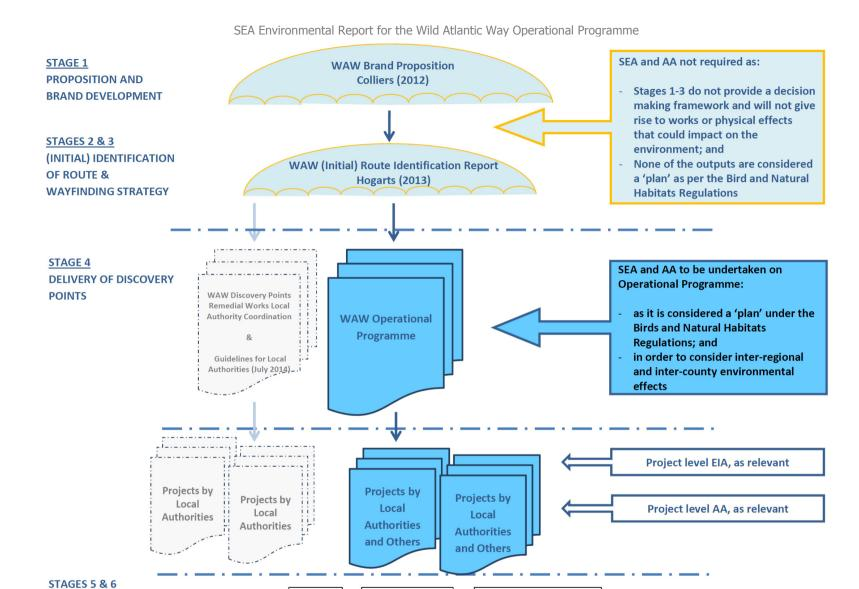


Figure 3.2 SEA and AA Requirements¹³

SELLING WAW EXPERIENCES &
MARKETING AND COMMUNICTATIONS

Communications

Marketing

Sales

¹³ In order to contribute towards the coordination of any ongoing or future local authority remedial work projects at or in the vicinity of WAW Discovery Points, Fáilte Ireland have circulated guidelines to local authorities. These guidelines do not fall within the scope of SEA/AA legislation but will contribute towards environmental management and will help local authorities meet their requirements under the Birds and Natural Habitats Regulations in the carrying out of their operations and works.

3.4 Scoping

3.4.1 Introduction

The scope of environmental issues to be dealt with by the SEA together with the level of detail to which they are addressed was decided upon taking into account the level of detail included in the Programme and submissions from environmental authorities. Scoping allowed the SEA to become focused upon key issues relevant to the environmental components which are specified under the SEA Directive¹⁴.

3.4.2 Scoping Notices and Submissions

As part of the scoping process, environmental authorities¹⁵ (as well as the relevant transboundary authority in Northern Ireland, the Northern Ireland Environment Agency) were notified that a submission or observation in relation to the scope and level of detail of the information to be included in the environmental report could be made to Fáilte Ireland.

Submissions were made by the following environmental authorities:

- 1. Department of Arts, Heritage and the Gaeltacht (DAHG)
- 2. Department of Agriculture, Food and Marine (DAFF)
- 3. Department of Communications, Energy and Natural Resources (DCENR)
- 4. Environmental Protection Agency (EPA)
- 5. Northern Ireland Environment Agency (Department of the Environment Northern Ireland)

The EPA and DAHG made themselves available for numerous meetings from an early stage in the process and an SEA Scoping Workshop was attended by representatives from the DAHG, DCENR and EPA. The written submissions and the recommendations made at the various meetings and the SEA Scoping Workshop helped in the development and refinement of the Operational Programme and the scope of the SEA and AA.

3.5 Environmental Report

In this SEA Environmental Report, an earlier version of which accompanied the Programme on public display as part of the required statutory public consultation (this earlier version was updated to take account of both submissions made on the the SEA and AA documents and changes to the Programme which were made after public display).

The report includes the likely environmental effects of the Programme and relevant alternatives are predicted and their significance evaluated. The Environmental Report provides Fáilte Ireland, stakeholders and the public with a clear understanding of the likely environmental consequences of the Programme.

Mitigation measures to prevent or reduce significant adverse effects posed by the Programme are identified in Section 9 - these have been integrated into the Programme.

The Environmental Report was updated in order to take account of recommendations contained in submissions and in order to take account of changes which were made to the original, Programme that was placed on public display. Changes to the original Draft Programme that was placed on public display were examined for the need to undertake SEA and AA. It was determined, taking into account the provisions which were already integrated into the Draft Programme, that the changes would not be likely to result in significant environmental effects nor would they impact upon the Natura 2000 network of sites.

The Environmental Report is required to contain the information specified in Schedule 2 of the European Communities (Environmental Assessment of Certain Plans and Programmes)

CAAS for Fáilte Ireland 34

-

¹⁴ These components comprise biodiversity, fauna, flora, population, human health, soil, water, air, climatic factors, material assets, cultural heritage including architectural and archaeological heritage, landscape and the interrelationship between the above factors.

¹⁵ The following authorities were notified: Environmental Protection Agency, Department of Communications, Energy and Natural Resources, Department of Agriculture, Fisheries and Food, Department of the Environment, Community and Local Government and the Department of Arts, Heritage and the Gaeltacht.

Regulations 2004 (SI No. 435 of 2004), as amended (see Table 3.1).

3.6 SEA Statement

On finalisation of the Programme, an SEA Statement has been prepared which includes information on:

- How environmental considerations have been integrated into the Programme, highlighting the changes to the Programme which resulted from the SEA process;
- How the SEA Environmental Report and consultations have been taken into account, summarising the key issues raised in consultations and in the Environmental Report indicating what action was taken in response;
- The reasons for choosing the Programme in the light of the other alternatives, identifying the other alternatives considered, commenting on their potential effects and explaining why the Programme as adopted was selected; and
- The measures decided upon to monitor the significant environmental effects of implementing of the Programme.

3.7 Difficulties Encountered

A challenge to the undertaking the SEA and a future challenge for lower tier assessments and decision making by local authorities is the lack of a centralised database including data (for both Ireland and Northern Ireland) that could make all environmental baseline data readily available and in a consistent format. This challenge is one which is encountered for various plans, programmes and projects and is overcome by investing time resources in assimilating information from various sources.

The information used by the assessment and referred to in this report is appropriate for this level of decision making and environmental assessment.

Table 3.1 Checklist of Information included in this Environmental Report

Information Required to be included in the Environmental Report	Corresponding Section of this Report
(A) Outline of the contents and main objectives of the plan or programme, and of its relationship with other relevant plans and programmes	Sections 2, 5 and 8
(B) Description of relevant aspects of the current state of the environment and the evolution of that environment without implementation of the plan or programme	Section 4
(C) Description of the environmental characteristics of areas likely to be significantly affected	Sections 4, 7 and 8
(D) Identification of any existing environmental problems which are relevant to the plan or programme, particularly those relating to European protected sites	Section 4
(E) List environmental protection objectives, established at international, EU or National level, which are relevant to the plan or programme and describe how those objectives and any environmental considerations have been taken into account when preparing the Plan	Sections 5, 7, 8 and 9
(F) Describe the likely significant effects on the environment	Sections 7 and 8
(G) Describe any measures envisaged to prevent, reduce and as fully as possible offset any significant adverse environmental effects of implementing the plan or programme	Section 9
(H) Give an outline of the reasons for selecting the alternatives considered, and a description of how the assessment was undertaken (including any difficulties)	Sections 6, 7 and 8
(I) A description of proposed monitoring measures	Section 10
(J) A non-technical summary of the above information	Non-Technical Summary
(K) Interrelationships between each environmental topic	Addressed as it arises within each Section

Section 4 Relevant aspects of the current state of the Environment

4.1 Introduction

Reflecting the specifications in the SEA Directive, the relevant aspects of the current state of the environment for the following environmental components are identified in this section: biodiversity and flora and fauna, population and human health, soil, water, air and climatic factors, material assets, cultural heritage including architectural and archaeological heritage, landscape and the interrelationship between the above factors.

Information which is relevant to lower tier environmental assessments and decision making is identified (note that Article 5 of the SEA Directive, in accordance with the established European principle of subsidiarity, requires that the Environmental Report includes the information that may reasonably be required taking into account, inter alia, the extent to which certain matters are more appropriately assessed at different levels in that process in order to avoid duplication of the assessment).

The information identified will be used by local authorities and others to inform lower tier environmental assessments and decision making.

As noted previously, while the immediate catchment of the WAW is the coastal zone, the Programme Area for the purpose of the Operational Programme is the totality of the nine coastal counties (Donegal, Leitrim, Sligo Mayo, Galway, Clare, Limerick, Kerry and Cork). This aids with monitoring and measuring given that most data, including tourism and environmental data sets, are most readily available at the level of the county.

4.2 Likely Evolution of the Environment in the Absence of a new Programme

The likely evolution of the environment in the absence of a new Programme would resemble Option 1 'Continuation of Uncoordinated Approach' which is detailed and evaluated under Sections 6 and 7 of this report.

This option would involve continued uncoordinated trend growth of visitor numbers with associated promotion maintenance, repair and development of tourism projects over 35 touring routes.

This option would not contribute towards improvements in environmental management and protection and would be the most likely option whereby significant residual adverse environmental effects would occur.

Works would be undertaken by a variety of local groups, private landowners and local authorities outside of a framework resulting in the proliferation of viewing points and associated developments — potentially including new and improved access roads — along the entirety of the route. Impacts and mitigation along the western seaboard would not be considered as a whole, only on a case by case basis where works are part of formal consenting procedures.

4.3 Biodiversity and Flora and Fauna

4.3.1 Relevant aspects

Information on biodiversity and flora and fauna which is relevant to the Operational Programme and lower tier assessments and decision making by local authorities and others includes available information on designated ecological sites and protected species, ecological connectivity (including stepping stones and corridors) and non-designated habitats.

Ecological designations include:

- Candidate Special Areas of Conservation¹⁶ (cSACs) and Special Protection Areas¹⁷ (SPAs);
- UNESCO World Heritage and UNESCO Biosphere sites¹⁸;
- Ramsar Sites¹⁹;
- Salmonid Waters²⁰;

¹⁶ cSACs have been selected for protection under the European Council Directive on the conservation of natural habitats and of wild fauna and flora (92/43/EEC) by the DECLG due to their conservation value for habitats and species of importance in the European Union. The sites are *candidate* sites because they are currently under consideration by the Commission of the European Union. The Habitats Directive seeks to establish Natura 2000, a network of protected areas throughout the EU. It is the responsibility of each member state to designate SACs to protect habitats and species, which, together with the SPAs designated under the 1979 Birds Directive, form Natura 2000.

¹⁷ SPAs have been selected for protection under the 1979 European Council Directive on the Conservation of Wild Birds (79/409/EEC) - referred to as the Birds Directive - by the DECLG due to their conservation value for birds of importance in the European Union.

¹⁸ United Nations Educational, Scientific and Cultural Organization (UNESCO) World Heritage List comprises sites of outstanding universal value: cultural, natural or mixed. The UNESCO Biosphere Reserves List comprises areas of terrestrial and coastal ecosystems promoting solutions to reconcile the conservation of biodiversity with its sustainable use.

¹⁹ Ramsar sites are designated and protected under the Convention of Wetlands of International Importance, especially as Water Fowl Habitat, which was established at Ramsar in 1971 and ratified by Ireland in 1984. Ireland presently has 45 sites designated as Wetlands of International Importance, with surface areas of 66,994 hectares. The objective of a Ramsar site is the conservation of wetlands for wildfowl. While Ireland ratified the Ramsar Convention in 1984 there is no legal backing for Ramsar sites unless they are also Nature Reserves or SPAs and as such are protected by the Wildlife Acts 1976 and 2000 or the Birds or Habitats Directives.

²⁰ Salmonid waters are designated and protected as under the European Communities (Quality of Salmonid Waters)

- Shellfish Waters²¹;
- Freshwater Pearl Mussel catchments²²;
- Flora Protection Order²³ sites;
- Wildlife Sites (including Nature Reserves²⁴);
- Certain entries to the Water Framework Directive Register of Protected Areas²⁵;
- Natural Heritage Areas (NHAs) and proposed Natural Heritage Areas (pNHAs)²⁶;
- Wildfowl Sanctuaries (see S.I. 192 of 1979)²⁷; and
- Tree Preservation Orders (TPOs)²⁸.

Regulations 1988 (SI No. 293 of 1988). Designated Salmonid Waters are capable of supporting salmon (Salmo salar), trout (Salmo trutta), char (Salvelinus) and whitefish (Coregonus).

²¹ In order to protect existing shellfish waters and to ensure the future protection of these areas, the European Union introduced the Shellfish Waters Directive (2006/113/EC). The purpose of this Directive is to put in place concrete measures to protect waters, including shellfish waters, against pollution and to safeguard certain shellfish populations from various harmful consequences, resulting from the discharge of pollutant substances into the sea. The Directive applies to the aquatic habitat of bivalve and gastropod molluscs only (includes oysters, mussels, cockles, scallops and clams). It does not include crustaceans such as lobsters, crabs and crayfish.

²² Freshwater pearl mussel is a globally threatened, long-lived and extremely sensitive species that can be impacted by many forms of pollution, particularly sediment and nutrient pollution and by hydrological and morphological changes, which may arise from developments, activities or changes in any part of the catchment.

²³ The current list of plant species protected by Section 21 of the Wildlife Act, 1976 is set out in the Flora (Protection) Order, 1999.

²⁴ A Nature Reserve is an area of importance to wildlife, which is protected under Ministerial order. There are currently 78 Statutory Nature Reserves. Most are owned by the State but some are owned by organisations or private landowners.

²⁵ In response to the requirements of the Water Framework Directive a number of water bodies or parts of water bodies which must have extra controls on their quality by virtue of how their waters are used by wildlife have been listed on Registers of Protected Areas (RPAs). RPAs include those for Protected Habitats or Species, Shellfish, Salmonid, Nutrient Sensitive Areas, Recreational Waters and Drinking Water.

²⁶ NHAs are designated due to their national conservation value for ecological and/or geological/geomorphological heritage. They cover nationally important semi-natural and natural habitats, landforms or geomorphological features, wildlife plant and animal species or a diversity of these natural attributes. NHAs are designated under the Wildlife (Amendment) Act 2000. pNHAs were published on a non-statutory basis in 1995, but have not since been statutorily proposed or designated. These sites are of significance for wildlife and habitats.

²⁷ Wildfowl Sanctuaries are areas that have been excluded from the 'Open Season Order' so that game birds can rest and feed undisturbed. There are 68 sanctuaries in the State. Shooting of game birds is not allowed in these sanctuaries.

Relevant ecological designations in Northern Ireland include:

- Natura 2000 Sites (these are European Sites – see description above);
- Areas of Special Scientific Interest²⁹;
- Nature Reserves³⁰; and
- Ramsar Sites (see description above).

Protected Species include:

- Annex IV (Habitats Directive) species
 of flora and fauna, and their key
 habitats (i.e. breeding sites and
 resting places), which are strictly
 protected wherever they occur,
 whether inside or outside the above
 sites, e.g. Otter and bats;
- Other species of flora and fauna and their key habitats which are protected under the Wildlife Acts, 1976-2000, wherever they occur; and
- 'Protected species and natural habitats' as defined in the European Liability Directive (2004/35/EC) and European Communities (Environmental Liability) Regulations, 2008, including: Birds Directive -Annex I species and other regularly occurring migratory species, and their habitats (wherever they occur) and Habitats Directive - Annex I habitats, Annex II species and their habitats, and Annex IV species and their breeding sites and resting places (wherever they occur).

Specific habitats and species in specific locations will be given consideration through project level planning and associated assessments. Depending on the nature of lower tier projects, sensitive species may include, for example, corncrake and breeding waders (such as Dunlin, Curlew, Red Shank, Lapwing, Golden Plover) and Snipe. Sensitive habitats and their species may include

machair, dunes and cliffs. Such habitats can support species such as:

- Rare insects like the Great Yellow Bumblebee, Belted Beauty moth and the Red-banded Wasp; and
- Sensitive birds such as Ringed Plovers, Oystercatchers, Twite and Cloughs.

The following information is relevant to ecological networks and connectivity and non-designated habitats:

- CORINE land cover mapping (including areas likely to contain a habitat listed in annex 1 of the Habitats Directive)³¹;
- Watercourses, wetlands and peatlands;
- Other relevant County Development Plan designations;
- The EPA's Framework National Ecological Network for Ireland³²; and
- Other sites of high biodiversity value or ecological importance, e.g. BirdWatch Ireland's 'Important Bird Areas' (Crowe et al., 2009).

Ecological networks are important connecting areas of local biodiversity with each other and with nearby designated sites so as to prevent islands of habitat from being isolated entities. They are composed of linear features, such as treelines, hedgerows and rivers/streams, which provide corridors or stepping stones for wildlife species moving within their normal range. They are important for the migration, dispersal and genetic exchange of species of flora and fauna particularly for mammals, especially for bats and small birds and facilitate linkages both between and within designated ecological the non-designated surrounding countryside and urban areas.

²⁸ TPOs are a planning mechanism whereby individual trees or groups of trees can be identified as important and protected by a TPO.
²⁹ Areas of Special Scientific Interest (ASSIs) are protected

²⁹ Areas of Special Scientific Interest (ASSIs) are protected areas that represent the best of Northern Ireland's wildlife and geological sites that make a considerable contribution to the conservation of Northern Ireland's most valuable natural places.

³⁰ Nature reserves are chosen from among the very best examples of Northern Ireland's wildlife, habitats and geology. They contain a wide range of species, communities and geology and their designation is a public recognition of their importance.

³¹ The CORINE land cover mapping classifies land cover under various headings. This dataset allows for the identification of lands that are likely to be most valuable to biodiversity including those which are likely to contain a habitat listed in Annex 1 of the Habitats Directive e.g. natural grasslands, peat bogs, salt marshes. CORINE Land Cover (CLC) is a map of the European environmental landscape based on interpretation of satellite images. Land cover is the observed physical cover, as seen from the ground or through remote sensing, including for example natural or planted vegetation, water and human constructions which cover the earth's surface.

³² The EPA's Framework National Ecological Network provides a classification of the relative importance of areas by virtue of the biodiversity and flora that they contain and the connectivity they provide. Many of the areas identified are corridors.

Article 10 of the Habitats Directive recognises the importance of ecological networks as corridors and stepping stones for wildlife, including for migration, dispersal and genetic exchange of species of flora and fauna. The Directive requires that ecological connectivity and areas of ecological value outside the Natura 2000 network of designated ecological sites are maintained.

Ecological islands or areas of habitat that are not connected to surrounding ecologically valuable habitats can also be important.

4.3.2 Further Detail

4.3.2.1 Natura 2000 sites

Additional information on Natura 2000 sites is provided in the AA Natura Impact Report which accompanies the OP and this Environmental Report on public display.

Figure 4.1 maps Natura 2000 sites within 15km of the Wild Atlantic Way in Ireland and Northern Ireland. Also shown on Figure 4.1 are the borders of River Basin Districts including those which are shared with Counties Derry, Tyrone and Fermanagh in Northern Ireland.

The Zone of Influence of the Programme with respect to potential impacts upon ecology via surface waters can be estimated to be all River Basin Districts either wholly within or partially within the study area, including estuarine and coastal water bodies.

4.3.2.2 National Parks and UNESCO Sites

National Parks are designated by the DECLG and there are six located in Ireland. Five out of the six National Parks are in counties associated with the Wild Atlantic Way:

- The Burren National Park, Co. Clare
- Ballycroy National Park, Co. Mayo
- Connemara National Park, Co. Galway
- Glenveagh National Park, Co, Donegal
- Killarney National Park, Co. Kerry

Skellig Michael, one of the two Skellig Islands off the coast of County Kerry is designated as a UNESCO World Heritage Site.

4.3.2.3 Land Cover Mapping

Figure 4.2 illustrates the 2012 CORINE classification of landcover under various

headings. Land cover categories which indicate lands that are likely to be most valuable to biodiversity include broad-leaved forests, mixed forests, natural grassland, moors and heathlands, transitional woodland scrub, beaches, dunes, sand, inland marshes, peat bogs, salt marshes, intertidal flats, stream courses, water bodies and coastal lagoons.

4.3.2.4 Natural Heritage Areas and Areas likely to contain Annex I Habitats

Natural Heritage Areas (NHAs), proposed NHAs and areas likely to contain habitats listed on Annex I of the Habitats Directive are illustrated on Figure 4.3. Also shown on this Figure are Water Management Units.

4.3.3 Regional Spatial Assessment of Natural Heritage

A regional spatial assessment of Natural Heritage (prepared as part of this SEA) is provided at Figure 4.4 and Table 4.1.

This very high-level assessment identified two types of zones with regionally similar areas of natural heritage; Zones B and D — which dominantly comprise the working landscapes and largely settled coastal plains of Sligo, Clare and North Kerry.

Zones A, C and E which dominantly consist of peninsular environments of mountains, bogs, rocky coasts and scattered farming with scattered settlements.

All of these are highly sensitive — but also highly designated. Most of the major habitat designations cross both county boundaries and WFD River Basin District boundaries. This means that the management plans and conservation objectives are well integrated — both spatially and thematically — ensuring consistent protection at a regional scale.

At a very general level, the coastal plains are more robust landscapes with a higher capacity for new developments and uses to be readily absorbed by existing settlements and infrastructure – which is more widespread in these areas.

By contrast the natural heritage in the peninsular environments is significantly more

sensitive with correspondingly little capacity to absorb new development outside the immediate environs of the limited number and extent of areas of existing settlement and infrastructure.

The Assessment notes that no significant adverse residual effects are likely at a regional level if uses and developments conform with existing regulatory requirements and Fáilte Ireland Guidelines.

4.3.4 Existing Problems

Previous changes in land uses arising from human development have resulted in a loss of biodiversity and flora and fauna however legislative objectives governing biodiversity and fauna were not identified as being conflicted with.

The Department of Arts, Heritage and the Gaeltacht's Article 17 report on the Status of EU Protected Habitats and Species in Ireland (2013) identifies many Irish habitats to be of unfavourable status and many to be still declining, although it also identifies that a range of positive actions are underway. The report identifies that the majority of EUprotected species are, however, "Favourable" status in Ireland, and stable, although a small number are considered to be in "Bad" status and continue to require concerted efforts to protect them.

The Operational Programme includes robust measures to contribute towards the protection of biodiversity and flora and fauna.

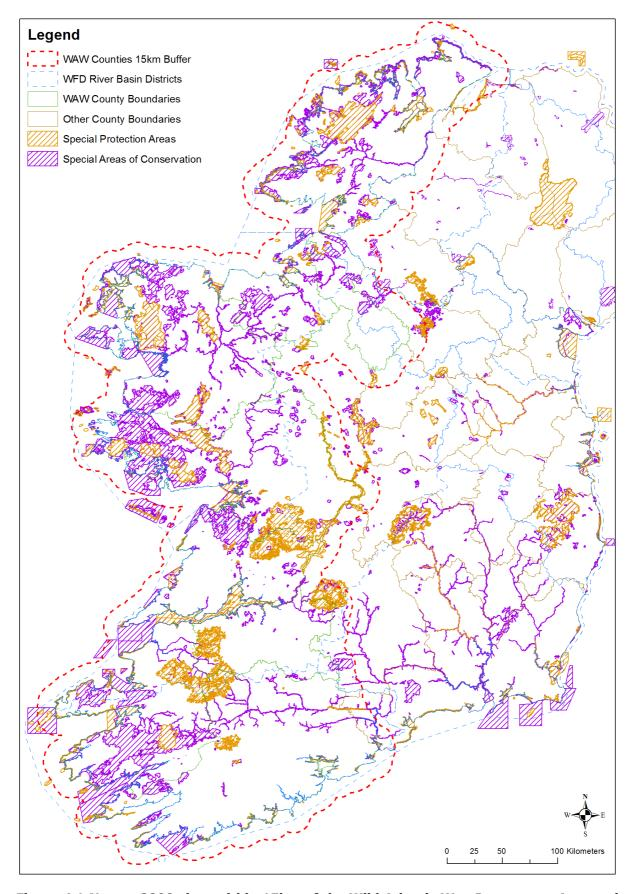


Figure 4.1 Natura 2000 sites within 15km of the Wild Atlantic Way Programme Area and River Basin Districts

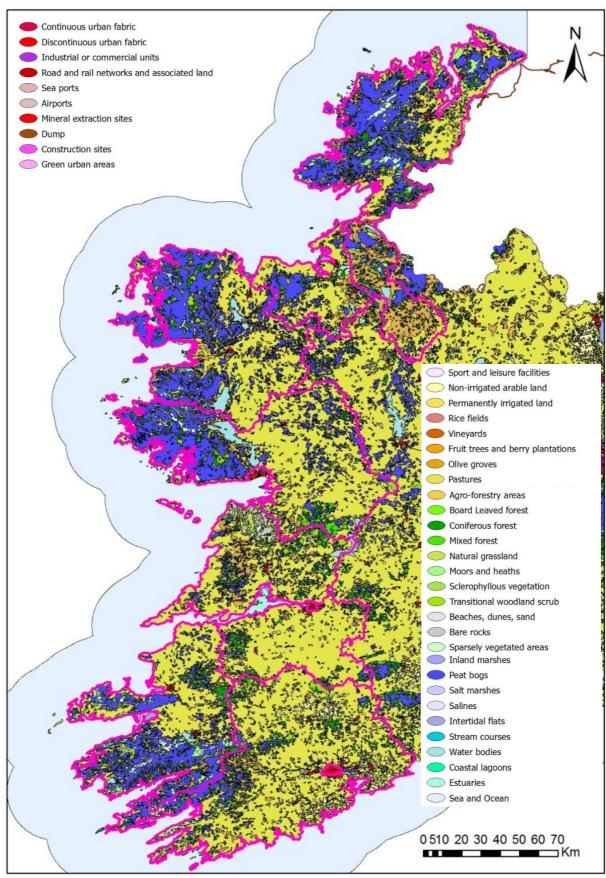


Figure 4.2 CORINE Landcover Mapping 2012

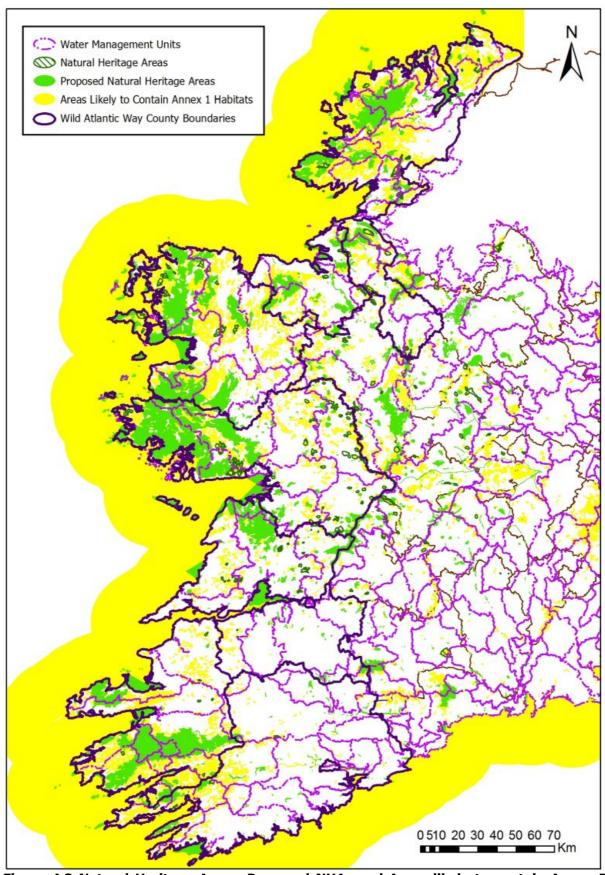
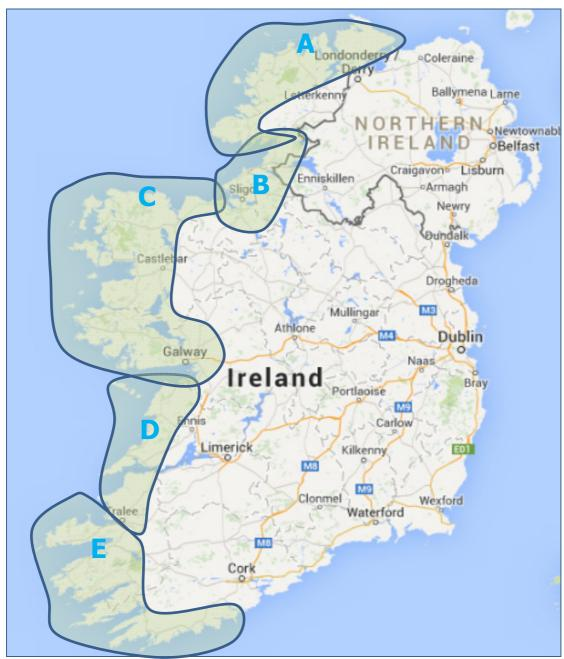


Figure 4.3 Natural Heritage Areas, Proposed NHAs and Areas likely to contain Annex I Habitats and Water Management Units



Natural Heritage

Zone Characteristic Features

- A. Mountains, bogs, rocky coasts, islands and scattered farming [Western lowland blanket bog, wet heaths, permanent lowland wet meadows, lowland grasslands and coastal communities]
- **B.** Coastal farming, Mixed sandy and rocky coasts, mountains, bogs [Lowland Grasslands, wet heaths, permanent lowland wet meadows and coastal communities and western lowland blanket bog]
- C. Mountains, bogs, rocky coasts, islands and scattered settlements [Western lowland blanket bog, wet heaths, permanent lowland wet meadows and coastal communities]
- **D.** Coastal farming Rocky Coasts, Bogs [Lowland and marginal grasslands and wetlands and wet heaths]
- **E.** Mountains, bogs, rocky coasts, islands and scattered farming [Western lowland blanket bog, dry heather, wet heaths and heathy grassland, lowland grasslands]

Figure 4.4 Natural Heritage Regional Zones

Regional Natural Heritage Assessment					
Zone	Character	Sensitivity	WAW Effects	Mitigation	
A	Donegal Peninsular Mountains, bogs, rocky coasts and scattered farming with scattered settlements. Contains extensive areas of designated habitats, species and features.	Generally high sensitivity both to new development and activities associated with maintenance and renewal of existing developments. Sensitivity is highest outside of established settlements and existing road network.	Developments or use of an inappropriate scale or intensity – even of a small scale – can have disproportionately extensive effects.	None required if use and development conform with existing regulatory requirements and FI Guidelines	
В	Sligo Coastal Plain Coastal farming, Mixed sandy and rocky coasts, mountains, bogs – this zone is characterised by many types of different habitats and species in very close proximity	Generally robust with locally high sensitivity – often with transitions between significantly different habitats over very short distances.	Developments within working landscapes and established settlements will have little discernible effect – care required in the vicinity of individual sites.	None required if use and development conform with existing regulatory requirements and FI Guidelines	
С	Mayo/Galway Peninsular Mountains, bogs, rocky coasts and scattered farming with scattered settlements. Contains extensive areas of designated habitats, species and features.	Generally high sensitivity both to new development and activities associated with maintenance and renewal of existing developments. Sensitivity is highest outside of established settlements and existing road network.	Developments or use of an inappropriate scale or intensity – even of a small scale – can have disproportionately extensive effects.	None required if use and development conform with existing regulatory requirements and FI Guidelines	
D	Clare / North Kerry Coastal Plain Coastal farming, Mixed sandy and rocky coasts, mountains, bogs – this zone contains large-scale areas of designated habitats, species and features	Generally robust with locally high sensitivity in the unique Burren landscapes and nearby large-scale coastal seacliff complexes.	Developments within working landscapes and established settlements will have little discernible effect – care required in the vicinity of individual sites.	None required if use and development conform with existing regulatory requirements and FI Guidelines	
E	South Kerry/ West Cork Peninsular Mountains, bogs, rocky coasts and scattered farming with scattered settlements. Contains extensive areas of designated habitats, species and features.	Generally high sensitivity both to new development and activities associated with maintenance and renewal of existing developments. Sensitivity is highest outside of established settlements and existing road network.	Developments or use of an inappropriate scale or intensity – even of a small scale – can have disproportionately extensive effects.	None required if use and development conform with existing regulatory requirements and FI Guidelines	

Table 4.1 Regional Assessment of Natural Heritage

4.4 Population and Human Health

The impact of implementing the Programme on population and human health is influenced by the impacts which the Programme will have upon environmental vectors. Environmental vectors are environmental components, such as air, water or soil, through which contaminants or pollutants, which have the potential to cause harm, can be transported so that they come into contact with human beings. Population and human health has the potential to interact with:

- The quality of water bodies (see Section 4.6);
- Flood risk (see Section 4.6.3); and
- The appropriateness and adequateness of infrastructure (see Section 4.8).

Emission limits for discharges to air, soil and water are set with regards to internationally recognised exposure limit values. These are generally set to be many times the safe exposure limit - in order to provide protection. In the event that a plan or programme began to have adverse health effects on surrounding populations it is likely that it would have been identified as being in breach of such emission standards at a very early stage - and long before the manifestation of any adverse health effects in the population.

4.4.1 Existing Problems

Subject to exemptions provided for by Article 4 of the Water Framework Directive (WFD)³³, based on available water data, certain surface and groundwater bodies will need improvement in order to comply with the objectives of the WFD (see Section 4.6).

There is historic and predictive evidence of flooding in various locations in both Ireland and Northern Ireland (see Section 4.6.3).

³³ Article 4 of the WFD sets out various exemptions for deterioration in status caused as a result of certain physical modifications to water bodies. This is provided: all practicable mitigation measures are taken; there are reasons of overriding public interest or the benefits to human health, safety or sustainable development outweigh the benefits in achieving the WFD objective; there are no better alternatives; and the reasons for the physical modification are explained in the relevant river basin management plan.

Along the entire length of the Wild Atlantic Way only three beaches failed to comply with mandatory/guide values and received Poor Water Quality Status in 2013. The Office of Environmental Enforcement (OEE), within the EPA, follows up on the cause of any bathing area failing the minimum EU mandatory values and the measures being taken by the relevant local authority to bring the bathing water into compliance.

Water services infrastructure capacity and effluent quality can interact with human health. Infrastructure capacity and effluent quality are compliant in the majority of areas surveyed, though a there are a limited number of challenges with respect to water services which are outlined under Section 4.8.4.

4.5 Soil

Soil is the top layer of the earth's crust. It is formed by mineral particles, organic matter, water, air and living organisms. Soil can be considered as a non-renewable natural resource because it develops over very long timescales. It is an extremely complex, variable and living medium and performs many vital functions including: food and other biomass production, storage, filtration and transformation of many substances including water, carbon, and nitrogen. Soil has a role as a habitat and gene pool, serves as a platform for human activities, landscape and heritage and acts as a provider of raw materials. Such functions of soil are worthy of protection because of their socio-economic as well as environmental importance. Soils in any area are the result of the interaction of various factors, such as parent material, climate, vegetation and human action.

To date, there is no legislation which is specific to the protection of soil resources. However, there is currently an EU Thematic Strategy on the protection of soil which includes a proposal for a Soil Framework Directive which proposes common principles for protecting soils across the EU.

Information sources relevant to the environmental component of soil which may be used in lower tier assessments and decision making by local authorities includes:

- Soil types (2006) published by Teagasc, Geological Survey of Ireland (GSI), Forest Service & EPA;
- Soils and Subsoils Class (2006) published by Teagasc, GSI, Forest Service & EPA (2006);
- Sites of Geological Interest which have been published for some counties and provisional information on same for other counties (both available from GSI);
- Other datasets published by and available from GSI including those relating to Bedrock Geology, Quaternary Geology, Mineral deposits, Groundwater Resources and Landslides; and
- Datasets on contaminated soils which may be kept by local authorities (these occur most often in urban areas).

4.5.1 Existing Problems

Legislative objectives governing soil were not identified as being conflicted with.

4.6 Water

4.6.1 The Water Framework Directive

Since 2000, Water Management in the EU has been directed by the Water Framework Directive 2000/60/EC (WFD). The WFD requires that all Member States implement the necessary measures to prevent deterioration of the status of all waters - surface, ground, estuarine and coastal - and protect, enhance and restore all waters with the aim of achieving "good status" by 2015. All public bodies are required to coordinate their policies and operations so as to maintain the good status of water bodies which are currently unpolluted and improve polluted water bodies to good status by 2015.

Article 4 of the WFD sets out various exemptions for deterioration in status caused as a result of certain physical modifications to water bodies. This is provided: all practicable mitigation measures are taken; there are reasons of overriding public interest or the benefits to human health, safety or sustainable development outweigh the benefits in achieving the WFD objective; there are no better alternatives; and the reasons for the

physical modification are explained in the relevant river basin management plan.

For the purpose of implementing the WFD, Ireland has been divided into eight River Basin Districts (RBDs) or areas of land that are drained by a large river or number of rivers and the adjacent estuarine/coastal areas. Within each RBD - for the purpose of assessment, reporting and management water has been divided into groundwater, rivers, lakes, estuarine waters and coastal waters which are in turn divided into specific, clearly defined water bodies. The Wild Atlantic Way Programme area covers part of four of the eight WFD RBDs on the island of Ireland (see Figure 4.5): the North Western International RBD; the Shannon International RBD: the Western RBD: and the South Western RBD.

River Basin Management Plans have been prepared for each RBD which are being implemented in order to help protect and improve all waters. The Management Plans provides specific policies for individual river basins in order to implement the requirements of the WFD.

4.6.2 Sources of Information

4.6.2.1 Surface and ground waters

WFD Monitoring Programmes are undertaken in Ireland by the EPA³⁴ and in Northern Ireland by the Department of the Environment/Northern Ireland Environmental Agency (DoE/NI)³⁵. Overviews of the status for monitored waterbodies are published and made available online.

The EPA undertook an assessment of the 2013 water quality monitoring data in Ireland. It also includes overall national statistics.

The DoE/NI publish an annual Northern Ireland Environmental Statistics Report which includes information on the status of waterbodies.

These assessments present and assess the latest monitoring data with a focus on key issues that affect water quality.

For surface water, the WFD defines 'status' as the general expression of the status of a body

CAAS for Fáilte Ireland 48

_

³⁴ www.epa.ie

³⁵ www.doeni.gov.uk/niea/water-home/wfd.htm

of surface water, determined by the poorer of its ecological status and its chemical status. Thus, to achieve 'good surface water status' both the ecological status and the chemical status of a surface water body need to be at least 'good'.

Ecological status is an expression of the structure and functioning of aquatic ecosystems associated with surface waters. Such waters are classified as of 'good ecological status' when they meet Directive requirements.

Chemical Status is a pass/fail assignment with a failure defined by a face-value exceedance of an Environmental Quality Standards (EQS) for one or more Priority Action Substances (PAS) listed in Annex X of the Water Framework Directive (WFD). The EQS values for individual PAS substances are set at European level. Good surface water chemical status means that concentrations of pollutants in the water body do not exceed the environmental limit values specified in the Directive.

For groundwater bodies, the approach to classification is different from that for surface water. For each body of groundwater, both the chemical status and the quantitative must be determined. Both have to be classed as either *good* or *poor*. The WFD sets out a series of criteria that must be met for a body to be classed as good chemical and quantitative status.

The end of this section contains illustrations of surface water status in Ireland (see Figure 4.6) and Northern Ireland (see Figure 4.7) and ground water status in Ireland (see Figure 4.8).

4.6.2.2 WFD Registers of Protected Areas

The WFD requires that Registers of Protected Areas (RPAs) are compiled for a number of water bodies or part of water bodies which must have extra controls on their quality by virtue of how their waters are used by people and by wildlife. The WFD requires that these RPAs contain: areas from which waters are taken for public or private water supply schemes; designated shellfish production areas; bathing waters; areas which are affected by high levels of substances most commonly found in fertilizers, animal and human wastes - these areas are considered

nutrient sensitive; areas designated for the protection of habitats or species e.g. Salmonid areas; Special Areas of Conservation (SACs); and, Special Protection Areas (SPAs).

Entries to the Registers of Protected Areas in Ireland are shown on Figure 4.9.

4.6.2.3 Bathing Waters

For bathing waters, Mandatory and Guide Values are set out for bathing waters in the 2006 EU Bathing Water Directive. Mandatory Values are values which must be observed if the bathing area is to be deemed compliant with the Directive. Compliance with Guide Values exceeds guidance with Mandatory Values and can be regarded as quality objectives which bathing sites should endeavour to achieve.

Bathing quality was reported as been of extremely high status in 2014 with 94% of bathing waters complying with new stricter EU standards and achieving at least 'Sufficient' water quality status in 2014.

Along the entire length of the Wild Atlantic Way, only two beaches failed to comply with mandatory/guide values and received Poor Water Quality Status in 2014. The Office of Environmental Enforcement (OEE), within the EPA, follows up on the cause of any bathing area failing the minimum EU mandatory values and the measures being taken by the relevant local authority to bring the bathing water into compliance. In all of Northern Ireland only one monitored bathing water failed to comply with mandatory/guide values.

4.6.3 Flooding

Flooding is an environmental phenomenon which, as well have causing economic and social impacts, could in certain circumstances pose a risk to human health. The existence of flood risk across Ireland is illustrated by the mapping of locations of historical flooding events - accessible from relevant Office of Public Works (Ireland) and Rivers Agency websites (Northern Ireland). In addition to this historic mapping there is predictive, modelled Preliminary Flood Risk Assessment mapping available.

National Catchment Flood Risk Assessment and Management (CFRAM) programmes are being undertaken in both Ireland and Northern Ireland with more detailed flood risk maps

currently emerging and Flood Risk Management Plans expected to be finalised by 2016.

4.6.4 Existing Problems

Subject to exemptions provided for by Article 4 of the WFD³⁶, based on available water data, certain surface and groundwater bodies will need improvement in order to comply with the objectives of the WFD.

There is historic and predictive evidence of flooding in various locations in both Ireland and Northern Ireland.

Along the entire length of the Wild Atlantic Way only two beaches failed to comply with mandatory/guide values and received Poor Water Quality Status in 2014. The Office of Environmental Enforcement (OEE), within the EPA, follows up on the cause of any bathing area failing the minimum EU mandatory values and the measures being taken by the relevant local authority to bring the bathing water into compliance.

³⁶ Article 4 of the WFD sets out various exemptions for deterioration in status caused as a result of certain physical modifications to water bodies. This is provided: all practicable mitigation measures are taken; there are reasons of overriding public interest or the benefits to human health, safety or sustainable development outweigh the benefits in achieving the WFD objective; there are no better alternatives; and the reasons for the physical modification are explained in the relevant river basin management plan.

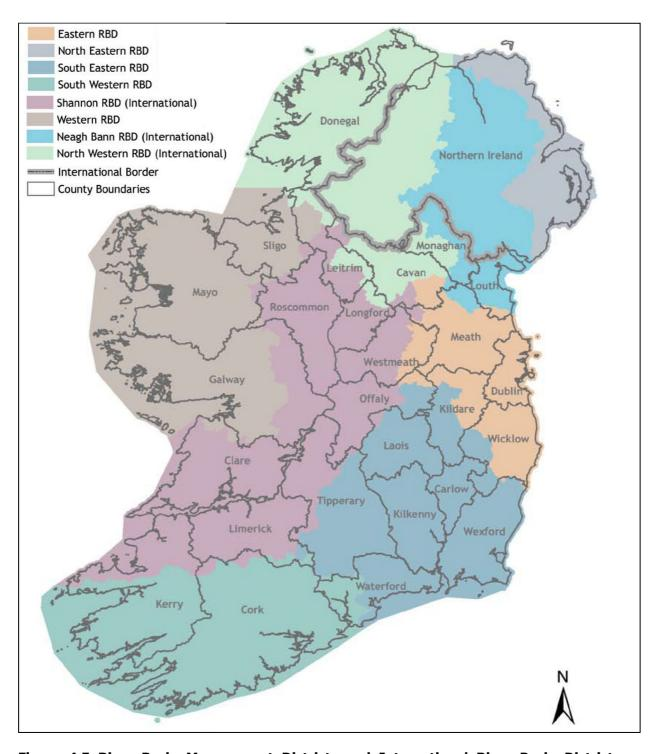


Figure 4.5 River Basin Management Districts and International River Basin Districts across Ireland and Northern Ireland

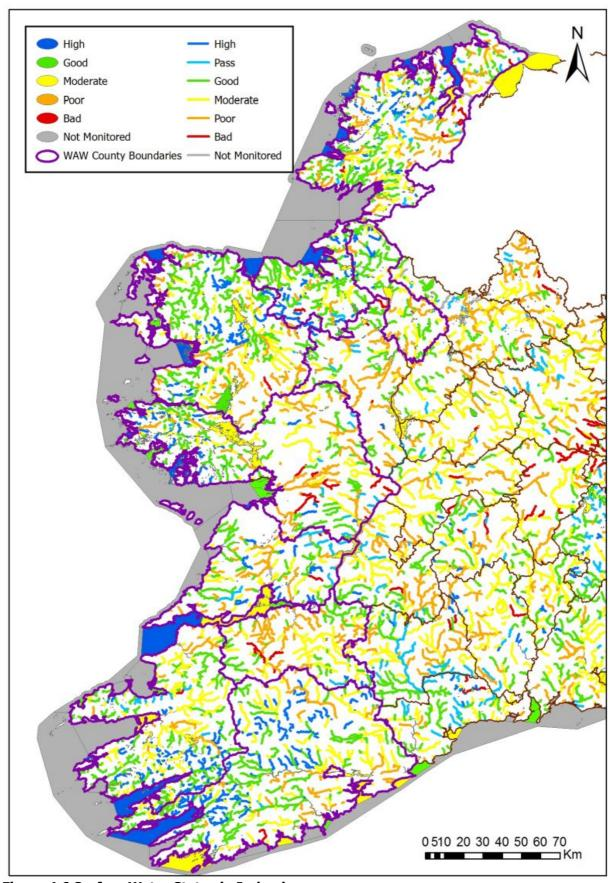


Figure 4.6 Surface Water Status in Ireland

Source: EPA (downloaded from EPA 2014)

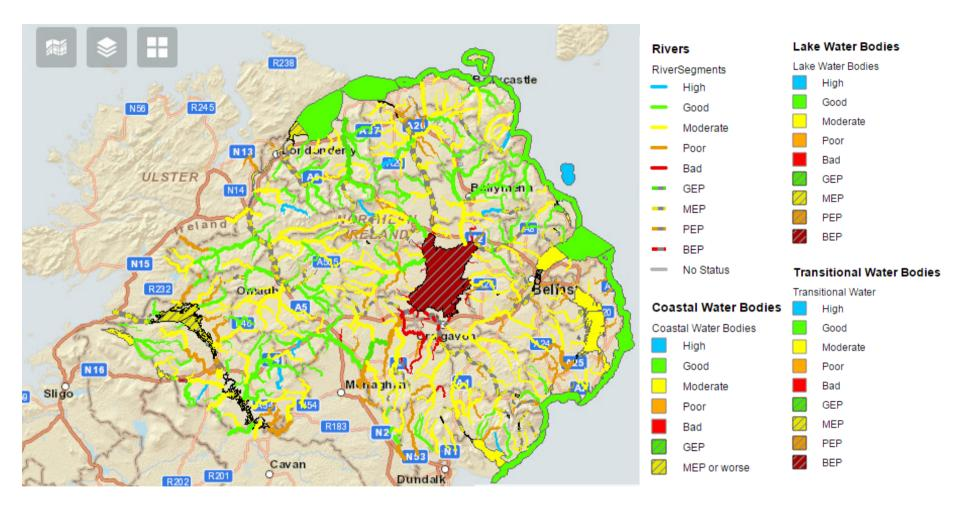


Figure 4.7 Surface Water Status in Northern Ireland

Source: NIEA/DoE (downloaded February 2015; information produced under River Basin Management Plan period 2009-2015)

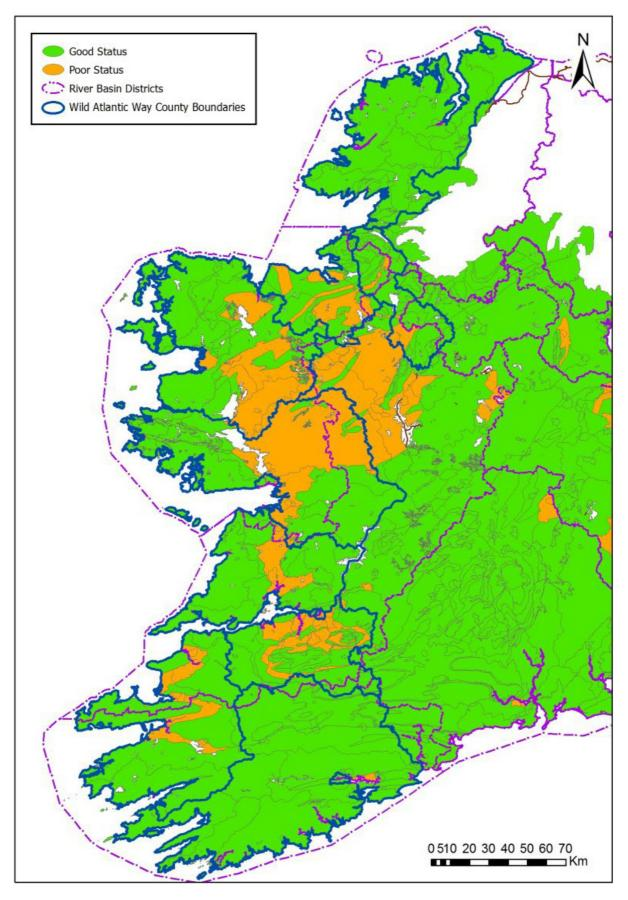


Figure 4.8 Ground Water Status in Ireland Source: EPA (downloaded from EPA 2014)

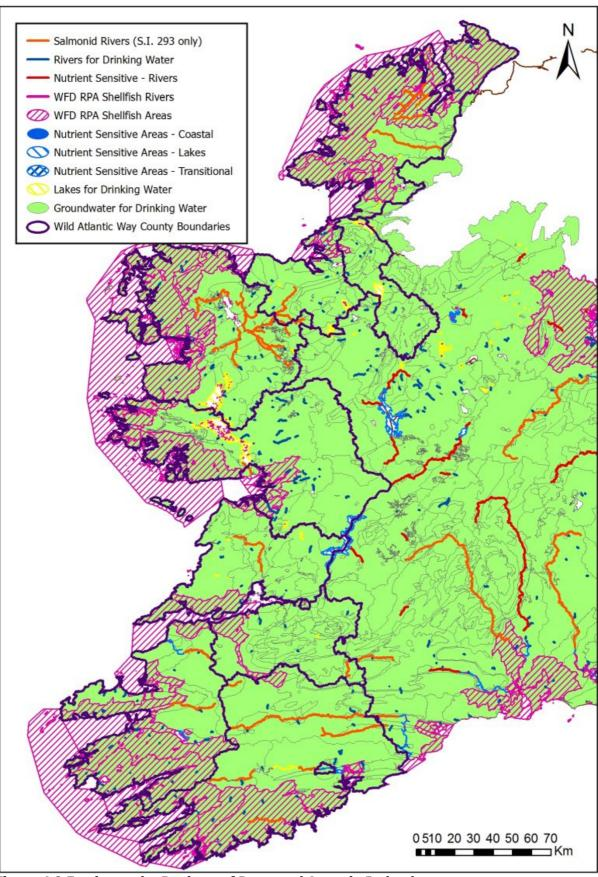


Figure 4.9 Entries to the Register of Protected Areas in Ireland

Source: EPA (downloaded from EPA 2014)

4.7 Air and Climatic Factors

4.7.1 Climatic Factors

The key issue involving the assessment of the effects of implementing the Plan on climatic factors relates to greenhouse gas emissions arising from transport.

By providing for a driving route intended for motorised primarily transport, Programme would be likely to contribute towards increases in greenhouse emissions. In the longer term, the Programme allows for increases in walking and cycling levels and integration of existing and planned walkways and greenways of local authorities into the route. Overtime therefore the route could allow for contributions towards sustainable mobility.

The Programme would be likely to contribute towards travel related emissions to air as a result of visitors getting to Ireland and to the west coast. Although transport policy is currently not the subject of SEA in Ireland, the Monitoring Strategy that is being implemented (see Section 10) will provide information relating to journeys by visitors to Ireland by air – this information will be made available to transport planning and associated environmental assessments.

Ireland's emissions profile has changed considerably since 1990, with the contribution from transport more than doubling and the share from agriculture reducing since 1998. Travel is a source of:

- 1. Noise;
- 2. Air emissions; and
- 3. Energy use (39% of Total Final Energy Consumption in Ireland in 2012 was taken up by transport, the largest take up of any sector)³⁷.

Between 2008 and 2011, Ireland's greenhouse gas emissions decreased across all sectors due to the effects of the economic downturn with emissions falling by 15.2% between 2008 and 2011. However, 2012 saw emissions rise by 1.2% when compared with 2011³⁸.

Maximising sustainable mobility will help Ireland meet its emission target for greenhouse gases under the 2020 EU Effort Sharing target which commits Ireland to reducing emissions from those sectors that are not covered by the Emissions Trading Scheme (e.g. transport, agriculture, residential) to 20% below 2005 levels.

The EPA 2015 publication *Ireland's Greenhouse Gas Emission Projections 2014-2035*, identifies that:

- Under the 'worst case' scenario, Ireland is projected to cumulatively exceed its obligations by 4 Mtonnes of CO2eq over the period 2013-2020.
- Under the 'best case' scenario, Ireland is projected to cumulatively meet its compliance obligations over the 2013-2020 period and meet its 2020 target. This takes into account overachievement of the annual limits in the period 2013- 2017 which is banked and used in the years 2018-2020. The report identifies that achieving the outlook under the 'best case' scenario will require focus and which includes renewable targets for transport and heat as well as energy efficiency targets.

Flooding - see Section 4.6.3 - is influenced by climatic factors.

4.7.2 Ambient Air Quality

In order to protect human health, vegetation and ecosystems, EU Directives set down air quality standards in Ireland and the other Member States for a wide variety of pollutants. These pollutants are generated through fuel combustion, space in heating, traffic, electricity generation and industry and, in sufficient amounts, could affect the well-being of the areas inhabitants. The EU Directives include details regarding how ambient air quality should be monitored, assessed and managed.

The principles to this European approach are set out under the Air Quality Framework Directive 1996 as transposed into Irish law under the Environmental Protection Agency Act 1992 (Ambient Air Quality Assessment and Management) Regulations 1999 (SI No. 33 of 1999).

³⁷ Sustainable Energy Ireland (2014) *Energy in Ireland* 1990 – 2012

³⁸ EPA (2014) Ireland's Greenhouse Gas Emissions in 2012

Four daughter Directives lay down limits or thresholds for specific pollutants. The first two of these directives cover: sulphur dioxide, nitrogen dioxide and oxides of nitrogen, particulate matter and lead; and, carbon monoxide and benzene. Two more daughter directives deal with: ozone; and polyaromatic hydrocarbons, arsenic, nickel, cadmium and mercury in ambient air.

The EPA's (2014) Air Quality in Ireland 2013 identifies that air quality in Ireland continues to be good. The report identifies that the key future challenge for Ireland is in decreasing certain concentrations in ambient air (PAH, PM10 and PM2.5 concentrations) to below that of the World Health Organisation (WHO) air quality guideline values, particularly if the European Commission's review on air quality legislation leads it to adopt the more stringent limits recommended by the WHO. The impact of these pollutants on Irish air quality is directly attributable to the choices we make for home heating. Emissions from domestic solid fuel use contribute to high levels of particulate matter and PAH in villages, towns and cities and it is this relationship which needs to be addressed in the coming years.

The most recent air quality report for Northern Ireland "Air Pollution in Northern Ireland 2013" (Department of Northern Ireland, 2014) identifies that EU limit values, target values and corresponding Air Quality Strategy objectives, have been met by the due dates for the following pollutants: particulate matter as PM10 and PM2.5; carbon monoxide; benzene; sulphur dioxide; and, metallic pollutants lead, arsenic, cadmium and nickel.

The report also identifies that a small number of sites close to busy roads in urban areas did not meet the limit values and objectives for nitrogen dioxide in 2013; locations within the Belfast Urban Area did not achieve compliance with the EU limit value for annual mean NO₂. Belfast Urban Area is not alone in this respect: many parts of the UK (and other Member States of Europe) have reported similar exceedances.

4.7.3 Noise

Noise is unwanted sound. The Noise Directive - Directive 2002/49/EC relating to the assessment and management of environmental noise - is part of an EU strategy

setting out to reduce the number of people affected by noise in the longer term and to provide a framework for developing existing EU policy on noise reduction from source. The Directive requires competent authorities in Member States to:

- Draw up strategic noise maps for major roads, railways, airports and agglomerations, using harmonised noise indicators³⁹ and use these maps to assess the number of people which may be impacted upon as a result of excessive noise levels;
- Draw up action plans to reduce noise where necessary and maintain environmental noise quality where it is good; and,
- Inform and consult the public about noise exposure, its effects, and the measures considered to address noise.

The Directive does not set any limit value, nor does it prescribe the measures to be used in the action plans, which remain at the discretion of the competent authorities.

4.7.4 Existing Problems

Legislative objectives governing air and climatic factors were not identified as being conflicted with.

4.8 Material Assets

4.8.1 Introduction

Resources that are valued and that are intrinsic to specific places are called 'material assets'. Material Assets relevant to this SEA include:

- Existing roads;
- Waters of economic value;
- Water services; and
- Waste management services.

Other material assets covered by the SEA include archaeological and architectural heritage (see Section 4.9) natural resources of

CAAS for Fáilte Ireland 57

.

³⁹ [Lden (day-evening-night equivalent level) and Lnight (night equivalent level)]

economic value, such as water⁴⁰ and air (see also Sections 4.7 and 4.6).

4.8.2 Existing Roads

Existing roads provide an opportunity to align the Wild Atlantic Way route without requiring new built development.

The route was identified by primarily 'stitching' together a number of pre-existing touring routes, where appropriate, and providing linkages between them to form a contiguous touring route from Donegal to West Cork. While it was considered that all of this route had the capacity to accommodate two-way car and camper van traffic, it was not considered wide enough to accommodate larger coaches. In particular, 31% of the route was identified as not being able to accommodate coach traffic. For this reason, a separate coach route was identified, which diverts from the main 'independent travellers route', taking coaches onto roads that have the capacity to accommodate them. This approach to the use of existing roads allowed for the avoidance of adverse effects that could have occurred were new roads to be developed or existing roads widened.

4.8.3 Waters of Economic Value

Waters of economic value include those which are valuable to tourism and those which facilitate commercial fishing and recreational activities.

Fáilte Ireland's have identified waters of national tourism significance in a report entitled *Determination of Waters of National Tourism Significance and Associated Water Quality Status (2009)*. Over 70 of 104 water bodies identified in this report are located within counties through which the WAW route is aligned.

The fishing industry along the West Coast of Ireland relates not only to commercial fishing (at sea and inland) but also to tourism and recreational activities. The various harbours provide fishing year round and are used as recreational and amenity harbours.

⁴⁰ Including water bodies identified in Fáilte Ireland's (2009) report *Determination of Waters of National Tourism Significance and Associated Water Quality Status.* The marine resource is very important to West Coast as it supports a significant number of water based activities, both work and pleasure related. These include boat hire, yachting, adventure sports, pier/shore angling, sea angling, dolphin, whale and bird watching, hiking, visiting heritage sites and festivals. A number of embarkment points also provide boat trips and sail from the mainland to the various islands during the year.

4.8.4 Water Services

4.8.4.1 Irish Water

The delivery, integration and implementation of strategic water and waste water projects and infrastructural improvements are now the responsibility of the newly established State body Irish Water. The function and role of Irish Water includes:

- Abstracting and treating water;
- Delivering water and waste water services to homes and businesses;
- Installing water meters and billing domestic and business customers;
- Raising finance to fund improvements and repairs in the water system; and
- Maintaining and operating the water system.

4.8.4.2 Planning and Permitting

Water services infrastructure and services are planned and permitted through specific processes which are informed by, inter alia, the needs of land use plans including County Development Plans and Local Area Plans which are required to take into account fluctuating needs, such as those that may arise as a result of existing and future numbers of residents and tourists.

4.8.4.3 Waste Water Compliance

Infrastructure capacity and effluent quality are compliant in the majority of areas surveyed, though a minority of settlements and areas still report the need for further improvement. These are described below to provide a context.

Key findings of the EPA's recent assessment of waste water treatment capacity in urban areas⁴¹ relating to infrastructure and effluent quality include:

⁴¹ EPA (2014) Focus on Urban Waste Water Treatment in 2013

Effluent quality

- 124 of 162 (77%) larger urban areas complied with the mandatory European Union effluent quality and sampling standards.
- 312 of all 441 (71%) secondary treatment plants achieved the European Union effluent quality and sampling standards for the water quality indicator parameters of BOD, COD and suspended solids.
- 16 out of 441 secondary treatment plants did not return a sufficient number of effluent samples in 2013.

Infrastructure

- 9 out of 162 large urban areas did not meet the European Union Directive requirement to provide secondary treatment.
- 8 out of 162 large urban areas did not comply with European Union Directive requirements to provide infrastructure to reduce nutrients and did not meet nutrient quality standards.
- 50% of 350 infrastructural improvements required in EPA licences before the end of 2013 were not completed. Works that were completed include the cessation of 70 discharges and upgrades to 30 waste water treatment plants.

4.8.4.4 Drinking Water

Drinking water must be clean and wholesome. That means it must meet the relevant water quality standards and must not contain any other substance or micro-organism in concentrations or numbers that constitute a potential danger to human health.

Compliance with the drinking water requirements is determined by comparing the results of analyses submitted by water suppliers to the standard for 48 parameters specified in the European Communities (Drinking Water) Regulations (No. 2), 2007. To ensure that these standards are met, each water supply must be monitored on a regular basis.

Under Section 58 of the Environmental Protection Agency Act 1992 the EPA is required to collect and verify monitoring results for all water supplies in Ireland covered by the European Communities (Drinking

Water) Regulations, 2000. The EPA publishes their results in annual reports which are supported by Remedial Action Lists (RALs). The RAL identifies water supplies which are not in compliance with the Regulations mentioned above.

The EPA's most recent (2015) report on the provision and quality of drinking water in Ireland⁴² identifies that in Ireland, 82.1% of the population is provided with drinking water from one of 978 public supplies. The remaining population is served by public or private group water schemes, small private supplies (7.4% of the population) and private wells (serving 10.6% of the population). The report identifies that in public water supplies:

- 99.82 % of samples comply with microbiological parameters.
- 99.51 % of samples comply with chemical parameters.
- 40 Boil No0ces and 4 Water Restriction Notices were issued, affecting 30,519 people.
- E. coli was detected at least once in 10 supplies, up 3 on 2012.
- Trihalomethanes limit was exceeded in 61 supplies, down 35 on 2012.

The most recent EPA Remedial Action List (Q1 of 2015) identifies over 120 out of 978 water supplies in need of improvement. The Remedial Action List identifies measures solving the issues at these supplies.

Drinking water issues generally relate to the quality of the water. Insufficient quantity is less frequently encountered as an issue. In an extreme case, in summer 2014, the Aran Islands suffered drinking water shortages due to depleted reserves. Water restrictions were introduced and water supplies were delivered to the islands.

4.8.5 Waste Management

For the purposes of waste management planning, Ireland is now divided into three regions: Southern, Eastern-Midlands and Connacht-Ulster. Waste management plans for the three regions came into force in 2015.

The EPA publishes data on waste generation and management in the National Waste Report

CAAS for Fáilte Ireland 59

-

⁴² EPA (2015) *The Provision and Quality of Drinking Water in Ireland: A Report for the Year 2013*

and bulletins. The most recent National Waste Report was published in August 2014, reporting waste information for 2012, identified that in 2012, Ireland achieved all its EU obligations across a broad range of waste legislation.

4.8.6 Existing Problems

Infrastructure capacity and effluent quality are compliant in the majority of areas surveyed, though a there are a limited number of challenges with respect to water services which are outlined under Section 4.8.4.

4.9 Cultural Heritage

4.9.1 Archaeological Heritage

Archaeology is the study of past societies through the material remains left by those evidence of societies and the their environment. Archaeological sites and monuments vary greatly in form and date; examples include earthworks of different types and periods, (e.g. early historic ringforts and prehistoric burial mounds), megalithic tombs the Prehistoric period, medieval buildings, urban archaeological deposits and underwater features.

Archaeological heritage is protected under the National Monuments Acts (1930-2004), Natural Cultural Institutions Act 1997 and the Planning Acts.

The Record of Monuments and Places (RMP) is an inventory, put on a statutory basis by amendment to the National Monuments Act 1994, of sites and areas of archaeological significance, numbered and mapped. It is available from the National Monuments Service and at archaeology.ie.

The term 'monument' includes all man-made structures of whatever form or date except buildings habitually used for ecclesiastical purposes. All monuments in existence before 1700 A.D. are automatically considered to be historic monuments within the meaning of the Acts. Monuments of architectural and historical interest also come within the scope of the Acts. Monuments include: any artificial or partly artificial building, structure or erection or group of such buildings, structures or erections; any cave, stone or other natural product, whether or not forming part of the ground, that has been artificially carved, sculptured or worked upon or which (where it does not form part of the place where it is) appears to have been purposely put or arranged in position; any, or any part of any, prehistoric or ancient tomb, grave or burial deposit, or, ritual, industrial or habitation site; and any place comprising the remains or traces of any such building, structure or erection, any such cave, stone or natural product or any such tomb, grave, burial deposit or ritual, industrial or habitation site, situated on land or in the territorial waters of the State', but excludes 'any building or part of

any building, that is habitually used for ecclesiastical purposes' (National Monuments Acts 1930-2004).

A recorded monument is a monument included in the list and marked on the map which comprises the RMP set out county by county under Section 12 of the National Monuments (Amendment) Act, 1994 by the Archaeological Survey of Ireland. The definition includes Zones of Archaeological Potential in towns and all other monuments of archaeological interest which have so far been identified.

Entries to the Record of Monuments and Places in Wild Atlantic Way counties are shown on Figure 4.10.

4.9.2 Architectural Heritage

4.9.2.1 Protected Structures

The term architectural heritage is defined in the Architectural Heritage (National Inventory) and Historic Monuments Act 1999 as meaning all: structures and buildings together with their settings and attendant grounds, fixtures and fittings; groups of structures and buildings; and, sites which are of technical, historical, archaeological, artistic, cultural, scientific, social, or technical interest.

Records of Protected Structures are legislated for under Section 12 and Section 51 of the Planning and Development Act 2000 as amended. Protected Structures are defined in the Planning and Development Act 2000 as amended as structures, or parts of structures that are of special interest from an architectural, historical, archaeological, artistic, cultural, scientific, social or technical point of view.

In relation to a protected structure or proposed protected structure, the following are encompassed:

- (i) The interior of the structure;
- (ii) The land lying within the curtilage⁴³ of the structure;

⁴³ Curtilage is normally taken to be the parcel of ground immediately associated with the Protected Structure, or in use for the purposes of the structure. Protection extends to the buildings and land lying within the curtilage. While the curtilage sometimes coincides with the present property boundary, it can originally have included lands, features or even buildings now in separate ownership, e.g. the lodge of a former country house, or the garden features located in land subsequently sold off. Such lands are described as being attendant grounds, and the

- (iii) Any other structures lying within that curtilage and their interiors; and,
- (iv) All fixtures and features which form part of the interior or exterior of any structure or structures referred to in subparagraph (i) or (iii).

4.9.2.2 Architectural Conservation Areas

In addition to Protected Structures, the Planning and Development Act, 2000 provides the legislative basis for the protection of Architectural Conservation Areas (ACAs). An ACA is a place, area or group of structures or townscape which is of special architectural, historical, archaeological, artistic, cultural, scientific, social or technical interest or value, or contributes to the appreciation of protected structures, whose character it is an objective to preserve in a development plan. The ACA designation requires that planning permission must be obtained before significant works can be carried out to the exterior of a structure in the ACA which might alter the character of the structure or the ACA.

Entries from to the Records of Protected Structures and ACAs are identified in the relevant local authority Development Plan and at www.myplan.ie.

4.9.2.3 National Inventory of Architectural Heritage

The National Inventory of Architectural Heritage (NIAH) is a State initiative under the administration of the Department of Arts, Heritage and the Gaeltacht and was established on a statutory basis under the provisions of the Architectural Heritage (National Inventory) and Historic Monuments (Miscellaneous Provisions) Act 1999.

The purpose of the NIAH is to identify, record, and evaluate the post-1700 architectural heritage of Ireland, uniformly and consistently as an aid in the protection and conservation of the built heritage. NIAH surveys provide the basis for the recommendations of the Minister for the Environment, Heritage and Local Government to the local authorities for the inclusion of particular structures in their Record of Protected Structures (RPS).

protection extends to them just as if they were still within the curtilage of the Protected Structure.

4.9.3 Regional Spatial Assessment of Cultural Heritage

A regional spatial assessment of cultural heritage (prepared as part of this SEA) is provided at Figure 4.11 and Table 4.2.

This very high-level assessment identified two types of zones with regionally similar areas of cultural heritage; Zones B and D — which dominantly comprise the working landscapes and largely settled coastal plains of Sligo, Clare and North Kerry. These contain complexes of monuments and large and protected heritage landscapes - in contexts of working landscapes and extensive areas of settlement —that have occupied in most major prehistoric and historic periods. Zones A, C and E which dominantly consist of peninsular environments of lithic monuments in slow changing open landscapes.

At a very general level, the coastal plains are more robust landscapes with a higher capacity for new developments and uses to be readily absorbed by existing settlements and infrastructure – which is more widespread in these areas.

By contrast the cultural heritage in the peninsular environments is significantly more sensitive to change with correspondingly little capacity to absorb new development outside the immediate environs of the limited number and extent of areas of existing settlement and infrastructure.

The Assessment notes that no significant adverse residual effects are likely at a regional level if uses and developments conform with existing regulatory requirements and Fáilte Ireland Guidelines.

4.9.4 Existing Problems

The context of archaeological and architectural heritage has changed over time across the country however no existing conflicts with legislative objectives governing archaeological and architectural heritage have been identified.

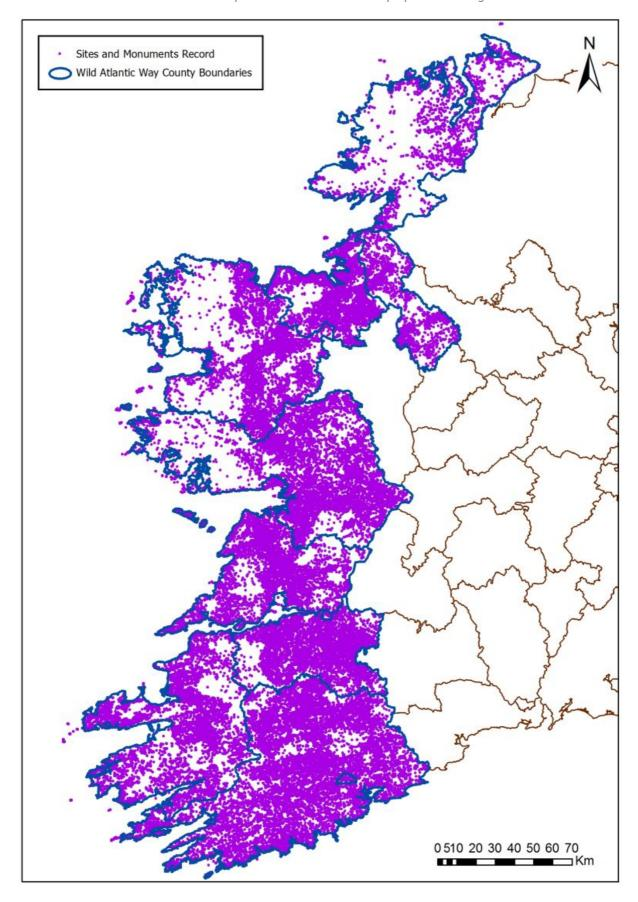
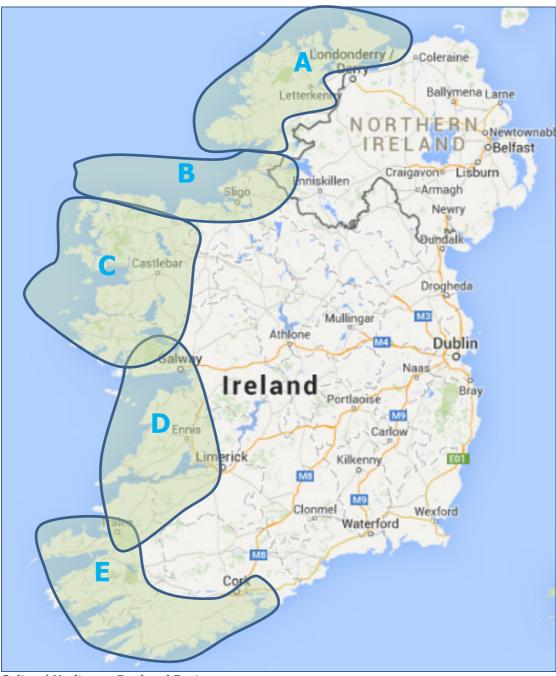


Figure 4.10 Entries to the Record of Monuments and Places

Source: National Monuments Service



Cultural Heritage - Regional Features

Zone Characteristic Features

- A. Iron Age, Early Christian, Medieval, Irish Language, Music
- B. Megalithic, Early Christian, Medieval, Music
- **C.** Early Christian, Medieval, Irish Language, Music
- **D.** Megalithic, Iron Age, Early Christian, Medieval, 18th Century, Music
- E. Megalithic, Iron Age, Early Christian, Irish Language, Music

Figure 4.11 Cultural Heritage Regional Zones

	Regional Cultural Heritage Assessment				
Zone	Character	Sensitivity	WAW Effects	Mitigation	
A	Donegal Peninsular Lithic Monuments in slow changing open landscapes with scattered settlements.	Generally high sensitivity to development outside of established settlements and existing road network.	Developments or use of an inappropriate scale or intensity – even of a small scale – can have disproportionately extensive effects.	None required if use and development conform with existing regulatory requirements and FI Guidelines	
В	Sligo Coastal Plain Complex of monuments and large and protected heritage landscapes in contexts of working landscapes and extensive areas of settlement - that have been occupied in most major prehistoric and historic periods	Generally robust with locally high sensitivity – especially Neolithic landscapes south of Sligo	Developments within working landscapes will have little discernible effect — care required in the vicinity of individual sites.	None required if use and development conform with existing regulatory requirements and FI Guidelines	
С	Mayo/Galway Peninsular Lithic Monuments in slow changing open landscapes	Generally high sensitivity to development outside of established settlements and existing road network	Developments or use of an inappropriate scale or intensity – even of a small scale – can have disproportionately extensive effects.	None required if use and development conform with existing regulatory requirements and FI Guidelines	
D	Clare / North Kerry Coastal Plain Complex of monuments and large and protected heritage landscapes in contexts of working landscapes and extensive areas of settlement - that have been occupied in most major prehistoric and historic periods	Generally robust with locally high sensitivity especially Neolithic landscapes of the Burren	Developments within working landscapes will have little discernible effect – care required in the vicinity of individual sites.	None required if use and development conform with existing regulatory requirements and FI Guidelines	
E	South Kerry/ West Cork Peninsular Lithic Monuments in slow changing open landscapes	Generally high sensitivity to development outside of established settlements and existing road network	Developments or use of an inappropriate scale or intensity – even of a small scale – can have disproportionately extensive effects.	None required if use and development conform with existing regulatory requirements and FI Guidelines	

Table 4.2 Regional Assessment of Cultural Heritage

4.10 Landscape

Landscapes are areas which are perceived by people and are made up of a number of layers: landform, which results from geological and geomorphological history; landcover, which includes vegetation, water, human settlements, and; human values which are a result of historical, cultural, religious and other understandings and interactions with landform and landcover.

There are a variety of county and local level designations which are afforded degrees of protection under the plans of local authorities. In Ireland, the importance of landscape and visual amenity and the role of its protection are recognised in the Planning and Development Act 2000 as amended, which requires that Development Plans include objectives for the preservation of the landscape, views and the amenities of places and features of natural beauty.

Landscape designations and associated plan content (such as policies and objectives) can include the following:

Landscape character areas

Landscape character areas are defined by professional judgement relating to the physical elements which make up the landscape of an area i.e. landform, land cover and visual units.

• Landscape value areas

Landscape values can be derived by consideration of environmental and cultural benefits such as visual beauty, ecology, archaeology, social history, religious sites and mythology.

• Landscape sensitivity areas

Landscape sensitivity is a measure of the ability of the landscape to accommodate change or intervention without suffering unacceptable effects to its character and values. Landscape sensitivity can be derived from a combination of landscape values and landscape character.

Areas of high amenity

Areas of high amenity can consist of landscapes of higher value where inappropriate development could contribute towards the degradation of value of these areas. These areas often accommodate recreational uses and activity.

Views and prospects/routes

There are many sites, areas and vantage points from which views of natural or man-made landscape components can be experienced. When a view can be experienced over a distance of linear infrastructure, this is often referred to as a prospect.

The above designations, which vary from local authority to local authority and change over time, should be taken into account by lower tier planning and environmental assessments as this is undertaken.

4.10.1 Regional Spatial Assessment of Landscape

A regional spatial assessment of landscape (prepared as part of this SEA) is provided at Figure 4.12 and Table 4.3. This regional spatial assessment has been informed by the landscape of the Atlantic coastline and surrounds. Landscape components which have been considered include landform, landcover and human values (see Section 4.10 above).

The regional assessment, which is a very highlevel assessment, identified two types of zones with regionally similar areas of landscape; Zones B and D – which dominantly comprise the working landscapes and largely settled coastal plains of Sligo, Clare and North Kerry. These contain complexes of monuments and large and protected heritage landscapes – in contexts of working landscapes and extensive areas of settlement - that have occupied in most major prehistoric and historic periods. Zones A, C and E which dominantly consist of peninsular landscapes comprising coastal communities within a larger landscape of very rugged bogs and uplands contain extensive areas of designated landscapes and protected views.

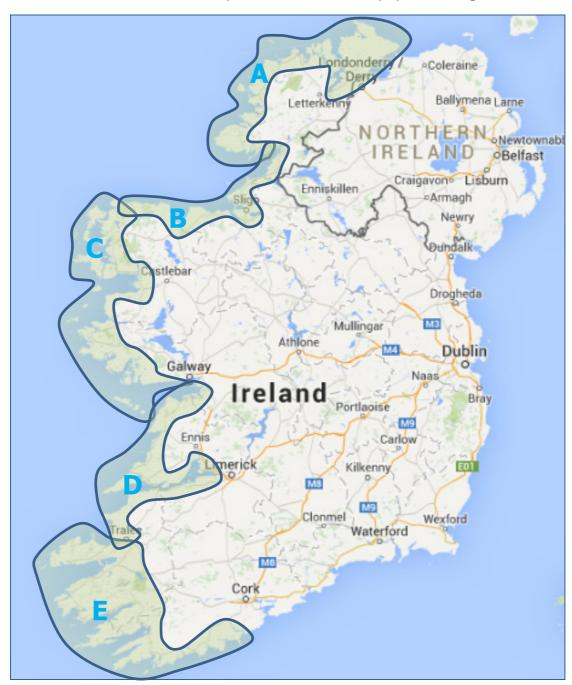
At a very general level, the coastal plains are more robust landscapes with a higher capacity for new developments and uses to be readily absorbed by existing settlements and infrastructure – which is more widespread in these areas.

By contrast the landscapes of the peninsular environments is significantly more sensitive to change with correspondingly little capacity to absorb new development outside the immediate environs of the limited number and extent of areas of existing settlement and infrastructure.

The Assessment notes that no significant adverse residual effects are likely at a regional level if uses and developments conform with existing regulatory requirements and Fáilte Ireland Guidelines.

4.10.2 Existing Problems

New developments have resulted in changes to the visual appearance of landscapes across the country however legislative objectives governing landscape and visual appearance were not identified as being conflicted with.



Landscape

Zone Characteristic Features

- **A.** Coastal communities often dense within a larger landscape of very rugged bogs and uplands and islands
- **B.** Well-spaced coastal settlements and farming areas with nearby rugged uplands
- C. Scattered small communities concentrated between a complex coastlines and islands and extensive empty interiors of bogs and mountains
- D. Settled mature agricultural communities with large towns interspersed with singular landscape features.
- **E.** Very scattered coastal communities within a larger landscape of very rugged bogs, uplands islands and rocky peninsulas

Figure 4.12 Landscape Regional Zones

	Regional Landscape Assessment			
Zone	Character	Sensitivity	WAW Effects	Mitigation
A	Donegal Peninsular Coastal communities – often dense – within a larger landscape of very rugged bogs and uplands. Extensive areas of designated landscapes and protected views.	Generally high sensitivity to new development Sensitivity is highest outside of established settlements and existing road network.	Developments or use of an inappropriate scale or intensity – even of a small scale – can have disproportionately extensive effects.	None required if use and development conform with existing regulatory requirements and FI Guidelines
В	Sligo/North Mayo Coastal Plain Well-spaced coastal settlements and farming areas – with nearby rugged uplands. Extensive areas of designated landscapes and protected views.	Generally robust with locally high sensitivity – some areas of nationally significant iconic landscapes [e.g. Ben Bulben]	Developments within working landscapes will have little discernible effect – extreme care required in the vicinity of nationally significant iconic landscapes	None required if use and development conform with existing regulatory requirements and FI Guidelines
С	Mayo/Galway Peninsular Scattered small communities concentrated between a complex coastlines and extensive empty interiors of bogs and mountains. Extensive areas of designated landscapes and protected views	Generally high sensitivity to new development Sensitivity is highest outside of established settlements and existing road network.	Developments or use of an inappropriate scale or intensity – even of a small scale – can have disproportionately extensive effects.	None required if use and development conform with existing regulatory requirements and FI Guidelines
D	Clare / North Kerry Coastal Plain Settled mature agricultural communities with large towns interspersed with singular landscape features. Extensive areas of designated landscapes and protected views	Generally robust with locally high sensitivity – some areas of nationally significant iconic landscapes [e.g. Burren and Cliffs of Moher]	Developments within working landscapes will have little discernible effect – extreme care required in the vicinity of nationally significant iconic landscapes	None required if use and development conform with existing regulatory requirements and FI Guidelines
E	South Kerry/ West Cork Peninsular Very scattered coastal communities within a larger landscape of very rugged bogs, uplands and rocky peninsulas Extensive areas of designated landscapes and protected views	Generally high sensitivity to new development. Sensitivity is highest outside of established settlements and existing road network.	Developments or use of an inappropriate scale or intensity – even of a small scale – can have disproportionately extensive effects.	None required if use and development conform with existing regulatory requirements and FI Guidelines

Table 4.3 Regional Assessment of Landscape

Section 5 Strategic Environmental Objectives

5.1 Introduction

Strategic Environmental Objectives (SEOs) are methodological measures developed from policies which generally govern environmental protection objectives established at international, Community or Member State level e.g. the environmental protection objectives of various European Directives which have been transposed into Irish law and which are required to be implemented.

The SEOs are set out under a range of topics and are used as standards against which the provisions of the Programme and the alternatives are evaluated in order to help identify which provisions would be likely to result in significant environmental effects and where such effects would be likely to occur, if - in the case of adverse effects - unmitigated.

The SEOs are linked to indicators which can facilitate monitoring the environmental effects of the Programme as well identifying targets which the Programme can help work towards. Monitoring is an ongoing process and the targets and indicators will be further refined when the findings of the Monitoring Strategy for Operational Programme Signature Discovery Points emerge. This Strategy is summarised in Section 10 and included as an Appendix to the Operational Programme.

Note that other legislation, plans, programmes, etc. which are not listed above and which have been taken into account include those which are detailed throughout this report including at Sections 2.6, Section 4 and Section 9.

5.2 Biodiversity, Flora and Fauna

5.2.1 Habitats Directive 1992

The European Council Directive on the Conservation of natural habitats and of wild fauna and flora (92/43/EEC), referred to as the Habitats Directive, aims to ensure the conservation of certain natural habitats and species which are at favourable conservation status.

Special Areas of Conservation (SACs) are designated and protected under the Habitats Directive 1992 (92/43/EEC) due to their conservation value for habitats and species of importance in the European Union.

The Habitats Directive establishes Natura 2000, a network of protected areas throughout the EU. SACs together with Special Protection Areas (SPAs) - which are designated under the 1979 Birds Directive - make up the Natura 2000 network of protected sites.

Article 6 of the Habitats Directive provides for the need to undertake Appropriate Assessments of plans or projects which have the potential to impacts upon Natura 2000 sites.

Article 10 of the Habitats Directive recognises the importance of ecological networks as corridors and stepping stones for wildlife, including for migration, dispersal and genetic exchange of species of flora and fauna. The Directive requires that ecological connectivity and areas of ecological value outside the network of designated ecological sites are maintained, and it recognises the need for the management of these areas through land use planning and development policies.

In Ireland, the habitats and species occurring in both SACs and SPAs are protected from effects of development occurring outside their boundaries under Section 18 "Prohibition of works on lands outside a European site" of the European Communities (Natural Habitats) Regulations 1997. The Regulations require that where a development is proposed to be carried out, on any land that is not within a protected site and is liable to have an adverse impact on the protected site in question, including direct, cumulative and indirect impacts, an Appropriate Assessment is required.

The integration of the requirements of Article 6 of the Habitats Directive into the Planning and Development Act 2000 as amended and the European Communities (Birds and Natural Habitats) Regulations 2011 puts the requirement for Appropriate Assessment into context for both projects and plans.

5.2.2 Birds Directive 1979

The 1979 European Council Directive on the Conservation of Wild Birds (79/409/EEC), referred to as the Birds Directive, - as well as its amending acts - seeks to protect, manage and regulate all bird species naturally living in the wild within the European territory of the Member States, including the eggs of these birds, their nests and their habitats; and to regulate the exploitation of these species.

The Directive places great emphasis on the protection of habitats for endangered as well as migratory species, especially through the establishment of a coherent network of SPAs.

SPAs are protected under the Directive and have been designated in Ireland by the Department of Arts, Heritage and the Gaeltacht due to their conservation value for birds of importance in the European Union.

The Annexes to the Birds Directive have been adapted on a number of occasions in response to scientific and technical progress and to the successive enlargements of the European Union. Directive of 30 November 2009 on the conservation of wild birds (2009/147/EC) (contains the most up to date annexes).

5.2.3 European Communities (Birds and Natural Habitats) Regulations 2011

The European Communities (Birds and Natural Habitats) Regulations 2011 consolidate the European Communities (Natural Habitats) Regulations 1997 to 2005 and the European Communities (Birds and Natural Habitats) (Control of Recreational Activities) Regulations 2010, as well as addressing transposition failures identified in the CJEU iudgements.

The Regulations have been prepared to address several judgments of the Court of Justice of the European Union (CJEU) against Ireland, notably cases C-418/04 and C-183/05, in respect of failure to transpose elements of the Birds Directive and the Habitats Directive into Irish law.

5.2.4 UN Convention on Biological Diversity 1992

The United Nations Convention on Biological Diversity 1992 requires the promotion of the conservation and sustainable use of biodiversity.

5.2.5 National Biodiversity Plan 2011

The preparation and implementation of Ireland's 2^{nd} National Biodiversity Plan 2011^{44} 'Actions for Biodiversity 2011-2016' complies with an obligation under the UN Convention on Biological Diversity. The Plan has been developed in line with the EU and International Biodiversity strategies and policies.

The measures Ireland will take are presented as 102 actions under a series of 7 Strategic Objectives. Some of the actions within the plan are continuing elements of existing work and many are requirements under existing EU The objectives Directives. cover conservation of biodiversity in the wider countryside and in the marine environment, both within and outside protected areas; the mainstreaming of biodiversity across the decision making process in the State; the strengthening of the knowledge base on biodiversity; increasing public awareness and participation; and Ireland's contribution to international biodiversity issues, including North South co-ordination on issues of common interest.

5.2.6 Wildlife Act 1976 and Wildlife (Amendment) Act 2000

The basic designation for wildlife is the Natural Heritage Area (NHA). They cover nationally important semi-natural and natural habitats, landforms or geomorphological features, wildlife plant and animal species or a diversity of these natural attributes. Under the Wildlife Amendment Act (2000), NHAs are legally protected from damage from the date they are formally proposed for designation. Proposed NHAs (pNHAs) were published on a non-

CAAS for Fáilte Ireland 71

-

⁴⁴ Department of Arts, Heritage, Gaeltacht and the Islands (2002) National Biodiversity Plan Dublin: Government of Ireland

statutory basis in 1995, but have not since been statutorily proposed or designated designation will proceed on a phased basis over the coming years.

The Planning and Development Act 2000 as amended defines a 'wildlife site' as:

- (a) An area proposed as a natural heritage area and the subject of a notice made under section 16(1) of the Wildlife (Amendment) Act 2000,
- (b) An area designated as or proposed to be designated as a natural heritage area by a natural heritage area order made under section 18 of the Wildlife (Amendment) Act 2000,
- (c) A nature reserve established or proposed to be established under an establishment order made under section 15 (amended by section 26 of the Wildlife (Amendment) Act 2000) of the Wildlife Act 1976,
- (d) A nature reserve recognised or proposed to be recognised under a recognition 5 order made under section 16 (amended by section 27 of the Wildlife (Amendment) Act 2000) of the Wildlife Act 1976, or
- (e) A refuge for fauna or flora designated 10 or proposed to be designated under a designation order made under section 17 (amended by section 28 of the Wildlife (Amendment) Act 2000) of the Wildlife Act 1976.

5.2.7 Biodiversity and Heritage Plans

The Biodiversity and Heritage Plans of various local authorities identify areas which are important for biodiversity, threats posed to these areas and targets for the protection of biodiversity.

5.2.8 (Draft) National Peatlands Strategy

The Draft National Peatlands Strategy, prepared by the National Parks and Wildlife Service, will, when finalised, establish principles in relation to Irish peatlands in order to guide Government policy. The Draft Strategy aims to provide a framework for which all of the peatlands within the State can be managed responsibly in order to optimise

their social, environmental and economic contribution.

5.2.9 SEOs, Indicators and Targets

SEO B1:	To ensure compliance with the Habitats and Birds Directives with regard to the protection of Natura 2000 Sites and Annexed habitats and species ⁴⁵
Indicator B1:	Conservation status of habitats and species as assessed under Article 17 of the Habitats Directive
Target B1:	Maintenance of favourable conservation status for all

COLISCI VALIO	ii status	ioi aii
habitats an	d species p	rotected
under	National	and
Internation	al legislatio	n to be
unaffected	by implem	entation
of the Prog	ramme ⁴⁶	

SEO B2:	To ensure compliance with
	Article 10 of the Habitats
	Directive with regard to the
	management of features of
	the landscape which - by
	virtue of their linear and
	continuous structure or their
	function act as stepping
	stones (designated or not) -
	are of major importance for
	wild fauna and flora and
	essential for the migration,
	dispersal and genetic
	exchange of wild species
	•

Indicator B2: Percentage loss of functional connectivity without remediation resulting from development provided for by the Programme

Target B2: No significant ecological networks or parts thereof

 $^{^{\}rm 45}$ 'Annexed habitats and species' refer to those listed under Annex I, II & IV of the EU Habitats Directive and Annex I of the EU Birds Directive.

 $^{^{\}rm 46}$ Except as provided for in Section 6(4) of the Habitats Directive, viz. There must be:

⁽a) No alternative solution available;

⁽b) Imperative reasons of overriding public interest for the programme to proceed; and

⁽c) Adequate compensatory measures in place.

which provide functional connectivity to be lost without remediation resulting from development provided for by the Programme

SEO B3:

To avoid significant impacts on relevant habitats, species, environmental features other sustaining resources in designated sites including Wildlife Sites⁴⁷ and to ensure compliance with the Wildlife Acts 1976-2010 with regard to the protection of listed species

Indicator B3i:

Number of significant impacts on relevant habitats, species, environmental features or other sustaining resources in designated sites including Wildlife Sites resulting from development provided for by the Programme

Target B3i:

Avoid significant impacts on relevant habitats, species, environmental features other sustaining resources in designated sites including Wildlife Sites resulting from development provided for by the Programme

Indicator B3ii: Number of significant impacts on the protection of listed species

Target B3ii:

No significant impacts on the protection of listed species

5.3 **Population and Human** Health

The impact of implementing the Programme on population and human health is influenced by the impacts which the Programme will have upon environmental vectors. Environmental vectors are environmental components, such as air, water or soil, through which contaminants or pollutants, which have the potential to cause harm, can be transported so that they come into contact with human

⁴⁷ The Planning and Development Act 2000 as amended defines a 'wildlife site'. See Section 5.2.6.

beings. Impacts would be influenced by the extent to which new development is accompanied by appropriate infrastructure this relates to SEOs M1 and M2; Impacts upon the quality of water bodies - these relate to SEOs W1 and W2; and the extent of development provided which would affect flood risk - this relates to SEO W3.

Emission limits for discharges to air, soil and water are set with regards to internationally recognised exposure limit values. These are generally set to be many times the safe exposure limit - in order to provide protection. In the event that a plan or programme began to have adverse health effects on surrounding populations it is likely that it would have been identified as being in breach of such emission standards at a very early stage - and long before the manifestation of any adverse health effects in the population.

SEO PHH1:

To protect populations and human health from exposure to incompatible landuses

Indicator HH1: Occurrence (any) of a spatially concentrated deterioration in human health arising from environmental factors resulting from development provided for by the Programme, as identified by the Health Service Executive and Environmental Protection Agency

Target HH1:

No spatial concentrations of health problems arising from environmental factors as a result of implementing the Programme

5.4 Soil

Soil is potentially subject to a series of threats including erosion, decline in organic matter, local and diffuse contamination, sealing, compaction, decline in biodiversity, salinization, floods and landslides.

Given the importance of soil and the need to prevent further soil degradation, the Sixth Environment Action Programme⁴⁸ called for the development of a Thematic Strategy on Soil Protection.

SEO S1: To avoid damage to the

hydrogeological and ecological function of the soil resource

Indicator S1: Soil extent and hydraulic

connectivity

Target S1: To minimise reductions in soil

extent and hydraulic

connectivity

5.5 Water

5.5.1 The Water Framework Directive 2000

Since 2000, Water Management in the EU has been directed by the Water Framework Directive 2000/60/EC (WFD). The WFD has been transposed into Irish legislation by the European Communities (Water Policy) Regulations 2003 (SI No. 722 of 2003). The WFD requires that all member states implement the necessary measures to prevent deterioration of the status of all waters surface, ground, estuarine and coastal - and protect, enhance and restore all waters with the aim of achieving good status by 2015.

5.5.2 Quality Standards for Surface Waters

The European Communities Environmental Objectives (Surface Waters) Regulations 2009 (SI No. 272 of 2009) is the final major piece of legislation needed to support the WFD and gives statutory effect to Directive 2008/105/EC on environmental quality standards in the field

 48 Decision No 1600/2002/EC of the European Parliament and of the Council of 22^{nd} July 2002 laying down the Sixth Community Environment Action Programme (OJ L 242, 10.9.2002, p. 1).

of water policy. The Surface Waters Regulations also give further effect to the WFD, establishing a framework for Community action in the field of water policy and Directive 2006/11/EC on pollution caused by certain dangerous substances discharged into the aquatic environment of the Community.

The Surface Waters Regulations apply to all surface waters - including lakes, rivers, canals, transitional waters, and coastal waters - and provide, inter alia, for:

- The establishment of legally binding quality objectives for all surface waters and environmental quality standards for pollutants;
- The examination and where appropriate, review of existing discharge authorisations by Public Authorities to ensure that the emission limits laid down in authorisations support compliance with the new water quality objectives/standards;
- The classification of surface water bodies by the EPA for the purposes of the Water Framework Directive;
- The establishment of inventories of priority substances by the EPA; and
- The drawing up of pollution reduction plans by coordinating local authorities (in consultation with the EPA) to reduce pollution by priority substances and to cease and/or phase out discharges, emissions or losses of priority hazardous substances.

In order to satisfy the overall WFD objective of 'good status', a surface water body must achieve the requirements of the good ecological⁴⁹ and chemical⁵⁰ status.

The EU's Common Implementation Strategy Guidance Document No. 20 provides guidance on exemptions to the environmental objectives of the WFD.

CAAS for Fáilte Ireland 74

__

⁴⁹ Ecological status comprises: biological quality elements, physiochemical conditions and hyrdomorphological quality elements. The overall ecological status of the water body is determined by the lowest level of status achieved across all quality elements.

⁵⁰ Chemical status assessment is based on compliance with the standards laid down for priority substances by Directive 2008/105/EC on environmental quality standards in the field of water policy (the Surface Waters Regulations give effect to the environmental standards established by this Directive).

5.5.3 Quality Standards and Threshold Values for Ground Water

Detailed provisions to achieve the aims of the WFD for ground water have been presented in a Groundwater Directive (Directive 2006/118/EC on the protection of groundwater against pollution and deterioration).

This Directive sets up environmental objectives of good groundwater quantity and good groundwater quality (chemical status), as well as ensuring a continuity to the 1980 Groundwater Directive (Directive 80/68/EEC on the protection of groundwater against pollution caused by dangerous substances) which is due to be repealed under the WFD by the end of 2013.

Article 3 of the 2006 Directive requires that the assessment of the chemical status of groundwater use both quality standards identified in Annex I of the Directive and threshold values to be set by individual member states.

Groundwater standards quality environmental quality standards expressed as the concentration of a particular pollutant, group of pollutants or indicator of pollution in groundwater, which should not be exceeded in order to protect human health and the environment. Annex I of the Directive sets standards for two pollutants: Nitrates - 50mg/l - and; Active substances in pesticides⁵¹, relevant their metabolites, degradation and reaction products - 0,1 µg/l and $0.5 \mu g/l$ (total⁵²).

Irish groundwater threshold values⁵³ are currently in the process of being set by the EPA.

5.5.4 River Basin Management

For the purpose of implementing the WFD, Ireland has been divided into eight River Basin Districts (RBDs) or areas of land that are drained by a large river or number of rivers and the adjacent estuarine/coastal areas. Within each RBD - for the purpose of assessment, reporting and management water has been divided into groundwater, rivers, lakes, estuarine waters and coastal waters which are in turn divided into specific, clearly defined water bodies. The Operational Programme area covers part of four of the eight WFD RBDs on the island of Ireland: the North Western International RBD: Shannon International RBD; the Western RBD; and the South Western RBD.

River Basin Management Plans have been prepared for each River Basin District which are being implemented in order to help protect and improve all waters. The Management Plans provides specific policies for individual river basins in order to implement the requirements of the WFD.

5.5.5 Bathing Water

The Bathing Water Directive (2006/7/EC) - which entered into force in March 2008 - revises the 1976 Bathing Water Directive with the purpose of: preserving, protecting and improving the quality of the environment and protecting human health by complementing the Water Framework Directive (2000/60/EC). The 2006 Bathing Water Directive is implemented by the Bathing Water Quality Regulations 2008 (SI No. 79) of 2008.

Mandatory and Guide Values are set out for bathing waters in the Directive and transposing Regulations. Mandatory Values are values which must be observed if the bathing area is to be deemed compliant with the Directive. Compliance with Guide Values exceeds guidance with Mandatory Values and can be regarded as quality objectives which bathing sites should endeavour to achieve.

representative monitoring point exceed the thresholds, this will indicate a risk that one or more of the conditions for good groundwater chemical status - with regard to the ability of groundwater to support human uses and with regard to waters used for the abstraction of drinking water - are not being met.

CAAS for Fáilte Ireland 75

-

⁵¹ 'Pesticides' means plant protection products and biocidal products as defined in Article 2 of Directive 91/414/EEC and in Article 2 of Directive 98/8/EC, respectively.

⁵² 'Total' means the sum of all individual pesticides detected and quantified in the monitoring procedure, including their relevant metabolites, degradation and reaction products.

Threshold values are to be established by Member States for all pollutants and indicators of pollution which characterise groundwater bodies classified as being at risk of failing to achieve good groundwater chemical status under the WFD. Threshold values are required to be established in a way that, should the monitoring results at a

5.5.6 Flooding

The OPW commenced a National Catchment Flood Risk Assessment and Management (CFRAM) programme in 2011. CFRAM studies are currently being carried out for all River Basin Districts and predictive, modelled CFRAM flood risk maps were published in draft format in 2015.

5.5.7 SEOs, Indicators and **Targets**

Note that SEOs W1 and W2 also interact with the quality of waters.

SEO W1: To maintain and improve, where possible, the quality and status of surface waters

Indicator W1i: Classification of Overall Status

(comprised of ecological and chemical status) under the European Communities Environmental Objectives (Surface Waters) Regulations 2009 (SI No. 272 of 2009)

Target W1i: Not to cause deterioration in

the status of any surface water or affect the ability of any surface water to achieve

'good status'⁵⁴ by 2015

Indicator W1ii: Mandatory and Guide values

as set by the EU Bathing Water Directive transposing Bathing Water Quality Regulations (SI No. 79

of 2008)

Target W1ii: To achieve - as a minimum -

Mandatory values and, where possible, to achieve Guide values as set by the EU Bathing Water Directive and transposing Bathing Water Quality Regulations (SI No. 79

of 2008)

SEO W2: prevent pollution

contamination of groundwater

Indicator W2: Groundwater Quality

Threshold Standards and Values under Directive

2006/118/EC

Target W2: Not to affect the ability of

> groundwaters to comply with Groundwater Quality Standards and Threshold Values under Directive

2006/118/EC

⁵⁴ Good status as defined by the WFD equates to approximately the following in the current national schemes of classification as set out by the EPA:

Q4 in the biological classification of rivers,

Mesotrophic in the trophic classification of lakes, as set out by the EPA;

Unpolluted status in the Assessment of Trophic Status of Estuaries and Bays in Ireland (ATSEBI).

SEO W3:	To comply as appropriate with the provisions of the <i>Planning</i> <i>System and Flood Risk</i> <i>Management: Guidelines for</i> <i>Planning Authorities</i>
Indicator W3:	Compliance of lower tier assessments and decision making by local authorities with the Flood Risk Management Guidelines
Target W3:	For all lower tier assessments and decision making by local authorities to comply with the Flood Risk Management Guidelines

SEO C1:	To reduce travel related emissions to air and to encourage modal change from car to more sustainable forms of transport
Indicator C1:	Percentage of population using the Wild Atlantic Way travelling by non-mechanical means
Target C1:	To contribute towards an increase in the percentage of the population using the Wild Atlantic Way travelling by non-mechanical means

5.6 Air and Climatic Factors

The impact of implementing the Programme on air quality and climatic factors will be determined by the impacts which the Programme has upon the greenhouse gas emissions arising from transport which relate to SEO C1.

Travel is a source of:

- 1. Noise;
- 2. Air emissions; and
- 4. Energy use (39% of Total Final Energy Consumption in Ireland in 2012 was taken up by transport, the largest take up of any sector)⁵⁵.

In order to protect human health, vegetation and ecosystems, EU Directives set down air quality standards in Ireland and the other Member States for a wide variety of pollutants. These pollutants are generated through fuel combustion, in space heating, traffic, electricity generation and industry and, in sufficient amounts, could affect the well-being of inhabitants. The EU Directives include details regarding how ambient air quality should be monitored, assessed and managed.

The principles to this European approach are set out under the Air Quality Framework Directive 1996 while four daughter Directives lay down limits or thresholds for specific pollutants.

5.7 Material Assets

5.7.1 Existing Infrastructure

Existing roads provide an opportunity to align the Wild Atlantic Way route without requiring new built development.

5.7.2 Waters of Economic Value

Potential interactions with waters of economic value are determined by considering interactions with SEO W1 which relates to the status of surface water, SEO L1 which relates to landscape designations and the SEOs relating to biodiversity.

5.7.3 Water Services Act 2007

Major legislative revisions have been provided for in the Water Services Act 2007 (No. 30 of 2007). The Act incorporates a comprehensive review, update and consolidation of all existing water services legislation, and facilitates the establishment of a comprehensive supervisory regime to ensure compliance with specified performance standards.

5.7.4 Water Services Act 2013

The Water Services Act 2013 provides for the establishment of Irish Water as a subsidiary of Bord Gáis Éireann. The Act provides the Commission for Energy Regulation with a function to advise the Government in relation to the development of policy regarding the regulation of the provision of water services.

CAAS for Fáilte Ireland 77

-

⁵⁵ Sustainable Energy Ireland (2014) *Energy in Ireland* 1990 – 2012

SEO M1:

The Act provides that the Commission may do all things necessary in preparation for the performance of water regulatory functions and that the Commission may undertake the necessary consultations with Bord Gáis Éireann and Irish Water, water services authorities, or any other person.

In the medium-to-long-term Irish Water will produce and implement a series of 6 year Multi-Annual Capital Investment Plans which will synchronise with the 6 year River Basin Management Plan (RBMP) cycles. The 6 year Capital Investment Plans are to be guided by a 25-year Water Services Strategic Plan (WSSP) which is required to focus on how capacity deficits will be addressed and what the primary strategic objectives of Irish Water are to be. The Plan will set strategic objectives taking into account capacity deficits and demographic and economic trends.

5.7.5 Urban Waste Water Treatment Directive 2001

The treatment of waste water is governed by the Urban Waste Water Treatment Directive (91/271/EEC) (amended bν Directive 98/15/EEC) transposed into Irish law by the Urban Waste Water Treatment Regulations 2001 (SI No. 254 of 2001). The Directive aims to protect the environment from the adverse effects of the waste water discharges by ensuring that waste water is appropriately treated before it is discharged to the environment. The Regulations stipulate that sewage treatment facilities are in place in all towns by 2005.

Appropriate treatment is essential in order to meet the requirements of the Water Framework Directive (see Section 5.5.1).

5.7.6 Drinking Water Regulations 2007

The European Communities (Drinking Water) Regulations (No. 2) 2007 require the compliance of water intended for human consumption with 48 parameters.

5.7.7 Waste Management

EU and National policy and can be summarised by the waste hierarchy of prevention, recycling, energy recovery and disposal. Waste management plans for the three waste management regions in Ireland (Southern, Eastern-Midlands and Connacht-Ulster) came into force in 2015.

For new Wild Atlantic Way

5.7.8 SEOs, Indicators and Target

	related development to be served with adequate and appropriate waste water treatment
Indicator M1:	Number of Wild Atlantic Way developments granted permission which can be adequately and appropriately served with waste water treatment, if required
Target M1:	All new Wild Atlantic Way developments granted permission which can be adequately and appropriately served with waste water treatment, if required

SEO M2:	For new development to be
	served with adequate drinking water that is both wholesome and clean

Indicator M2: Number of non-compliances with the 48 parameters identified in the European Communities (Drinking Water) Regulations (No. 2) 2007 which present a potential danger to human health as a result of implementing the Programme

Target M2:

No non-compliances with the 48 parameters identified in the European Communities (Drinking Water) Regulations (No. 2) 2007 which present a potential danger to human health as a result of implementing the Programme

SEO M3:	To reduce waste volumes, minimise waste to landfill and increase recycling and reuse
Indicator M3:	Preparation and implementation of construction and environmental plans
Target M3:	For construction and environmental management plans to be prepared and implemented for relevant projects

SEO M4:	To maximise the use of existing infrastructure
Indicator M4:	Percentage length of the Wild Atlantic Way route aligned to existing infrastructure
Target M4:	To maximise the length of Wild Atlantic Way route developed along existing infrastructure, taking into account other factors such as environmental protection and planning considerations

5.8 Cultural Heritage

5.8.1 Archaeological Heritage

5.8.1.1 Valletta Convention 1992

The European Convention on Protection of the Archaeological Heritage known as the Valletta Convention of 1992. This was ratified by Ireland in 1997 and requires that appropriate consideration be given to archaeological issues at all stages of the planning and development process.

5.8.1.2 National Heritage Plan for Ireland 2002

The core objective of the National Heritage Plan for Ireland 2002⁵⁶ is to protect Ireland's heritage. In this regard the polluter pays and the precautionary principle are operable.

5.8.1.3 National Monuments Acts

Archaeology in Ireland is protected under the National Monuments Acts 1930 to 2004.

Recorded monuments are protected by inclusion on the list and marked on the map which comprises the Record of Monuments and Places (RMP) set out county by county under Section 12 of the National Monuments (Amendment) Act, 1994 by the Archaeological Survey of Ireland. The definition includes Zones of Archaeological Potential in towns and all other monuments of archaeological interest which have so far been identified.

Any works at, or in relation to a recorded monument requires two months' notice to the Department of the Environment, Heritage and Local Government under section 12 of the National Monuments (Amendment) Act, 1994.

Direct impacts on national monuments in State or Local Authority care or subject to a preservation order require the consent of the Minister for the Environment, Heritage and Local Government under Section 14 of the National Monuments Act 1930 as amended by Section 5 of the National Monuments (Amendment) Act 2004.

5.8.2 Architectural Heritage

Records of Protected Structures are legislated for under Section 12 and Section 51 of the Planning and Development Act 2000 as amended and include structures which form part of the architectural heritage and which are of special architectural, historical, archaeological, artistic, cultural, scientific, social or technical interest.

Architectural Conservation Areas (ACAs) are places, areas or groups of structures or townscapes which are of special architectural, historical, archaeological, artistic, cultural, scientific, social or technical interest or value, or contribute to the appreciation of protected structures, whose character it is an objective to preserve in a development plan. The ACA designation requires that planning permission must be obtained before significant works can be carried out to the exterior of a structure in the ACA which might alter the character of the structure or the ACA.

CAAS for Fáilte Ireland 79

_

⁵⁶ Department of Arts, Heritage, Gaeltacht and the Islands (2002) National Heritage Plan for Ireland Dublin: Government of Ireland

5.8.3 **SEO, Indicators and Targets**

SEO CH1:

protect archaeological To heritage including entries to the Record of Monuments and Places and/or their context

Indicator CH1: Percentage of entries to the Record of Monuments and Places - including Zones of Archaeological Potential (and the context of the above within the surrounding landscape where relevant) protected from significant adverse effects arising from development of the Wild Atlantic Way

Target CH1:

Protect entries to the Record of Monuments and Places includina Zones Archaeological Potential (and their context of the above the surrounding within landscape where relevant) significant adverse from effects arising from development of the Wild Atlantic Way

SEO CH2:

To protect architectural heritage including entries to the Records of Protected Structures and Architectural Conservation Areas and their context

Indicator CH2: Percentage of entries to the Records of Protected Structures and Architectural Conservation Areas and their context protected from significant adverse effects arising from development of the Wild Atlantic Way

Target CH2:

Protect entries to the Records of Protected Structures and Architectural Conservation Areas and their context from significant adverse effects arising from development of the Wild Atlantic Way

5.9 Landscape

5.9.1 Planning and **Development Acts**

The Planning and Development Acts, 2000 -2010 requires that a Development Plan shall include objectives relating to '.... landscape, in accordance with relevant policies or objectives for the time being of the Government relating to providing a framework for identification, assessment, protection, management and planning of landscapes and developed having regard to the European Landscape Convention.'

European Landscape 5.9.2 Convention

The European Landscape Convention - also known as the Florence Convention, - promotes the protection, management and planning of European landscapes and organises European co-operation on landscape issues. Convention defines landscape as ' an area, as perceived by people, whose character is the result of the action and interaction of natural and/or human factors'. As a signatory of the Convention there is an obligation on Ireland to prepare a National Landscape Strategy.

5.9.3 **National Landscape** Strategy

The National Landscape Strategy 2015-2025 aims to implement the European Landscape Convention in Ireland by providing for specific measures to promote the protection, management and planning of the landscape.

5.9.4 **Plan Designations**

There are a variety of county and local level designations which are afforded degrees of protection under the plans of local authorities. Such designations include:

- Landscape character areas;
- Landscape value areas;
- Landscape sensitivity areas;
- Areas of high amenity; and
- Views and prospects/routes.

5.9.5 SEO, Indicator and Target

SEO L1:	To avoid conflicts with the
	appropriate protection of
	statutory designations relating
	to the landscape, including
	those included in the land use
	plans of local authorities

Indicator L1: Number of unmitigated conflicts with the appropriate protection of statutory designations relating to the landscape, including those included in the land use plans of local authorities

Target L1: No unmitigated conflicts with the appropriate protection of statutory designations relating to the landscape, including those included in the land use plans of local authorities

Section 6 Description of Alternatives

6.1 Introduction

As per the requirements of the SEA Directive, this SEA considers reasonable alternatives, which are capable of being implemented for the Wild Atlantic Way Operational Programme, taking into account the objectives and the geographical scope of the Programme.

The alternatives are evaluated in Section 7 resulting in the identification of potential effects and informing the development of the Programme. The evaluation of alternatives will inform the decision-making framework for future projects.

6.2 Rational for Alternative Development

As the National Tourism Development Authority, Fáilte Ireland needed to respond to the significant decline in international bednights and revenue in the west of Ireland that had occurred between 2007 and 2010 with a marketing initiative that would help to arrest and eventually begin to reverse this decline.

A wide range of options were open to the Authority and all were considered, as detailed below.

6.3 Alternatives

6.3.1 Option 1: Continuation of Uncoordinated Approach

Option 1 was to continue with a regional approach to tourism development in the west, with each of four regions competing with one another for market share, but all contributing to a large mix of destination brands which have previously struggled for attention in the international marketplace.

In terms of touring routes, over 35 were identified which touched upon the west coast,

but only three of which crossed a county boundary.

Any of the existing brands in the west of Ireland lacked the scale and singularity required to be noticed in overseas markets.

6.3.2 Option 2: Further Growth of Popular Centres

Option 2 was to focus future growth on those centres that are currently popular with visitors and try to grow them further. This option would involve the development of a single attraction of sufficient scale to focus attention on the west coast. Such an attraction would be of a scale similar to that of the recently developed Titanic Visitor Centre in Belfast.

6.3.3 Option 3: Single Overarching Brand Coastal Touring Routes

Option 3 was to have a single, overarching brand for the west of Ireland which would equip it with a greater potential to achieve 'cut-through' in target overseas markets by developing the concept of the Wild Atlantic Way as both a brand and a touring route. Comparator experiences such as the Great Ocean Road (Australia), the Garden Route (South Africa) and the Big Sur (North America) were all examined.

The brand was tested and consumer groups responded very positively to it. In order to deliver on the brand proposition, the route identified had to be a coastal route.

6.3.3.1 Option 3a Greenway Route

As part of this option, the development of a single walking route or greenway (including cycling) was considered. The model for this was the Wales Coast Path which was in development at the time.

6.3.3.2 Option 3b Most Scenic Driving Routes only

Option 3b was considered as part of the route identification process and involved only including those roads that were most scenic or

which had largely unbroken views of the coast. This was the approach taken in identifying the 16 National Touring Routes in Norway.

6.3.3.3 Option 3c Single, Continuous Route

Option 3c was to identify a single, contiguous route along the entire west coast, from Co. Donegal to Co. Cork. It was deemed that this would create the necessary scale and singularity required for a brand that was to be visible in key overseas markets.

It was decided as part of this option to eventually identify and include a number of loops inland off the main spine within the first five years of operation. The reason why this wasn't done immediately was because it was considered that it would result in a dilution of the brand during the formative years if a large portion of the route was in-land as opposed to predominately coastal and, thereby, not directly 'on-brand'.

One of the key considerations in the route identification process, which included collective stakeholder decision-making and consultation, was to ensure that the route to be chosen had to have the capacity to take two-way car, camper van and minibus traffic, while separate sections of the route were identified for coaches, as appropriate. This was to avoid the selection of routes in sensitive areas that would require expansion or renewal works. Where roads along the coast with continuous sea-views were deemed to be too narrow, spurs from a wider road which ended in an existing beach car park or viewing point ('Discovery Point') were identified. This meant that even if the chosen route did not closely follow the coast due to capacity issues, the visitor was never very far at any one time from a view of the Atlantic.

Within Option 3c 'Single, Continuous Route' there are three sub-options for the provision of Discovery Points (viewing points and lay-bys) as follow:

3c (i) No Discovery Points, continuation of uncoordinated tourism projects

The Programme under this alternative does not provide for Discovery Points but allows for the continuation of new, uncoordinated tourism projects along the western seaboard undertaken by a variety of local groups, private landowners and local authorities.

3c (ii) New Discovery Points

The Programme under this alternative provides for a coordinated set of new Discovery Points.

3c (iii) Restriction of new development, Limit in number of Discovery Points

The Programme under this alternative facilitates a restriction of new development and limits the number of Discovery Points. There is an emphasis on re-use and reinforcement of existing infrastructure and there is an application of design guidelines to contribute towards the protection of the environment.

Section 7 Evaluation of Alternatives

7.1 Introduction

This section provides a comparative evaluation of the environmental effects of implementing the alternatives. This determination sought to understand whether each alternative was likely to improve, conflict with or have a neutral interaction with environmental components.

7.2 Methodology

The relevant aspects of the current state of the environment (see Section 4) and the Strategic Environmental Objectives (see Section 5 and Table 7.1) are used in the evaluation of alternatives.

alternatives are evaluated compatibility criteria (see Table 7.2 below) in order to determine how they would be likely to affect the status of the SEOs. The SEOs and the alternatives are arrayed against each other to identify which interactions - if any - would cause effects on specific components of the environment. Where the appraisal identifies a likely conflict with the status of an SEO the relevant SEO code is entered into the conflict column - e.g. B1 which stands for the SEO likely to be affected - in this instance 'to ensure compliance with the Habitats and Birds Directives with regard to the protection of Natura 2000 Sites and Annexed habitats and species⁵⁷'.

The interactions identified are reflective of likely significant environmental effects⁵⁸:

1. Interactions that would be likely to improve the status of a particular SEO would be likely to result in a significant positive effect on the environmental component to which the SEO relates. The extent of positive effects which would be likely to occur varies and there are two 'likely to improve columns' (see Table 7.2).

- 2. Interactions that would potentially conflict with the status of an SEO and would be likely to be mitigated would be likely to result in potential significant negative effects however these effects could be mitigated. The extent to which effects could be mitigated varies and there are three 'likely to be mitigated columns' (see Table 7.2).
- 3. Interactions that would probably conflict with the status of an SEO and would be unlikely to be mitigated would be likely to result in a significant negative effect on the environmental component to which the SEO relates.

The degree to which effects can be determined is limited as the Programme will be implemented through the lower tier environmental assessments and decision making of local authorities. Nonetheless a comparative evaluation of the various alternatives can be provided.

⁵⁷ 'Annexed habitats and species' refer to those listed under Annex I, II & IV of the EU Habitats Directive and Annex I of the EU Birds Directive.

⁵⁸ These effects include secondary, cumulative, synergistic, short, medium and long-term permanent and temporary, positive and negative effects.

Table 7.1 Strategic Environmental Objectives⁶¹

SEO Code	SEO
B1	To ensure compliance with the Habitats and Birds Directives with regard to the protection of Natura 2000 Sites and Annexed habitats and species ⁵⁹
B2	To ensure compliance with Article 10 of the Habitats Directive with regard to the management of features of the landscape which - by virtue of their linear and continuous structure or their function act as stepping stones (designated or not) - are of major importance for wild fauna and flora and essential for the migration, dispersal and genetic exchange of wild species
В3	To avoid significant impacts on relevant habitats, species, environmental features or other sustaining resources in designated sites including Wildlife Sites ⁶⁰ and to ensure compliance with the Wildlife Acts 1976-2010 with regard to the protection of listed species
PHH1	To protect populations and human health from exposure to incompatible landuses
S1	To avoid damage to the hydrogeological and ecological function of the soil resource
W1	To maintain and improve, where possible, the quality and status of surface waters
W2	To prevent pollution and contamination of groundwater
W3	To comply as appropriate with the provisions of the <i>Planning System and Flood Risk Management: Guidelines for Planning Authorities</i>
C1	To reduce travel related emissions to air and to encourage modal change from car to more sustainable forms of transport
M1	For new Wild Atlantic Way related development to be served with adequate and appropriate waste water treatment
M2	For new development to be served with adequate drinking water that is both wholesome and clean
М3	To reduce waste volumes, minimise waste to landfill and increase recycling and reuse
M4	To maximise the use of existing infrastructure
CH1	To protect archaeological heritage including entries to the Record of Monuments and Places and/or their context
CH2	To protect architectural heritage including entries to the Records of Protected Structures and Architectural Conservation Areas and their context
L1	To avoid conflicts with the appropriate protection of statutory designations relating to the landscape, including those included in the land use plans of local authorities

Table 7.2 Criteria for appraising the effect of Alternatives on SEOs

Likely to	Likely to	<u>Least</u>	Potential	Most	Probable	No
<u>Improve</u>	<u>Improve</u>	<u>Potential</u>	<u>Conflict</u>	<u>Potential</u>	Conflict with	<u>significant</u>
status of	status of	Conflict with	with status	Conflict with	status of	interaction
SEOs to a	SEOs to a	status of	of SEOs-	status of	SEOs- unlikely	with status
greater	lesser	SEOs- likely to	likely to be	SEOs- likely to	to be	of SEOs
degree	degree	be mitigated	mitigated	be mitigated	mitigated	

⁵⁹ 'Annexed habitats and species' refer to those listed under Annex I, II & IV of the EU Habitats Directive and Annex I of the EU Birds Directive.

60 The Planning and Development Act 2000 as amended defines a 'wildlife site'. See Section 5.2.6.

61 See Section 5.1 for a description of Strategic Environmental Objectives.

7.3 Cumulative Effects

Cumulative effects are one of the types of effects which have been considered by the assessment of the alternatives. Cumulative effects can be described as the addition of many small impacts to create one larger, more significant, impact.

There are 2 types of potential cumulative effects that have been considered, namely:

- Potential intra-Plan cumulative effects these arise from the interactions between different types of potential environmental effects resulting from a plan, programme, etc. The interrelationships between environmental components that help determine these potential effects are identified on Table 8.4 in Section 8 e.g. interrelationships between: human health and water quality; human health and air quality; human health and flood risk; and ecology and water quality.
- Potential *inter-Plan* cumulative effects these arise when the effects of the implementation of one plan occur in combination with those of other plans, programmes, developments, etc.

Effects that may arise as a result of implementing the Plan have been mitigated to the extent that the only residual adverse effects likely to occur as a result of implementation of the Plan are those which are identified under Section 8.4.

With regard to potential *inter-Plan* cumulative environmental effects, these occur as a result of the combination of: potential environmental effects which are identified by the assessment; and the effects arising from other legislation, plans, programmes or developments arising. Other legislation, plans, programmes or developments arising which have been considered by the assessment of environmental effects include those which are detailed under Sections 2.6, 4 and 5. The types of Plans and Programmes which are most likely to interact with the Operational Programme the most include those relating to land use planning, transport and water services.

Regional, County and Local land use plans undergo SEA in Ireland although there is no SEA for the overarching National Spatial Strategy. An SEA is currently being undertaken on Irish Water's Water Services Plan. Transport policy is currently not the subject of SEA in Ireland. This assessment of the Operational Programme recognises the existence of other SEAs with a view to avoid duplication of assessment, in compliance with the SEA Directive.

Table 7.3 SEA Availability for Selected Policies/Strategies/Plans/Programmes

Policy/Strategy/Plan/Programme	SEA?
National	
National Spatial Strategy for Ireland 2002-2020	No
Smarter Travel – A Sustainable Transport Future – A New Transport Policy for Ireland 2009 – 2020 (2009)	No
Water Services Strategic Plan	No
Regional/County/Local	
Regional Planning Guidelines	Yes
Development Plans and local plans including those for: Donegal, Sligo, Mayo Galway, Clare, Limerick, Kerry and Cork; Northern Ireland Areas Plans (including Derry Area Plan 2011)	Yes
Local Plans	Yes

The SEA undertaken for the Programme has taken account of the need for the implementation of the Operational Programme to comply with all environmental legislation and align with and cumulatively contribute towards – in combination with other users and bodies and their plans etc. – the achievement of the objectives of the regulatory framework for environmental protection and management.

In considering the relationship with legislation and other plans and programmes it is important to note that the Programme will be implemented within areas that have existing plans and programmes for a range of sectors [e.g. water management, land use, energy] at a range of levels [e.g. National, River Basin District, Regional, County and Local] that are already subject to more specific higher and lower tier SEA and AA.

The assessment of the likely *inter-Plan* cumulative environmental effects requires knowledge of the likely effects of all plans/developments under consideration. The assessment is limited in this instance as there has been limited assessment of the likely types of developments provided for by other policies, plans and programmes that could occur in combination with the implementation of the Programme. Potential cumulative/in-combination effects include:

- Potential effects on all environmental components arising from the continued need for new
 tourist related development, such as that relating to accommodation, bars or restaurants.
 This development is planned and permitted through land use plans including Regional,
 County and Local Plans which are required to take into account fluctuating needs, such as
 those that may arise as a result of existing and future numbers of residents and tourists.
 These land use plans are required to undergo SEA and comply with environmental legislation.
- Potential effects on all environmental components including arising from the need to provide adequate and appropriate services and infrastructure, including water services infrastructure. Tourism is one of many sectors which requires and uses infrastructure and services. These are planned and permitted through specific processes which are informed by, inter alia, the needs of land use plans including Regional, County and Local Plans which are required to take into account fluctuating needs, such as those that may arise as a result of existing and future numbers of residents and tourists. These land use plans and plans from other sectors e.g. water services are required to undergo SEA and comply with environmental legislation.
- Contributions towards travel related emissions to air (in combination with plans and programmes from all sectors) as a result of visitors getting to Ireland and the west coast.
- In the longer term, positive effects upon objectives relating to sustainable mobility (cycling and walking), thereby reducing and limiting increases in greenhouse gas emissions, noise emissions and other emissions to air (in combination with plans including the Dublin to Galway Greenway Plan, the Green Infrastructure strategies of various local authorities, Smarter Travel A Sustainable Transport Future A New Transport Policy for Ireland 2009 2020, Ireland's First National Cycle Policy Framework, etc.). Also potential adverse effects with respect to pressures upon ecology of greenways as a result of encouraging walking and cycling along alternative routes (in combination with the aforementioned plans).
- Potential interactions with the Draft Tourism Strategy for Northern Ireland to 2020 and the waymarked Causeway Coastal Route drive between Belfast and Londonderry. These interactions are the same as those detailed for the Selected Alternative for the Programme detailed in this section (including at Table 7.5) and throughout Section 8.
- Potential interactions with projects including the Eurovelo 1 European Cycle route (this runs along existing roads from run from Donegal to Wexford and picks up greenways where they exist. The Borders, Midland and Western Regional Assembly and the National Trails Office are leading the Ireland part of an application for Interreg funding with a few other countries) and the works referred to under Section 8.7.2 of this SEA Environmental Report and Section 3.1 of the WAW Operational Programme document. These interactions are the same as those detailed for the Selected Alternative for the Programme detailed in this section (including at Table 7.5) and throughout Section 8.

As with the other interactions detailed above, the mitigation measures which have been integrated into the Operational Programme (see Section 9) will ensure that no significant adverse residual impacts occur.

7.4 Detailed Evaluation of Alternatives

7.4.1 Effects as a result of Development and Needs External to the Route

Effects as a result of development and needs external to the route taken by tourists along the western sea board arising from implementation of the Programme are influenced by the extent of growth in visitor numbers. Higher growth does not necessarily result in a greater number and extent of potential effects – some of the options have the ability to accommodate growth by spreading it over various locations and away from the traditional summer peak visitor time.

The Programme will comprise one of many factors which could attract visitors to the west coast.

All alternatives would contribute towards travel related emissions to air as a result of visitors getting to Ireland and to the west coast. Although transport policy is currently not the subject of SEA in Ireland, the Monitoring Strategy that is being implemented (see Section 10) will provide information relating to journeys by visitors to Ireland by air – this information will be made available to transport planning and associated environmental assessments. Traffic issues are dealt with by county/regional assessment of land use plans – there are currently no SEA provisions for air, port and rail traffic. Site management is only an SEA issue at site level – traffic management on public roads is a matter for local authorities and Gardaí and its growth is a part of management and planning at county level – which already includes tourism traffic – and is subject to its own assessment.

Each of the alternatives could, in combination with land use plans (which provide for the needs associated with tourism e.g. accommodation, infrastructural capacity) and other sectoral plans (which take account of fluctuations in population due to tourism e.g. plans for water services which are the responsibility of Irish Water) result in various potential adverse effects on all parts of the environment.

With regard to built development, such as that relating to accommodation, bars or restaurants, these are planned and permitted through land use plans including Regional, County and Local Plans which are required to take into account fluctuating needs, such as those that may arise as a result of existing and future numbers of residents and tourists. These land use plans are required to undergo SEA and comply with environmental legislation.

With regard to infrastructure and services, such as those relating to water services, these are planned and permitted through specific processes which are informed by, inter alia, the needs of land use plans including Regional, County and Local Plans which are required to take into account fluctuating needs, such as those that may arise as a result of existing and future numbers of residents and tourists. These land use plans and plans from other sectors are required to undergo SEA and comply with environmental legislation.

7.4.2 Option 1: Continuation of Uncoordinated Approach

This option would involve continued uncoordinated maintenance, repair and development of tourism projects over 35 touring routes.

This option would not contribute towards improvements in environmental management and protection and would be the most likely option whereby significant residual adverse environmental effects would occur.

Works would be undertaken by a variety of local groups, private landowners and local authorities outside of a framework resulting in the proliferation of viewing points and associated developments – potentially including new and improved access roads – along the entirety of the route. Impacts and mitigation along the western seaboard would not be considered as a whole, only on a case by case basis where works are part of formal consenting procedures.

There would be little or no management of visitors:

- At a macro spatial level in terms of what sections of the western seaboard could accommodate increases in visitors;
- At a micro spatial level in terms of what areas adjacent to viewing points, lay-bys etc. should be avoided; and
- In terms of time; it is likely that the summer peak would be accentuated.

This lack of coherent planning and management would have the potential to contribute towards increasing stresses on sensitive environments (including ecology, water resources, landscapes and cultural heritage) and infrastructure.

In addition to the above, Fáilte Ireland considered that pursuing this option would not result in a sufficient disruption of the downward trend in overseas bed nights and revenue that was the case at the time. It was this 'status quo' option that had been in force when the decline occurred so there is no evidence to suggest that it would have the ability to arrest or reverse the decline.

7.4.3 Option 2: Further Growth of Popular Centres

This option would: focus growth currently popular centres with the objective of making them more popular; and involve the development of a single attraction of sufficient scale to focus attention on the west coast.

The Programme for this option would theoretically present an opportunity to contribute towards improvements in environmental management and protection; however this opportunity would be severely constrained by the main objective of the Programme, focusing visitors into currently popular locations. It is unlikely that real improvements in environmental management and protection would be achieved.

Visitors would be directed to the most popular locations along the most popular sections of the western seaboard. This would lead to the need to develop clusters of new viewing points and associated developments – potentially including new and improved access roads. The construction of these new developments would present potential adverse environmental effects which would be concentrated in the most popular locations. Significant increases in pressure upon sensitive environments (including ecology, water resources, landscapes and cultural heritage) and increases in demand on infrastructure could lead to direct, indirect and cumulative environmental effects in these locations.

The Programme could mitigate impacts by managing visitors across the tourist season so that growth is sought in times outside of the summer peak; the extent to which this would be successful is uncertain due to the focus on a small number of already popular locations as well as a single attraction of sufficient scale to focus attention on the west coast.

In addition to the above, Fáilte Ireland considered such an approach would not provide a solution for the entire western seaboard and would not have the ability to sufficiently disrupt the geographical seasonal inequities that currently exist along the west coast. It was also considered that it would be more appropriate as part of a tourism development strategy for a large urban centre, as the Titanic Visitor Centre was for Belfast.

7.4.4 Option 3: Single Overarching Brand - Coastal Touring Routes

Options 3a, 3b and 3c provide for a single, overarching brand for the west of Ireland comprising a touring route.

7.4.4.1 Option 3a: Greenway Route

By providing for the development of a single walking route or greenway (including cycling), this route would contribute towards increases in sustainable mobility and reductions in travel related emissions to air.

The Programme for this option would present an opportunity to contribute towards improvements in environmental management and protection by allowing for both: the management of visitors at a macro spatial level (in terms of what sections of the western seaboard could accommodate increases in visitors); and the management of visitors at a micro spatial level (in terms of what areas adjacent to viewing points, lay-bys etc. should be avoided). This option would also allow for the management of visitors across the tourist season so that growth could be sought in times outside of the summer peak. There would be potential for success in this regard due to the wide extent of the route.

The above management of visitors would have the potential to both: contribute towards the protection of sensitive environments (including ecology, water resources, landscapes and cultural heritage) by minimising potential stresses; and avoid increases in infrastructural demand during the summer peak season.

The development of pathways and cycleways under this option would result in potential adverse environmental effects with respect to various environmental components (including ecology, soil, cultural heritage, water resources and landscape); careful route selection and legislative compliance would be required in order to ensure that effects are mitigated. Under this option existing and planned walkways and greenways of local authorities could be integrated into the route.

In addition to the above, Fáilte Ireland identified that this option would constitute a significant level of new development in terms of cycleways and, therefore, presented a barrier to the launch of the brand in 2014 (on-road cycling routes would not satisfy the needs or expectations of Ireland's core overseas markets). Other issues identified included land ownership and the possible requirement to seek planning permission, neither of which were insurmountable in principal, but not within the timescale allowed. It is noted that the Operational Programme supports improvements by local authorities to the existing level of infrastructure and facilities for walking, cycling and water-based activities along the Wild Atlantic Way.

Once it was decided that the first manifestation of the Wild Atlantic Way brand would be a branding of the existing roads along the west coast from County Donegal to County Cork, a further two suboptions (3b and 3c) were considered.

7.4.4.2 Option 3b: Most Scenic Driving Routes only

By only including roads that are most scenic or which have largely unbroken views of the coast this option would contribute towards the intensification of visitors in already popular areas.

The Programme for this option would present an opportunity to contribute towards improvements in environmental management and protection; however this opportunity would be constrained to some degree by focusing visitors into already popular areas where the roads are most scenic or have unbroken coastal views. Some management of visitors would be possible at a macro spatial level (in terms of what areas and roads could accommodate increases in visitors) and at a micro spatial level (in terms of what areas adjacent to viewing points, lay-bys etc. should be avoided). This option would allow for some management of visitors across the tourist season so that growth could be sought in times outside of the summer peak.

The above management of visitors would have the potential to both: contribute towards the protection of sensitive environments (including ecology, water resources, landscapes and cultural heritage) by reducing potential stresses in some areas; and reduce increases in infrastructural demand during the summer peak season.

Visitors would be directed to roads that are most scenic or which have largely unbroken views of the coast (in already popular areas). This may lead to the need to develop viewing points and associated developments – potentially including new and improved access roads. The construction of these new developments would present potential adverse environmental effects. Focusing growth could result in significant increases in pressure upon sensitive environments (including ecology, water resources, landscapes and cultural heritage) and increases in demand on infrastructure, leading to direct, indirect and cumulative environmental effects in these locations.

In addition to the above, Fáilte Ireland identified that this option might only serve to intensify visitors in already popular areas and might not achieve one of the goals of the initiative, namely to spread visitor bed nights and revenue into areas where there is under-utilised capacity.

7.4.4.3 Option 3c: Single, Continuous Route⁶²

This option maximises the use existing infrastructure as the route would be aligned to existing roads only.

With a route extending along the entire western seaboard (and with the prospect of including a number of loops inland off the main spine within the first five years of operation), the Programme for this option would present an opportunity to contribute towards improvements in environmental management and protection by allowing for both: the management of visitors at a macro spatial level (in terms of what sections of the western seaboard could accommodate increases in visitors); and the management of visitors at a micro spatial level (in terms of what areas adjacent to viewing points, lay-bys etc. should be avoided). This option would also allow for the management of visitors across the tourist season so that growth could be sought in times outside of the summer peak. There would be potential for success in this regard due to the wide extent of the route.

The above management of visitors would have the potential to both: contribute towards the protection of sensitive environments (including ecology, water resources, landscapes and cultural heritage) by minimising potential stresses; and avoid increases in infrastructural demand during the summer peak season.

Road capacity and safety were key criteria for this option: roads for this option had to already have the capacity to take two-way car, camper van and minibus traffic, and separate sections of the route were identified for coaches, as appropriate. By using existing roads for this option which do not need to be upgraded, potential adverse effects would be avoided.

Within Option 3c 'Single, Continuous Route' there are three sub-options for the provision of Discovery Points (viewing points and lay-bys) as follow:

3c (i) No Discovery Points, continuation of uncoordinated tourism projects

The option allows for the continuation of new, uncoordinated tourism projects along the western seaboard undertaken by a variety of local groups, private landowners and local authorities. This would result in the proliferation of viewing points, lay-bys and a variety of associated developments along the entirety of the route.

Impacts and mitigation would not be considered for these projects along the western seaboard as a whole, only on a case by case basis where works are part of formal consenting procedures.

This lack of coherent planning and management would have the potential to:

- Contribute towards increasing stresses on sensitive environments (including ecology, water resources, landscapes and cultural heritage); and
- Reduce the effectiveness of visitor management and associated positive effects on the management and protection of the environment.

CAAS for Fáilte Ireland 91

_

⁶² The delineation of the Wild Atlantic Way Route under this alternative was informed by a Route Identification process, the findings of which were included in a "WAW (Initial) Route Identification Report" (2013, Hogarts on behalf of Fáilte Ireland). Road capacity and safety were key criteria considered in the identification of the Route. The following lists the groups of criteria taken into account in the identification of the route:

^{1.} Accessibility and Capacity of the Route

^{2.} Scenic Quality of the Route

^{3.} Points of Interest along the Route

^{4.} Human Influences

^{5.} Culture

^{6.} Sports and Activities

3c (ii) New Discovery Points

This option facilitates a coordinated set of new Discovery Points along the route.

Impacts and mitigation could be considered along the western seaboard as a whole, through the SEA, as well as at lower tiers of environmental assessment and decision making.

The development of new Discovery Points would have the potential to adversely affect environmental sensitivities such as those relating to ecology, water resources, landscapes and cultural heritage. Such effects could be mitigated through the SEA process.

The coordination would have the potential to maximise the effectiveness of visitor management and associated positive effects on the management and protection of the environment.

3c (iii) Restriction of new development, Limit in number of Discovery Points

This option facilitates a restriction of new development and limits the number of Discovery Points. There is an emphasis on re-use and reinforcement of existing infrastructure and there is an application of design guidelines to contribute towards the protection of the environment.

New works, e.g. reuse and reinforcement, at existing Discovery Points would have the potential to adversely affect environmental sensitivities such as those relating to ecology, water resources, landscapes and cultural heritage. Such effects could be mitigated through the SEA process including the application of design guidelines.

Impacts and mitigation could be considered along the western seaboard as a whole, through the SEA, as well as at lower tiers of environmental assessment and decision making.

The coordination provided for by this option would have the potential to maximise the effectiveness of visitor management and associated positive effects on the management and protection of the environment.

Table 7.4 Strategic Evaluation of Alternatives against SEOs

Option	Likely to Improve status of SEOs to a greater degree	Likely to Improve status of SEOs to a lesser degree	Least Potential Conflict with status of SEOs- likely to be mitigated	Potential Conflict with status of SEOs- likely to be mitigated	Most Potential Conflict with status of SEOs- likely to be mitigated	Probable Conflict with status of SEOs-unlikely to be mitigated	No significant interaction with status of SEOs
1: Continuation of uncoordinated approach				C1	B1 B2 B3 PHH1 S1 W1 W2 W3 M1 M2 M3 M4 CH1 CH2 L1		
2. Further Growth of Popular Centres				B1 B2 B3 PHH1 S1 W1 W2 W3 C1 M1 M2 M3 M4 CH1 CH2 L1			
3: Single Overarching Brand - Coastal Touring	g Routes						
3a: Greenway Route	C1 B1 B2 B3 PHH1 S1 W1 W2 M1 M2 CH1 CH2 L1	M4	C1		B1 B2 B3 PHH1 S1 W1 W2 W3 M1 M2 M3 M4 CH1 CH2 L1		
3b: Most Scenic Driving Routes only	M4	B1 B2 B3 PHH1 S1 W1 W2 M1 M2 CH1 CH2 L1		C1 B1 B2 B3 PHH1 S1 W1 W2 W3 M1 M2 M3 CH1 CH2 L1			
3c: Single, Continuous Route (i) No Discovery Points, continuation of uncoordinated tourism projects	M4	B1 B2 B3 PHH1 S1 W1 W2 M1 M2 CH1 CH2 L1		C1	B1 B2 B3 PHH1 S1 W1 W2 W3 M1 M2 M3 M4 CH1 CH2 L1		
3c: Single, Continuous Route (ii) New Discovery Points	M4 B1 B2 B3 PHH1 S1 W1 W2 M1 M2 CH1 CH2 L1			C1 B1 B2 B3 PHH1 S1 W1 W2 W3 M1 M2 M3 CH1 CH2 L1			
3c: Single, Continuous Route (iii) Restriction of new development, Limit in number of Discovery Points	M4 B1 B2 B3 PHH1 S1 W1 W2 M1 M2 CH1 CH2 L1		B1 B2 B3 PHH1 S1 W1 W2 W3 M1 M2 M3 CH1 CH2 L1	C1			

7.4.5 The Selected Alternative for the Operational Programme

The option selected for the development of the Operational Programme comprises:

3c: Single, Continuous Route

(iii) Restriction of new development, Limit in number of Discovery Points⁶³

This alternative is one of the options which would improve the protection and management of the environment, as well as having the least extent of potential adverse effects.

The effects of implementing the selected alternative are further detailed on Table 7.5 overleaf.

By complying with appropriate mitigation measures - including those which have been integrated into the Operational Programme (see Section 9 of this report) – potentially significant adverse environmental effects which could arise as a result of implementing the Programme would be likely to be avoided, reduced or offset. Residual adverse environmental effects would be non-significant.

A schematic decision tree for the process of arriving at the selected alternative is provided at Figure 7.1.

 $^{^{63}}$ It is noted that the objectives at the core of Option 3a will also be implemented over time – these have been assessed in this section and related provisions have been assessed in Section 8.

Table 7.5 Further Detail on Effects Arising from the Selected Alternative

Environmental	Significant Positive Effect Likely to Occur	Potentially Significant Adverse Effect, If	Residual Non-Significant Adverse Effect
Component Biodiversity	Visitor management strategy will contribute positively to advancing the	unmitigated Arising from both construction (including rouse	Loss of an extent of non protected behitete
and flora and fauna	 Visitor management strategy will contribute positively to advancing the attainment of conservation objectives along and adjacent to the route and existing candidate Discovery Points, thereby benefitting the management of designated sites. Continuation of and further contribution towards the protection of biodiversity and flora and fauna, including ecological connectivity, by: using existing routes, viewing points and lay-bys instead of developing new infrastructure; and contributing towards compliance with environmental legislation by local authorities Providing management material [evidence, monitoring and guidelines] to assist in the implementation of management plans for designated habitats and to assist in achieving the conservation objectives of these relevant management plans for such sites and habitats. 	 Arising from both construction (including reuse and reinforcement of existing viewing points and lay-bys) and operation: loss of/damage to biodiversity in designated sites, ecological connectivity and non-designated habitats; and disturbance to biodiversity and flora and fauna Habitat loss, fragmentation and deterioration, including patch size and edge effects Disturbance and displacement of protected species and coastal squeeze 	Loss of an extent of non-protected habitats arising from the replacement of semi-natural land covers with artificial surfaces
Population and human health	Contribution towards the protection of human health as a result of protection of environmental vectors	 Potential interactions if effects upon environmental vectors such as water are not mitigated 	None
Soil	 Continuation of and further contribution towards the protection of hydrogeological and ecological function of the soil resource by: using existing routes, viewing points and lay-bys instead of developing new infrastructure; and contributing towards compliance with environmental legislation by local authorities 	Adverse impacts on the hydrogeological and ecological function of the soil resource	Loss of an extent of soil function arising from the replacement of semi-natural land covers with artificial surfaces
Water	 Continuation of and further contribution towards the protection of water resources by: using existing routes, viewing points and lay-bys instead of developing new infrastructure; and contributing towards compliance with environmental legislation by local authorities 	 Adverse impacts upon the status of water bodies and entries to the WFD Register of Protected Areas, arising from changes in quality, flow and/or morphology 	Flood related risks remain due to uncertainty with regard to extreme weather events
Air and climatic factors	 None at strategic alternative level however potential improvements in walking and cycling levels in the long-term. 	 Failure to contribute towards sustainable transport and associated impacts (energy usage and emissions to air including noise and greenhouse gases) 	Increases in greenhouse gas emissions however existing and planned walkways and greenways of local authorities could be integrated into the route overtime
Material Assets	 Improvement in use of existing routes, viewing points and lay-bys instead of developing new infrastructure Visitor management allows for growth outside of the summer peak (thereby benefitting the provision of water services). 	 The need to provide adequate and appropriate water services (it is the function of Irish Water to provide for such needs) Increases in waste levels 	Residual wastes to be disposed of in line with higher level waste management policies
Cultural Heritage	 Continuation of and further contribution towards the protection of cultural heritage by: using existing routes, viewing points and lay-bys instead of developing new infrastructure; and contributing towards compliance with environmental legislation by local authorities 	 Potential effects on protected and unknown archaeology and protected architecture arising from construction and operation 	Potential alteration to the context and setting of designated architectural and archaeological heritage however these will occur in compliance with legislation. Potential loss of unknown archaeology however this loss will be mitigated by measures integrated into the Programme
Landscape	 Continuation of and further contribution towards the protection of landscape designations by: using existing routes, viewing points and lay-bys instead of developing new infrastructure; and contributing towards compliance with environmental legislation by local authorities 	 Occurrence of adverse visual impacts and conflicts with the appropriate protection of statutory designations relating to the landscape 	Minimal residual adverse effects

1: Continuation of uncoordinated approach

- Would not contribute towards improvements in environmental management and protection
- · Likely that significant residual adverse environmental effects would occur
- Would not result in a sufficient disruption of the downward trend in overseas bed nights and revenue



2. Further Growth of Popular Centres

- Would not provide a solution for the entire western seaboard
- · Would not have the ability to sufficiently disrupt the geographical seasonal inequities that currently exist



3: Single Overarching Brand - Coastal Touring Routes

- A single, overarching brand for the west of Ireland comprising a touring route was tested by Fáilte Ireland and consumer groups responded very positively to it
- To deliver on the brand proposition, the route identified had to be a coastal route



3a: Greenway Route

- Would constitute a significant level of new development in terms of pathways and, therefore, presented a barrier to the launch of the brand in 2014
- It was decided that the first manifestation of the Wild Atlantic Way brand would be a branding of the existing roads along the west coast from County Donegal to County Cork, a further two sub-options (3b and 3c) were considered



3b: Most Scenic Driving Routes only

 This option might only serve to intensify visitors in already popular areas and might not achieve one of the goals of the initiative, namely to spread visitor bed nights and revenue into areas where there is under-utilised capacity



3c: Single, Continuous Route

- This option would create the necessary scale and singularity required for a brand that was to be visible in key overseas markets
- A number of variations with respect to the delivery of discovery points were considered as part of this alternative



- i. No Discovery Points, continuation of uncoordinated tourism projects
- Uncoordinated tourism projects undertaken by a variety of local groups, private landowners and local authorities Would result in the proliferation of viewing points, lay-bys and a variety of associated developments
- ii. New Discovery Points, under various impact conditions
- Coordinated set of new Discovery Points along the route
- New Discovery Points would have the potential to adversely affect environmental sensitivities
- iii. Restriction of new development, Limit in number of Discovery
- There is an emphasis on re-use and reinforcement of existing infrastructure and there is an application of design guidelines to contribute towards the protection of the environment

Figure 7.1 Decision Tree for Selected Alternative

Section 8 Evaluation of Programme Provisions

8.1 Overall Findings (including Transboundary)

The overall findings are that:

- Fáilte Ireland have integrated all recommendations arising from the SEA and AA processes into the Operational Programme (see Section 9).
- Some Operational Programme provisions would be likely to result in significant positive effects upon environmental management and protection. With a route extending along the entire western seaboard, the Programme facilitates contributions towards improvements in environmental management and protection by allowing for both: the management of visitors at a macro spatial level (in terms of what sections of the western seaboard could accommodate increases in visitors); and the management of visitors at a micro spatial level (in terms of what areas adjacent to viewing points, lay-bys etc. should be avoided). The Programme also facilitates the management of visitors across the tourist season so that growth can be sought in times outside of the summer peak.
- Some provisions would have the potential to result in significant negative environmental effects (these are described below), the magnitude and timing of which cannot be readily determined. The integration of detailed mitigation (including a detailed Monitoring Strategy) into the Operational Programme (see Section 9) means that significant residual adverse environmental effects will not occur (see Section 8.4).
- The scope of the assessment (including description of baseline, the relationship to other plans and programmes and the evaluation of effects) has considered the environment of both Ireland and Northern Ireland. Taking into account the detailed mitigation (including detailed Monitoring Strategy) which has been integrated into the Operational Programme it has been determined that significant residual adverse environmental effects will not occur in either Ireland or Northern Ireland. The type of impacts occurring will be indistinguishable to those occurring as part of the Causeway Coastal Route drive between Belfast and Londonderry. Relevant Plans and Programmes in both Ireland and Northern Ireland are required to comply with environmental legislation including the SEA and Habitats Directives. In order to be permitted, proposals for development in both Ireland and Northern Ireland are required to comply with environmental protection legislation and relevant higher tier Plans and Programmes.

8.2 Methodology

The relevant aspects of the current state of the environment (see Section 4) and the Strategic Environmental Objectives (see Section 5 and Table 8.2) are used in the evaluation of alternatives.

The provisions are evaluated using compatibility criteria (see Table 8.1 below) in order to determine how they would be likely to affect the status of the SEOs. The SEOs and the Operational Programme provisions are arrayed against each other to identify which interactions - if any - would cause effects on specific components of the environment. Where the appraisal identifies a likely conflict with the status of an SEO the relevant SEO code is entered into the conflict column - e.g. B1 which stands for the SEO likely to be affected - in this instance 'to ensure compliance with the Habitats and Birds Directives with regard to the protection of Natura 2000 Sites and Annexed habitats and species⁶⁴'.

CAAS for Fáilte Ireland 97

6

⁶⁴ 'Annexed habitats and species' refer to those listed under Annex I, II & IV of the EU Habitats Directive and Annex I of the EU Birds Directive.

The interactions identified using the compatibility criteria (see Table 8.1) are reflective of likely significant environmental effects⁶⁵:

- 1. Interactions that would be likely to improve the status of a particular SEO would be likely to result in a significant positive effect on the environmental component to which the SEO relates.
- 2. Interactions that would probably conflict with the status of an SEO and would be unlikely to be mitigated would be likely to result in a significant negative effect on the environmental component to which the SEO relates.
- 3. Interactions that would potentially conflict with the status of an SEO and would be likely to be mitigated would be likely to result in potential significant negative effects however these effects will be mitigated by measures which have been integrated into the Operational Programme (see Section 9).

The degree to which effects can be determined is limited as the Programme will be implemented through the lower tier environmental assessments and decision making of local authorities. Details of the project(s) which will emanate from the Programme will allow for a more detailed consideration of environmental effects – including in-combination/cumulative effects – by project level assessments i.e. EIA and AA.

CAAS for Fáilte Ireland 98

_

⁶⁵ These effects include secondary, cumulative, synergistic, short, medium and long-term permanent and temporary, positive and negative effects. For additional specific information on cumulative effects please refer to Section 7.3.

Table 8.1 Criteria for appraising the effect of Programme provisions on SEOs

Likely to Improve status of	Potential Conflict with	Probable Conflict with	No Likely interaction with
SEOs	status of SEOs- likely to be	status of SEOs- unlikely to	status of SEOs
	mitigated	be mitigated	

Table 8.2 Strategic Environmental Objectives⁶⁶

SEO Code	SEO
B1	To ensure compliance with the Habitats and Birds Directives with regard to the protection of Natura 2000 Sites and Annexed habitats and species ⁶⁷
B2	To ensure compliance with Article 10 of the Habitats Directive with regard to the management of features of the landscape which - by virtue of their linear and continuous structure or their function act as stepping stones (designated or not) - are of major importance for wild fauna and flora and essential for the migration, dispersal and genetic exchange of wild species
В3	To avoid significant impacts on relevant habitats, species, environmental features or other sustaining resources in designated sites including Wildlife Sites ⁶⁸ and to ensure compliance with the Wildlife Acts 1976-2010 with regard to the protection of listed species
PHH1	To protect populations and human health from exposure to incompatible landuses
S1	To avoid damage to the hydrogeological and ecological function of the soil resource
W1	To maintain and improve, where possible, the quality and status of surface waters
W2	To prevent pollution and contamination of groundwater
W3	To comply as appropriate with the provisions of the <i>Planning System and Flood Risk Management: Guidelines for Planning Authorities</i>
C1	To reduce travel related emissions to air and to encourage modal change from car to more sustainable forms of transport
M1	For new Wild Atlantic Way related development to be served with adequate and appropriate waste water treatment
M2	For new development to be served with adequate drinking water that is both wholesome and clean
М3	To reduce waste volumes, minimise waste to landfill and increase recycling and reuse
M4	To maximise the use of existing infrastructure
CH1	To protect archaeological heritage including entries to the Record of Monuments and Places and/or their context
CH2	To protect architectural heritage including entries to the Records of Protected Structures and Architectural Conservation Areas and their context
L1	To avoid conflicts with the appropriate protection of statutory designations relating to the landscape, including those included in the land use plans of local authorities

 $^{^{\}rm 66}$ See Section 5.1 for a description of Strategic Environmental Objectives.

^{67 &#}x27;Annexed habitats and species' refer to those listed under Annex I, II & IV of the EU Habitats Directive and Annex I of the EU Birds Directive.

68 The Planning and Development Act 2000 as amended defines a 'wildlife site'. See Section 5.2.6.

8.3 Appropriate Assessment

Stage 2 Appropriate Assessment (AA) has been undertaken alongside the preparation of the Operational Programme. The requirement for AA is provided under the EU Habitats Directive (Directive 1992/43/EEC).

The AA concluded that the Programme will not affect the integrity of the Natura 2000 network⁶⁹.

The preparation of the Programme, SEA and AA has taken place concurrently and the findings of the AA have informed both the Programme and the SEA. All recommendations made by the AA were integrated into the Programme.

8.4 Residual Non-Significant Adverse Effects

Environmental impacts which occur, if any, will be determined by the nature and extent of multiple or individual projects and site specific environmental factors. The potentially significant adverse environmental effects (if unmitigated) arising from implementation of the chosen alternative for the Programme are detailed in Table 7.5 (this table also details the significant positive effects on environmental management and protection which are likely to occur) while further detail for each of the Programme's provisions are provided under Section 8.7 below.

Residual non-significant adverse effects likely to occur - considering the extent of detail provided by the Programme and assuming that all mitigation measures are complied with by local authorities and others - are identified for each of the environmental components on Table 8.3.

Avoidance of significant adverse environmental effects, and associated conflict with SEOs, is dependent upon compliance with the mitigation measures which have emerged through the SEA and AA processes and which have been integrated into the Programme (see Section 9).

Table 8.3 Residual Adverse Effects

Environmental	Residual Non-Significant Adverse Effect
Component	
Biodiversity	Loss of an extent of non-protected habitats arising from the replacement of semi-natural land covers with
and flora and fauna	artificial surfaces
Population and human health	None
Soil	Loss of an extent of soil function arising from the replacement of semi-natural land covers with artificial surfaces
Water	Flood related risks remain due to uncertainty with regard to extreme weather events
Air and climatic factors	Increases in greenhouse gas emissions however existing and planned walkways and greenways of local authorities could be integrated into the route overtime
Material Assets	Residual wastes to be disposed of in line with higher level waste management policies
Cultural Heritage	Potential alteration to the context and setting of designated architectural and archaeological heritage however these will occur in compliance with legislation. Potential loss of unknown archaeology however this loss will be mitigated by measures integrated into the Programme
Landscape	Minimal residual adverse effects

CAAS for Fáilte Ireland

-

⁶⁹ Except as provided for in Section 6(4) of the Habitats Directive, viz. There must be:

⁽a) No alternative solution available;

⁽b) Imperative reasons of overriding public interest for the programme to proceed; and

⁽c) Adequate compensatory measures in place.

8.5 Interrelationship between Environmental Components

The SEA Directive requires the Environmental Report to include information on the likely significant effects on the environment, including on issues such as biodiversity, fauna, flora, population, human health, soil, water, air, climatic factors, material assets, cultural heritage including architectural and archaeological heritage, landscape and the interrelationship between the above factors.

Likely significant effects on environmental components which are identified include those which are interrelated; implementation of the Programme will not affect the interrelationships between these components. The presence of significant interrelationships between environmental components is identified on Table 8.4.

Table 8.4 Presence of Interrelationships between Environmental Components

Component	Biodiversity, flora and fauna	Population and human health	Soil	Water	Air and Climatic factors	Material assets	Cultural heritage	Landscape
Biodiversity, flora and fauna		No	Yes	Yes	Yes	Yes	No	Yes
Population and human health			Yes	Yes	Yes	Yes	No	No
Soil				Yes	No	Yes	No	No
Water					No	Yes	No	No
Air and Climatic factors						Yes	No	No
Material assets							Yes	Yes
Cultural heritage								Yes
Landscape								

8.6 Regional Assessment

This section attempts to provide a holistic evaluation of the overall potential for regional environmental effects.

It has been observed that the evaluation of potential effects relies on existing Strategic Environmental Assessment of Regional, City, Town and Local Area Plans and that these principally address either zoned lands or high-level developmental policy. It is also challenging to adequately assess effects from activities which are highly mobile, which straddles many administrative boundaries – such as tourism – and which take place in both urban and rural areas.

All of these factors give rise to the potential to overlook a consideration of the entire environment which accommodates other unregulated activities – such as agriculture, unstructured and passive recreation, transportation as well as tourism.

To address this issue this section attempts to provide an overview of the environments that contain the Wild Atlantic Way – and its associated effects. The purpose is to identify if there are any general environmental characteristics that are evident and can be more effectively assessed at a regional scale.

Previous sections provided mapped regional summary of the three environmental resources that are most likely to be affected by the Wild Atlantic Way – Cultural Heritage, Natural Heritage and Landscape – in order to establish whether any regional pattern of common characteristics could be determined.

These are combined – see Figure 8.1 – to identify boundaries between five areas of broadly shared characteristics. These areas are examined in turn to determine whether there is existing broad regional capacity to ensure that likely effects can be managed and absorbed.

This mapping indicates that each generalised region is served at the boundary and internally by at least one major gateway town. These all have regionally significant existing capacity in terms of accommodation, tourism facilities and associated water and waste infrastructure. All of these gateways also have transportation capacity of regional and national scaled capacity – including six airports, and 7 intercity rail terminals.



Figure 8.1 Assessment of Regional Assimilative Capacity

8.7 Detailed Evaluation of Operational Programme Provisions

8.7.1 Goals and Outcomes

For an explanation of SEO codes e.g. B1, B2, B3, PHH1, etc. refer to Table 8.2 on page 99.

	Likely to Improve status of SEOs	Probable Conflict with status of SEOs - unlikely to be mitigated	Potential Conflict with status of SEOs-likely to be mitigated	No Likely interaction with status of SEOs
Goals and Outcomes	•			•
 To ensure that the Wild Atlantic Way brand is compelling to our target market segments and that the Wild Atlantic Way itself becomes a world-class visitor experience. An increase in the number of paid bed-nights in the programme area. An increase in the satisfaction ratings among visitors to the Wild Atlantic Way. Growth in the number of overseas visitors engaging with the Wild Atlantic Way on social media platforms. An increase in the levels of awareness of the Wild Atlantic Way among overseas visitors. 	PHH1 S1 W1 W2 M1 M2 CH1 CH2 L1		B1 B2 B3 PHH1 S1 W1 W2 W3 M1 M2 M3 CH1 CH2 L1 C1	

Commentary:

The evaluation against SEOs provided for this visitor-centred Goal and associated Outcomes reflects the evaluation provided for the selected alternative under Section 7 including at Table 7.5. The selected alternative would have the potential to result in adverse environmental effects during both construction (including reuse and reinforcement of existing viewing points and lay-bys) and operation however these would be mitigated by measures which have been integrated into the Operational Programme.

The SEA has informed each stage of the evolution of the Programme and has resulted in a series of evidence-based measures – from conception to mitigation – that will ensure that the implementation of the WAW will lead to better protection during increased use of sensitive environments.

By avoiding the development of new infrastructure and allowing for visitor management in terms of the following, the Programme would be likely to improve the protection and management of environmental components:

- At a macro spatial level in terms of what sections of the western seaboard can accommodate increases in visitors;
- At a micro spatial level in terms of what areas adjacent to viewing points, lav-bys etc. should be avoided; and
- In terms of time; growth can be sought in times outside of the summer peak.

· · · · · · · · · · · · · · · · · · ·		
2. To deliver balanced and sustainable revenue and jobs growth with greater geographic and	M4 B1 B2 B3	B1 B2 B3
seasonal spread.	PHH1 S1 W1	PHH1 S1 W1
2.1 An increase in the average length of stay of visitors to the programme area.	W2 M1 M2	W2 W3 M1 M2
2.2 An increase in revenue from overseas visitors.	CH1 CH2 L1	M3 CH1 CH2
2.3 Greater spread / dispersal of visitors throughout the programme area.		L1 C1
2.4 Season extension into the shoulder and off-neak months		

2.5 An increase in the number of repeat visits by overseas holidaymakers.		
2.6 Growing employment levels within tourism.		
2.7 Growing commercial opportunities as a result of the Wild Atlantic Way.		
2.8 Increase in the number of tourism businesses working collaboratively and developing tourism		
experiences.		

The evaluation against SEOs provided for this industry-centred Goal and associated Outcomes reflects the evaluation provided for the selected alternative under Section 7 including at Table 7.5. The selected alternative would have the potential to result in adverse environmental effects during both construction (including reuse and reinforcement of existing viewing points and lay-bys) and operation however these would be mitigated by measures which have been integrated into the Operational Programme.

The SEA has informed each stage of the evolution of the Programme and has resulted in a series of evidence-based measures – from conception to mitigation – that will ensure that the implementation of the WAW will lead to better protection during increased use of sensitive environments.

By contributing towards the spread of visitors over the season and focusing on the off-peak months these measures would help to minimise potential stresses and avoid increases in infrastructural demand during the summer peak season thereby improving the protection and management of environmental components.

3. To ensure that the Wild Atlantic Way delivers benefits to local communities in the west of Ireland	M4 B1 B2 B3	B1 B2 B3	
and contributes to a better place to live for everyone.	PHH1 S1 W1	PHH1 S1 W1	
3.1 High levels of positive engagement and sense of ownership by local communities with the Wild	W2 M1 M2	W2 W3 M1 M2	
Atlantic Way.	CH1 CH2 L1	M3 CH1 CH2	
3.2 Awareness is raised among communities and visitors of the unique Irish Atlantic heritage,		L1 C1	
culture and wildlife.			

Commentary:

The evaluation against SEOs provided for this community-centred Goal and associated Outcomes reflects the evaluation provided for the selected alternative under Section 7 including at Table 7.5. The selected alternative would have the potential to result in adverse environmental effects during both construction (including reuse and reinforcement of existing viewing points and lay-bys) and operation however these would be mitigated by measures which have been integrated into the Operational Programme.

The SEA has informed each stage of the evolution of the Programme and has resulted in a series of evidence-based measures – from conception to mitigation – that will ensure that the implementation of the WAW will lead to better protection during increased use of sensitive environments.

By avoiding the development of new infrastructure and allowing for visitor management in terms of the following, the Programme would be likely to improve the protection and management of environmental components:

- At a macro spatial level in terms of what sections of the western seaboard can accommodate increases in visitors;
- At a micro spatial level in terms of what areas adjacent to viewing points, lay-bys etc. should be avoided; and
- In terms of time; growth can be sought in times outside of the summer peak.

Raising awareness of environmental assets (including heritage, culture and wildlife) among communities and visitors can serve to modify behaviour towards these assets and assist with their protection and management.

4. To ensure that the implementation of the Wild Atlantic Way Operational Programme facilitates	B1 B2 B3	
the protection, enhancement of the environment of the west of Ireland – as the fundamental asset	PHH1 S1 W1	1
that is the basis of the Wild Atlantic Way – in association with other key stakeholders.	W2 W3 M1 M2	
4.1 The Operational Programme demonstrates full compliance with all relevant requirements arising	M3 M4 C1 CH1	1
from EU and Irish planning and environmental legislation.	CH2 L1	1
4.2 The Wild Atlantic Way facilitates the protection and enhancement of the environment of the		!
West of Ireland, in association with other key stakeholders.		
Commentary:		
This environment-centred Goal and associated Outcomes would only serve to positively impact up	on the protection and management	of all environmental components and
associated SEOs.		

8.7.2 Wild Atlantic Way Route and candidate Discovery Points

	Likely to Improve status of SEOs	Probable Conflict with status of SEOs - unlikely to be mitigated	Potential Conflict with status of SEOs-likely to be mitigated	No Likely interaction with status of SEOs
Objective and Strategy				
Objective Ensure that the visitor management at each of the candidate Discovery Points, candidate Signature Discovery Points and Embarkation Points is contributing to the protection and enhancement of the environment, and based on this, that the visitor experience is optimised through improved interpretation. Ensure that all proposed works are assessed in accordance with the relevant environmental regulations to the satisfaction of the competent authorities/agencies.	W2 W3 M1 M2 M3 C1 CH1			M4
Commentary: This objective would only serve to positively impact upon the protection and management of environmentary: Strategy	mental components	and associated SE	Os.	
Use findings from the Environmental Monitoring to inform Local Authorities, local development groups and community groups, through the publication of a set of guidelines, on the nature and extent of any proposed interventions at candidate Discovery Points and candidate Signature Discovery Points in order to improve visitor management at these sites, where appropriate. The guidelines will be prepared in consultation with the Environmental Authorities. Each Local Authority will be encouraged to adopt appropriate policies and objectives in their Development Plans relating to the goals and objectives contained in this Operational Programme.	PHH1 S1 W1 W2 W3 M1 M2 M3 C1 CH1			M4

This strategy would only serve to positively impact upon the protection and management of environmental components and associated SEOs. The route and the candidate Discovery Points may change if the Monitoring Strategy produces results that show that visitor activity and/or visitor intensification is predicted or observed to result in a negative impact on the environment in particular locations. For this reason, a mid-term review of the route and the candidate Discovery Points has been built into the Operational Programme. Changes that could be made include the de-marketing of candidate Discovery Points, the removal of signage and the temporary or permanent removal of candidate Discovery Points from the route.

Actions

programme.

ACCIONS		
Action 1: By the end of 2017, Fáilte Ireland, in association with relevant partners, will have	M4 B1 B2 B3	B1 B2 B3
undertaken a review of the route of the WAW in order to (a) establish whether any stretches of the	PHH1 S1 W1	PHH1 S1 W1
existing route are causing difficulties for visitors due to the width of the road or other factors, and	W2 M1 M2	W2 W3 M1 M2
(b) consider whether any additional roads should become part of the WAW route as a result of the	CH1 CH2 L1	M3 CH1 CH2
findings of (a). Any proposed change to the route will be subject to public consultation, which will	C1	L1 C1
begin take place during the second half of 2017. The results of the Environmental Monitoring		
Strategy will also inform this process. The original route selection criteria will also apply to the		
identification of any new sections of route.		
Action 2: During the latter half of 2016, Fáilte Ireland, in association with relevant partners, will		
initiate a process to identify suitable loops ⁷⁰ off the WAW, which are intended to become part of the		
overall WAW experience. There are a number of good examples of these that have already been in		
existence for a number of years which are being promoted locally. This process will be informed,		
inter alia, by an analysis of visitor movement patterns throughout the WAW Programme area. The		
identification and establishment of loops off the main spine will also encourage the dispersal of	·	
visitors throughout the wider destinations. These new loops will be informed by consideration of,		
among other things, their likely significant effects, alone and in combination with other plans and		
projects, on European sites, and will be subject to screening for Appropriate Assessment.		
Action 3: Prepare and publish guidelines on good practice for any future visitor management works		
to the candidate Discovery Points and candidate Signature Discovery Points.		
Action 4: Work with the Local Authorities, the National Trails Office, Coillte, the Department of the		
Environment, Community and Local Government, the Department of Transport, Tourism and Sport,		
the Department of Arts, Heritage and the Gaeltacht, and other relevant stakeholders, to improve on		
the existing level of infrastructure and facilities for walking, cycling and water-based activities along		
the Wild Atlantic Way, with a view to having strong offerings for Wild Atlantic Way experiences by		
bike, on foot and on the water.		
Action 5: Promote the existing opportunities for visitors to experience the Wild Atlantic Way by	'	
bike, on foot and on the water in an integrated manner.		
Action 6: Undertake an interpretative programme for candidate Discovery Points and candidate		

CAAS for Fáilte Ireland

Signature Discovery Points to build on the work that is underway as part of the remedial works

⁷⁰ Loop refers to either a) those that become part of/ complement the Wild Atlantic Way and b) those that are visitore experiences worthy of engaging with and located in close proximity to the the Wild Atlantic Way.

Action 7: Work with the ESB in delivering sufficient E-Car charging points to ensure that the Wild		
Atlantic Way can be experienced by electric car by 2020, with sections 'electrified' by the end of		
2016. Charging points would be delivered in built up areas including hotels, towns and villages and		
are not planned for Discovery Points.		

The evaluation against SEOs provided for these actions reflect the evaluation provided for the selected alternative under Section 7 including at Table 7.5. The route (see Action 1 above) and the candidate Discovery Points may change if the Monitoring Strategy produces results that show that visitor activity and/or visitor intensification is predicted or observed to result in a negative impact on the environment in particular locations.

All candidate Discovery Points are existing car parks or laybys – which are located on long-established touring routes. These locations have been subjected to long-term use, management, maintenance and development, both historically, recently and some is ongoing. Such activity is envisaged as continuing onto the future. New intensities, uses or works will continue to be carried out by the relavant local authorities and others - operating within the framework of Fáilte Ireland guidelines - to ensure a consistent approach and standards – as well as compliance with all relevant planning and environmental legislation. Examples of each of these types of recent, ongoing and future management, maintenance and development are as follows:

- Recent and Ongoing management, maintenance and development activities at candidate Discovery Points

 These include remedial works identified and undertaken by local authorities at Discovery Points which aimed to ensure that these sites are presentable for the 2015
 tourist season. These works were confined to the existing car park area of each site. The works included the provision of a single interpretative sign and a single
 branded 'site marker', both within the existing car park. As part of its role as a co-ordinator of these remedial works, Fáilte Ireland set out minimum quality standards
 for the preparation of the remedial works and set out the legal requirements in respect of Appropriate Assessment. The local authorities undertook Appropriate
 Assessment in respect of each site and proceeded with works in accordance with the findings of the assessments.
- Future works to candidate Discovery Points

 Over the term of this Operational Programme, it is intended that Fáilte Ireland will liaise with each of the Local Authorities, and local development groups and community groups as appropriate, in setting out a programme of work which aims to improve visitor management at a number of the candidate Discovery Points. It is likely that a number of the candidate Discovery Points will require no additional works at all. These Local Authorities and others will be the developers of such works as they arise, while Fáilte Ireland will adopt the role of co-ordinator of such works, ensuring that any works will be subject to: (a) adherence to a comprehensive set of guidelines that will be issued in advance by Fáilte Ireland to ensure a consistent approach and standards (including those which have been integrated into Operational Programme); (b) provision of an Appropriate Assessment, where required under the requirements of the Habitats Regulations; and (c) adherence to the provisions of the Planning Regulations and any other relevant environmental regulations. If, during the course of these assessments, the continued use of any existing candidate Discovery Points or new works proposed any candidate Discovery Points are found to result in unacceptable environmental impacts, then those sites will be discontinued as branded candidate Discovery Points. The identification of candidate Discovery Points was done over various iterations and took into account a variety of considerations including those relating to the environment. A number of prospective sites were removed from the candidate list for a variety of reasons including: for not being existing laybys or viewing points; they were not compatible with environmental sensitivities present; and land ownership issues.
- Other Recent, Ongoing or Future works
 Fáilte Ireland is aware of a number of other projects which have recently taken place or are currently being planned at other sites which are either candidate Discovery
 Points, candidate Signature Discovery Points or are adjacent to these locations, or are accessible from the route of the Wild Atlantic Way. These projects are set out in
 the Operational Programme.

With respect to Action 2, the integration of loops - e.g. existing locally promoted drives that have been in existence for years - into the Wild Atlantic Way and associated Operational Programme document, would need to be subject to lower tier environmental assessment where appropriate. Such loops could allow for and encourage the geographical dispersal of visitors which could allow for visitor management at a macro spatial level in terms of what sections of the western seaboard can accommodate increases in visitors at particular points in time.

Guidelines for Local Authorities on good practice for future visitor management works to the candidate Discovery Points and candidate Signature Discovery Points (Action 3) would be likely to positively impact upon the protection and management of environmental components and associated SEOs.

Improving on the existing level of infrastructure and facilities for walking, cycling and water-based activities along the Wild Atlantic Way (see Actions 4 and 5) could benefit efforts to reduce greenhouse emissions to air and associated effects. Proposals to improve walking, cycling and water based infrastructure would have the potential to result in adverse environmental effects however these would be mitigated at lower tiers of decision making and assessment including through compliance with the measures which have been integrated into the Programme.

Delivering sufficient E-Car (Action 7) charging points would benefit efforts to reduce greenhouse emissions to air and associated effects.

Appendix I to this SEA Environmental Report comprises a 'Detailed Assessment of candidate Discovery Points and Embarkment Points'. Spatial coordinates for each point were used to identify potential conflicts with the following databases of environmental sensitivities:

- Candidate Special Areas of Conservation (cSACs) or Special Protection Areas (SPAs) the National Parks and Wildlife Service Map Viewer⁷¹ was used to identify whether cSACs or SPAs occur at or adjacent to the point in question. This record was cross checked with the findings of the Appropriate Assessment to ensure all Natura 2000 sites within a 15km radius are accounted for.
- National Inventory of Architectural Heritage (NIAH)⁷² this dataset was used to identify if any architectural designations occur at the point in question.
- National Monuments Service Record of Monuments and Places⁷³ this dataset was used to identify if any archaeological designations occur at or adjacent to the location the point in question. If a designation occurred in an enclosed field system separate to the site, or across a stream, on rocky cliffs etc., it is considered that they are inaccessible to the general public and will be unaffected.
- Landscape designations the landscape designations of local authorities, including those contained in land use plans, were used to identify if the point in question occurred within an area to which a landscape designation applies such as: landscapes designated as more sensitive or vulnerable or valuable; and designated views and routes/prospects

The overall findings of the evaluation are that:

- All candidate Signature Discovery Points, Discovery Point or Embarkment Points occur at pre-existing lay-bys and viewing points.
- The majority of sites occur at or within 15km of a Natura 2000 site. Detailed project level examination by Local Authorities will contribute towards compliance with be required to ensure protection afforded by the Habitats Directive.

⁷¹ http://webgis.npws.ie/npwsviewer/

⁷² http://webgis.buildingsofireland.ie/niahviewer/

⁷³ http://webgis.archaeology.ie/NationalMonuments/FlexViewer/

- Architectural and archaeological designated occur at or adjacent to some sites.
- The majority of sites are subject to landscape designations under specific land use plans.
- The undertaking of the 'Strategy for Environmental Monitoring' (including Ecological Method Statement and included as an Appendix to the Programme) would benefit all environmental components. This and other mitigation measures are detailed under Section 9 'Mitigation Measures'.

8.7.3 Visitor Management

Objective	Likely to Improve status of SEOs	Probable Conflict with status of SEOs - unlikely to be mitigated	Potential Conflict with status of SEOs- likely to be mitigated	No Likely interaction with status of SEOs
To use seasonal and site-specific visitor management measures to anticipate and avoid increases in environmental loadings due to changing visitor numbers. To influence Local Authorities to take steps to avoid unwanted traffic congestion in local areas.	B1 B2 B3 PHH1 S1 W1 W2 M1 M2 CH1 CH2 L1 C1			M4 W3 M3

Commentary:

Anticipation and avoidance of increases in environmental loadings would benefit the protection and management of various environmental components. The objective is consistent with the other parts of the Programme, allowing for visitor management:

- At a macro spatial level in terms of what sections of the western seaboard can accommodate increases in visitors;
- At a micro spatial level in terms of what areas adjacent to viewing points, lay-bys etc. should be avoided; and
- In terms of time; growth can be sought in times outside of the summer peak.

_	-		-				
		-	•	^	~		
	LI	•	ш	⊏	u	w	,

To target areas where there is under-utilised capacity and encourage greater levels of travel during	M4 B1 B2 B3	B1 B2 B3
the shoulder season by using sales and marketing initiatives.	PHH1 S1 W1	PHH1 S1 W1
To work with Local Authorities to ensure that unsustainable environmental loading (such as traffic	W2 M1 M2	W2 W3 M1 M2
congestion, water loading or habitat pressure) are identified in advance and action taken to avoid	CH1 CH2 L1	M3 CH1 CH2
the issue or reduce its impact locally.	C1	L1 C1
To ensure that visitor activities are managed to avoid and reduce additional pressures at sensitive		
sites.		

Commentary:

Encouraging greater levels of travel, the evaluation provided for this Strategy is generally consistent with that provided for the selected alternative under Section 7 including at Table 7.5. Avoiding or reducing traffic congestion would help to reduce travel related emissions to air. By contributing towards the spread of visitors over the season and focusing on the off-peak months this Strategy would help to minimise potential stresses and avoid increases in infrastructural demand during the summer peak season thereby improving the protection and management of environmental components. The Strategy also provides for the anticipation and avoidance of increases in environmental loadings and site specific visitor management – both of which would benefit the protection and management of environmental components.

Actions		
Action 8: Undertake visitor observation surveys at each of the 15 candidate Signature Discovery Points in 2015, and a selection of other candidate Discovery Points in subsequent years for the period of the Operational Programme, for the purpose of improving visitor management at these sites and to identify any likely environmental impact issues early. Details are set out in Section 4 and in the Environmental Monitoring Strategy which is attached at Appendix 4. Action 9: Undertake regular reviews of car and coach parking requirements, in consultation with the Local Authorities, to ensure the provision of well-managed parking facilities. Action 10: Undertake a review of the current provision of motorhome parking and overnighting facilities along the Wild Atlantic Way and identify priorities for the future improvement of such facilities, informed by good practice internationally, and in association with the Local Authorities. This review will, amongst other things, consider potential effects on European sites in view of their	PHH1 S1 W1 W2 M1 M2 CH1 CH2 L1 C1	B1 B2 B3 PHH1 S1 W1 W2 W3 M1 M2 M3 CH1 CH2 L1 C1
conservation objectives. Action 11: Work with Local Authorities and relevant agencies and organisations to ensure that unsustainable environmental loading [such as traffic congestion, water loading or habitat pressure		
potential] are identified in advance and action taken to avoid these issues or reduce their impacts locally.		

The evaluation provided for these Actions is generally consistent with that provided for the selected alternative under Section 7 including at Table 7.5. Potential conflicts would be presented by the provision and improvement of parking facilities etc. By contributing towards traffic management, reductions in travel related emissions to air would be reduced.

All actions would positively impact upon the protection and management of environmental components and associated SEOs. Monitoring will provide timely prior notification of emerging adverse effects [if any] so that these can be addressed to avoid deterioration of environmental assets. The route and the candidate Discovery Points may change if the Monitoring Strategy produces results that show that visitor activity and/or visitor intensification is predicted or observed to result in a negative impact on the environment in particular locations. For this reason, a mid-term review of the route and the candidate Discovery Points has been built into the Operational Programme. Changes that could be made include the de-marketing of candidate Discovery Points, the removal of signage and the temporary or permanent removal of candidate Discovery Points from the route.

The actions are consistent with the other parts of the Programme, allowing for visitor management:

- At a macro spatial level in terms of what sections of the western seaboard can accommodate increases in visitors;
- At a micro spatial level in terms of what areas adjacent to viewing points, lay-bys etc. should be avoided; and
- In terms of time; growth can be sought in times outside of the summer peak.

8.7.4 Industry – Trade Engagement

	Likely to	Probable	Potential	No Likely
	Improve status	Conflict with	Conflict with	interaction with
	of SEOs	status of SEOs -	status of SEOs-	status of SEOs
	0. 0200	unlikely to be	likely to be	566665 61 5265
		mitigated	mitigated	
Objective		,garca	Jacob	
To help all tourism providers along the WAW with the insights, information and opportunities they	M4 B1 B2 B3		B1 B2 B3	
need to continually improve the experiences for visitors in accordance with the brand promise of	PHH1 S1 W1		PHH1 S1 W1	
the Wild Atlantic Way, and to facilitate the creation of those new experiences. Also to build digital	W2 M1 M2		W2 W3 M1 M2	
and sales capability amongst the industry to help maximise the opportunity presented by the Wild	CH1 CH2 L1		M3 CH1 CH2	
Atlantic Way.			L1 C1	
Commentary:				
This objective will contribute towards the achievement of the overall WAW initiative and the evaluation	an provided is sensi	ctant with that are	vided for the colocte	nd alternative (this
is detailed under Section 7 including at Table 7.5).	און אונע ווג ביו אונע ווג ביון אונע ווג	sıcını wini niat piü	viucu ivi tile selette	u ancinative (UIIS
• ,				
Strategy To equip the industry with moulest insights and competitor set analysis, and to facilitate natural/ing	M4 D1 D2 D2		B1 B2 B3	1
To equip the industry with market insights and competitor set analysis, and to facilitate networking				
between businesses to work together to develop, improve and protect 'Wild Atlantic' tourism			PHH1 S1 W1	
experiences.	W2 M1 M2		W2 W3 M1 M2	
	CH1 CH2 L1		M3 CH1 CH2	
			L1 C1	
Commentary:				
See Commentary provided under the 'Industry – Trade Engagement' Objective above.				
Actions				
Action 12: Organise a series of business networking and innovation events over the period of this	M4 B1 B2 B3		B1 B2 B3	
Operational Programme to:	PHH1 S1 W1		PHH1 S1 W1	
- Share trends, market insights and digital assets;	W2 M1 M2		W2 W3 M1 M2	
- Facilitate businesses in sharing knowledge and expertise, and identifying possible collaboration;	CH1 CH2 L1		M3 CH1 CH2	
- Increase the level of peer-to-peer learning;	C1		L1 C1	
	CI		LICI	
- Identify opportunities to create new and improved Wild Atlantic Way experiences for visitors.				
Action 13: To provide a co-ordinated range of business supports (on and off line) for tourism				
businesses, in association with other business support providers to facilitate innovation and				
improvement in terms of the visitor's experience.				
Action 14: To establish an insights and innovation support programme for experience providers				
along the Wild Atlantic Way.				
Action 15: To help businesses to improve the packaging of experiences and services to contribute				
to a more seamless visitor journey particularly those which bring the landscape, culture and				

activities on the Wild Atlantic Way to life.		
Action 16: To introduce a Brand Charter as part of the Wild Atlantic Way brand. From 2016,		
businesses and providers wishing to use the WAW brand must sign up to this charter which will		
demonstrate a commitment by the businesses to make continual improvements year on year in		
their business with regard to Sustainability and Experience Development. Used in this way the WAW		
brand will, therefore, become more than just a logo and more of a commitment to continually		
deliver the brand values.		

See Commentary provided under the 'Industry – Trade Engagement' Objective above. Also, The introduction of the Sustainability Charter (Action 16) would further contribute towards the protection and management of the environment.

8.7.5 Industry – Sales and Marketing

	Likely to Improve status of SEOs	Probable Conflict with status of SEOs - unlikely to be mitigated	Potential Conflict with status of SEOs-likely to be mitigated	No Likely interaction with status of SEOs
Objective	•			
To add incremental value and increase international revenue for businesses along the Wild Atlantic Way through the identification of new sales opportunities within the key market of North America/Canada, Germany, Great Britain and France.	M4 B1 B2 B3 PHH1 S1 W1 W2 M1 M2 CH1 CH2 L1		B1 B2 B3 PHH1 S1 W1 W2 W3 M1 M2 M3 CH1 CH2	
To increase brand awareness amongst identified target segments in these markets (Great Escapers and Culturally Curious).			L1 C1	
To increase bednights and revenue from overseas visitors; to sustain and grow employment in the tourism sector, and provide new commercial opportunities for tourism businesses. In particular, to achieve a greater distribution of visitors along the west coast in areas where there is currently under-utilised accommodation stock.				

Commentary:

This objective will contribute towards the achievement of the overall WAW initiative and the evaluation provided is consistent with that provided for the selected alternative (this is detailed under Section 7 including at Table 7.5). Visitors coming from key (and secondary) markets would contribute towards travel related emissions to air as a result of getting to Ireland and to the west coast. Although transport policy is currently not the subject of SEA in Ireland, the Monitoring Strategy that is being implemented will provide information relating to journeys by visitors to Ireland.

Focussing on revenue and paid bednights rather than visitors has a number of benefits, with particular regard to the environmental impact of the programme:

• The objective of growing length of stay rather than number of visitors can help to avoid and minimise increases in environmental effects.

Increased length of stay in the context of a touring route can lead to a better geogramacro spatial level in terms of what sections of the western seaboard can accommodate.		
By contributing towards the spread of visitors over the season and focusing on the contributing the summer peak season can be avoided and minimised, thereby improving the	off-peak months, poter	ntial stresses and increases in infrastructural dema
Strategy		
To equip the domestic industry (Sellers) to effectively up sell, and sell more bednights to the source international markets.	M4 B1 B2 B3 PHH1 S1 W1 W2 M1 M2	B1 B2 B3 PHH1 S1 W1 W2 W3 M1 M2
To proactively engage with distribution channels (Buyers) by generating new leads and new niche markets.		M3 CH1 CH2 L1 C1
To create new sales platforms that are focussed on Business to Business sales opportunities.		
Commentary:		
See Commentary provided under the 'Industry – Sales and Marketing' Objective above.		
Actions		
Action 17: Work with Tourism Ireland to ensure the Wild Atlantic Way destination brand is a key		
component of all international marketing communications activity.		
Action 18: Create and curate digital content that activates the Wild Atlantic Way destination brand		
across a range of digital platforms and which will be compelling to the key target consumer		
segments.		
Action 19: Develop a one stop web platform for the Wild Atlantic Way destination brand to		
encourage engagement and interaction with the brand from consumer, trade and communities.		
Action 20: Ensure Wild Atlantic Way social channels are optimised to encourage engagement with		
target consumers (with a specific focus on key international markets).		
Action 21: Equip the domestic industry (Sellers) to effectively up-sell and sell more Wild Atlantic		
Way product and offerings to the source international markets through but not limited to a Sales		
Account Management process.		
Action 22: Engage directly with distribution channels (Buyers) to generate new leads and new niche		
markets (e.g. Luxury, Adventure, Youth, Culture) to work with them to feature the Wild Atlantic		
Way in their programming or to increase their distribution share of programming. Identify the best		
prospects from these.		
Action 23: Establish new sales platforms that are focused on business to business sales		
opportunities (involving pre-qualified participants) and deliver effective sales opportunities.		
Action 24: Target new leads in key markets to increase programming. Action 25: Present new saleable visitor experiences to new and existing intermediaries.		
Action 26: Develop the capability of the trade to design, deliver and cross-sell Wild Atlantic Way		
visitor experiences through insights identified through the Path to Purchase research.		
Action 27: Develop a strategy for regional dispersion along the Wild Atlantic Way to drive additional		
sales where there is under-utilised capacity whilst extending the season through the identification of		
new buyers.		

Action 28: In association with Tourism Ireland, to support media and trade activities from

secondary markets including Southern Europe, The Nordics and Australia and Developing Markets.		
Commentary:		
See Commentary provided under the 'Industry - Sales and Marketing' Objective above.		

8.7.6 Community

	Likely to	Probable	Potential	No Likely
	Improve status	Conflict with	Conflict with	interaction with
	of SEOs	status of SEOs -	status of SEOs-	status of SEOs
		unlikely to be	likely to be	
		mitigated	mitigated	
Objective				
To ensure that local communities feel a sense of ownership of the Wild Atlantic Way, that they	M4 B1 B2 B3		B1 B2 B3	
engage with it, that it benefits them, that they become custodians/advocates for the brand and that	PHH1 S1 W1		PHH1 S1 W1	
it does not result in any negative impacts for them.	W2 M1 M2		W2 W3 M1 M2	
, , , , , , , , , , , , , , , , , , , ,	CH1 CH2 L1		M3 CH1 CH2	
To facilitate local communities in raising awareness about their unique Irish Atlantic culture with			L1 C1	
visitors, in association with the Local Authorities and the Heritage Council.				
Wisitors, in association with the Local Authorities and the Heritage council.				
To ensure that there is a high level of awareness both internationally and domestically about the				
rich heritage and cultural of the Atlantic coast of Ireland.				
Commentary:				
This objective will contribute towards the achievement of the overall WAW initiative and the evaluative is detailed under Section 7 including at Table 7.5). High levels of positive engagement and sense of awareness of environmental assets among communities (and visitors) can serve to modify behaviour	f ownership by local	communities with	the Wild Atlantic Wa	
			neir protection and r	
Strategy		1		
To engage local communities directly and regularly throughout the period of the Operational	M4 B1 B2 B3		B1 B2 B3	
	M4 B1 B2 B3 PHH1 S1 W1			
To engage local communities directly and regularly throughout the period of the Operational			B1 B2 B3	
To engage local communities directly and regularly throughout the period of the Operational Programme to:	PHH1 S1 W1		B1 B2 B3 PHH1 S1 W1	
To engage local communities directly and regularly throughout the period of the Operational Programme to: • involve them in decision-making on initiatives related to the Wild Atlantic Way;	PHH1 S1 W1 W2 M1 M2		B1 B2 B3 PHH1 S1 W1 W2 W3 M1 M2	
To engage local communities directly and regularly throughout the period of the Operational Programme to: • involve them in decision-making on initiatives related to the Wild Atlantic Way; • ensure that any concerns about the impact of the Wild Atlantic Way on local communities	PHH1 S1 W1 W2 M1 M2		B1 B2 B3 PHH1 S1 W1 W2 W3 M1 M2 M3 CH1 CH2	
To engage local communities directly and regularly throughout the period of the Operational Programme to: • involve them in decision-making on initiatives related to the Wild Atlantic Way; • ensure that any concerns about the impact of the Wild Atlantic Way on local communities are highlighted at an early stage;	PHH1 S1 W1 W2 M1 M2		B1 B2 B3 PHH1 S1 W1 W2 W3 M1 M2 M3 CH1 CH2	
To engage local communities directly and regularly throughout the period of the Operational Programme to: • involve them in decision-making on initiatives related to the Wild Atlantic Way; • ensure that any concerns about the impact of the Wild Atlantic Way on local communities are highlighted at an early stage; • gather ideas about improving the experience for visitors; and	PHH1 S1 W1 W2 M1 M2		B1 B2 B3 PHH1 S1 W1 W2 W3 M1 M2 M3 CH1 CH2	
To engage local communities directly and regularly throughout the period of the Operational Programme to: • involve them in decision-making on initiatives related to the Wild Atlantic Way; • ensure that any concerns about the impact of the Wild Atlantic Way on local communities are highlighted at an early stage; • gather ideas about improving the experience for visitors; and • keep local communities informed about any WAW initiatives that may be of benefit to	PHH1 S1 W1 W2 M1 M2		B1 B2 B3 PHH1 S1 W1 W2 W3 M1 M2 M3 CH1 CH2	
To engage local communities directly and regularly throughout the period of the Operational Programme to: • involve them in decision-making on initiatives related to the Wild Atlantic Way; • ensure that any concerns about the impact of the Wild Atlantic Way on local communities are highlighted at an early stage; • gather ideas about improving the experience for visitors; and	PHH1 S1 W1 W2 M1 M2		B1 B2 B3 PHH1 S1 W1 W2 W3 M1 M2 M3 CH1 CH2	
To engage local communities directly and regularly throughout the period of the Operational Programme to: • involve them in decision-making on initiatives related to the Wild Atlantic Way; • ensure that any concerns about the impact of the Wild Atlantic Way on local communities are highlighted at an early stage; • gather ideas about improving the experience for visitors; and • keep local communities informed about any WAW initiatives that may be of benefit to them.	PHH1 S1 W1 W2 M1 M2		B1 B2 B3 PHH1 S1 W1 W2 W3 M1 M2 M3 CH1 CH2	
To engage local communities directly and regularly throughout the period of the Operational Programme to: • involve them in decision-making on initiatives related to the Wild Atlantic Way; • ensure that any concerns about the impact of the Wild Atlantic Way on local communities are highlighted at an early stage; • gather ideas about improving the experience for visitors; and • keep local communities informed about any WAW initiatives that may be of benefit to them. To create and curate content across a range of platforms relating to the heritage and culture of the	PHH1 S1 W1 W2 M1 M2		B1 B2 B3 PHH1 S1 W1 W2 W3 M1 M2 M3 CH1 CH2	
To engage local communities directly and regularly throughout the period of the Operational Programme to: • involve them in decision-making on initiatives related to the Wild Atlantic Way; • ensure that any concerns about the impact of the Wild Atlantic Way on local communities are highlighted at an early stage; • gather ideas about improving the experience for visitors; and • keep local communities informed about any WAW initiatives that may be of benefit to them.	PHH1 S1 W1 W2 M1 M2		B1 B2 B3 PHH1 S1 W1 W2 W3 M1 M2 M3 CH1 CH2	

See Commentary provided under the 'Community' Objective above.

Local interpretation projects would have the potential to result in adverse environmental effects during both construction (including reuse and reinforcement of existing viewing points and lay-bys) and operation however these would be mitigated by measures which have been integrated into the Operational Programme. By encouraging the geographical dispersal of visitors, these initiatives allow visitor management at a macro spatial level in terms of what sections of the western seaboard can accommodate increases in visitors at particular points in time.

These actions would increase awareness of environmental assets among communities (and visitors) and would serve to modify behaviour towards these assets and assist with their protection and management.

Monitoring will provide timely prior notification of emerging adverse effects [if any] so that these can be addressed to avoid deterioration of environmental assets. The route and the candidate Discovery Points may change if the Monitoring Strategy produces results that show that visitor activity and/or visitor intensification is predicted or observed to result in a negative impact on the environment in particular locations. For this reason, a mid-term review of the route and the candidate Discovery Points has been built into the Operational Programme. Changes that could be made include the de-marketing of candidate Discovery Points, the removal of signage and the temporary or permanent removal of candidate Discovery Points from the route.

No. 1 Teacher

8.7.7 Environment

	Likely to	Probable	Potential	No Likely
	Improve status	Conflict with	Conflict with	interaction with
	of SEOs	status of SEOs -	status of SEOs-	status of SEOs
		unlikely to be	likely to be	
		mitigated	mitigated	
Objective				
To make sure that 100% of the direct and indirect potentially significant environmental effects (if	B1 B2 B3			
unmitigated) of Wild Atlantic Way initiatives and actions are fully assessed tin compliance with	PHH1 S1 W1			
relevant legislation.	W2 W3 M1 M2			
	M3 M4 C1 CH1			
	CH2 L1			
Commentary:		•	•	•
,				
This Objective would only serve to positively impact upon the protection and management of all envir	ronmental compone	nts and associated	SEOs.	
Strategy	•			
Use best practice and compliance with all relevant environmental regulations to;	B1 B2 B3			
• Demonstrate that environmental protection and enhancement has been fully integrated	PHH1 S1 W1			
with the OP.	W2 W3 M1 M2			
Ensure that environmental considerations form a fundamental consideration when	M3 M4 C1 CH1			
selecting sites and designs of actions.	CH2 L1			
 Avoid potential for delays or reputational effects arising from any adverse environmental 	VIII 11			
effects.				
Circus.				

Commentary:

This Strategy would only serve to positively impact upon the protection and management of all environmental components and associated SEOs. The SEA has informed each stage of the evolution of the Programme and has resulted in a series of evidence-based measures – from conception to mitigation – that will ensure that the implementation of the WAW will lead to better protection during increased use of sensitive environments.

Actions

Action 36: Use the Strategic Environmental Assessment process to:

- Anticipate and avoid potential adverse environmental effects
- Provide guidance and standards to guide and measure future actions and projects.
- Provide a systematic demonstration of legal compliance and environmental protection
- Provide the indicators and targets to be used for environmental monitoring programme.

Action 37: To promote the Leave No Trace principles to both visitors and tourism providers.

Action 38: To promote responsible tourism practices among tourism providers and to encourage them to pursue green certification as appropriate.

Action 39: To encourage the retention of all existing Blue Flag beaches and the designation of further Blue Flag awards along the Wild Atlantic Way.

Action 40: To support and promote An Taisce's Clean Coast initiative at beaches along the Wild Atlantic Way.

Action 41: Fáilte Ireland will continue to contribute to the Burren and Cliffs of Moher Geopark LIFE Project and to the Aran LIFE Project and draw best practice from them. In association with the other LIFE Project partners, Fáilte Ireland will look to apply the lessons learned from these LIFE projects to other parts of the Wild Atlantic Way.

Action 42: To support responsible development practices by stakeholders through the preparation of guidelines for for Local Authorities and other stakeholders on the consideration, design and management of new and existing visitor initiatives.

Action 43: Undertake regular monitoring of key indicators at settlements and key environmental sensitivities to provide timely and prior notification of emerging adverse effects [if any] so that these can be addressed to avoid deterioration of environmental assets.

Action 44: Implement the Environmental Monitoring Programme, a copy of which is attached at Appendix 4.

Action 45: To proactively promote and increase awareness and understanding of evidence based best practice approaches to the management of tourism along the Wild Atlantic Way, and the wider regional catchments along the route.

Action 46: Establish a Monitoring Group to ensure that robust systems are in place, in appropriate existing authorities, to ensure that all key commitments made at the programme level will be delivered effectively (including at the appropriate time), and to ensure that no adverse effects on the integrity of the environment will result.

B1	B2	B3
PHH1	S1	W1
W2 W	3 M1	M2
M3 M4	1 C1	CH1
CH2 L	1	

Commentary:

This Strategy would only serve to positively impact upon the protection and management of all environmental components and associated SEOs.

The SEA has informed each stage of the evolution of the Programme and has resulted in a series of evidence-based measures – from conception to mitigation – that will ensure that the implementation of the WAW will lead to better protection during increased use of sensitive environments.

With regard to interactions between tourism and the environment, the Operational Programme is expected to facilitate improvements in environmental management and protection along the western seaboard. This facilitation has come about as a result of the following (further detail is provided in Section 9):

• Engagement by Fáilte Ireland

- Consultation with Environmental Authorities
- Early Consideration of Alternatives
- Iterative Approach to Preparation of the Operational Programme Detailed Monitoring Strategy and Guidelines for Local Authorities

8.7.8 Building Effective Relationships

	Likely to	Probable	Potential	No Likely
	Improve status	Conflict with	Conflict with	interaction with
	of SEOs	status of SEOs -	status of SEOs-	status of SEOs
		unlikely to be	likely to be	
		mitigated	mitigated	
Objective				
To implement the Operational Programme through a range of effective partnerships at community,	M4 B1 B2 B3		B1 B2 B3	
county, regional and national level. Ensure that there is a clear and co-ordinated vision for the Wild	PHH1 S1 W1		PHH1 S1 W1	
Atlantic Way, as outlined in this Operational Programme, and that it understood by all stakeholders	W2 M1 M2		W2 W3 M1 M2	
at community, county, regional and national levels.	CH1 CH2 L1		M3 CH1 CH2	
			L1 C1	
Commentary:				
Effective partnerships with various stakeholders and partners at community, county, regional and initiative and the evaluation provided is consistent with that provided for the selected alternative (the have the potential to modify behaviour towards environmental assets and assist with their protection	nis is detailed under	Section 7 including	g at Table 7.5). Effe	ctive partnerships
sense of ownership by local communities; and increasing awareness of environmental assets among	organisations, comn	nunities and visitors	s	
Strategy				
To devise a Partnership Strategy with stakeholders and partners identified as being central to the	M4 B1 B2 B3		B1 B2 B3	
implementation of the Operational Programme and critical to ensuring an integrated national co-	PHH1 S1 W1		PHH1 S1 W1	
ordinated approach to implementation of the programme and protection of the environmental	W2 M1 M2		W2 W3 M1 M2	
resources along the route.	CH1 CH2 L1		M3 CH1 CH2	
•			L1 C1	
Commentary:				
See Commentary provided under the 'Building Effective Relationships' Objective above.				
Actions				
Action 47: Establish a national Wild Atlantic Way implementation group comprising a number of key	M4 B1 B2 B3		B1 B2 B3	
national agencies, Departments and Local Authorities to oversee the implementation and	PHH1 S1 W1		PHH1 S1 W1	
monitoring of the Wild Atlantic Way Operational Programme and to ensure the effective	W2 M1 M2		W2 W3 M1 M2	
management of the Wild Atlantic Way brand. This group will be led and managed by Fáilte Ireland	CH1 CH2 L1		M3 CH1 CH2	
as brand managers of the Wild Atlantic Way.			L1 C1	
Action 48: Establish partnerships at national and regional levels with the relevant environmental				

and heritage bodies to ensure the protection and responsible promotion of the core environmental		
and heritage assets upon which the Wild Atlantic Way is based.		
Action 49: Encourage and facilitate the establishment of strong business and community networks /		
clusters at destination level in order to improve the range and quality of experiences for visitors.		
Action 50: Explore opportunities for collaboration with other EU states on research and funding		
projects at an inter-regional level.		

See Commentary provided under the 'Building Effective Relationships' Objective above.

Also, Monitoring will provide timely prior notification of emerging adverse effects [if any] so that these can be addressed to avoid deterioration of environmental assets. The route and the candidate Discovery Points may change if the Monitoring Strategy produces results that show that visitor activity and/or visitor intensification is predicted or observed to result in a negative impact on the environment in particular locations. For this reason, a mid-term review of the route and the candidate Discovery Points has been built into the Operational Programme. Changes that could be made include the de-marketing of candidate Discovery Points, the removal of signage and the temporary or permanent removal of candidate Discovery Points from the route.

Section 9 Mitigation Measures

9.1 Introduction

Tourism is one of many sectors operating in the west of Ireland. Fáilte Ireland is co-ordinating future Wild Atlantic Way works relating to the Discovery Points through the Operational Programme, but not developing any of these works – they will be developed by the relevant local authorities (Part 8 requirements as set out in the Planning and Development Act as amended still apply) and others.

With regard to interactions between tourism and the environment, the Operational Programme is expected to facilitate improvements in environmental management and protection along the western seaboard. This facilitation has come about as a result of the following:

9.2 Engagement by Fáilte Ireland

- Engagement on the need to facilitate environmental management and protection by Senior Management in Fáilte Ireland responsible for the Wild Atlantic Way from the very beginning of the Wild Atlantic Way concept;
 - o SEA and AA team were assembled and involved during the inception of the concept.
 - This is the first time a plan/programme for the tourism sector in Ireland has undergone SEA and AA.
 - It is thought that this is the first time globally that the inception of a plan/programme for a long distance touring route has been informed from the beginning by SEA and AA processes.

9.3 Consultation with Environmental Authorities

- Early and ongoing consultation with environmental authorities on SEA and AA related legislation;
 - The EPA and DAHG made themselves available for numerous meetings from an early stage in the process and an SEA Scoping Workshop was attended by representatives from the DAHG, DCENR and EPA. Written submissions and recommendations made at the various meetings, at the Workshop and while the Draft Operational Programme was on public display helped in the development and refinement of the Operational Programme and the scope of the SEA and AA.

9.4 Early Consideration of Alternatives

- Early consideration of and integration of environmental considerations into alternatives and ultimately into the Operational Programme:
 - This included ongoing feedback on the environmental implications of various levels of alternatives including at route identification and delivery of the candidate Discovery Points.
 - When the consideration of alternatives determined that the initiative would be for a Single, Continuous Route (Option 3c), a number of criteria were taken into account through a Route Identification process, the findings of which were included in a "WAW (Initial) Route Identification Report" (2013, Hogarts on behalf of Fáilte Ireland). Road

capacity and safety were key criteria: roads had to already have the capacity to take two-way car, camper van and minibus traffic, and separate sections of the route were identified for coaches, as appropriate. By using existing roads and having more than one route in places, to cater for coaches, the Route Identification process avoided the need to develop new roads or upgrade or widen existing roads thereby avoiding potential adverse effects.

The identification of candidate Discovery Points was done over various iterations and took into account a variety of considerations including those relating to the environment. A number of prospective sites were removed from the candidate list for a variety of reasons including: for not being existing laybys or viewing points; they were not compatible with environmental sensitivities present; and land ownership issues.

9.5 Iterative Approach to Preparation of the Operational Programme

Various environmental sensitivities and issues were communicated to the Fáilte Ireland and integrated into the Operational Programme through the SEA and AA processes.

The drafting of the Operational Programme was done in an iterative manner whereby Fáilte Ireland prepared the first draft of the Programme which was provided to CAAS who made suggestions for integration into the Programme. Fáilte Ireland then reviewed the Programme to take account of the SEA/AA suggestions and sent the following revision back to CAAS for comment. Multiple revisions of the Programme were prepared before the Draft Programme was arrived at for public display. The Draft Programme and associated SEA and AA documents were updated to take account of various issues raised in submissions made during public display.

Key aspects of the Operational Programme where environmental input was integrated include:

- Visitor Management
 - With a route extending along the entire western seaboard, the Programme facilitates contributions towards improvements in environmental management and protection by allowing for both: the management of visitors at a macro spatial level (in terms of what sections of the western seaboard could accommodate increases in visitors); and the management of visitors at a micro spatial level (in terms of what areas adjacent to viewing points, lay-bys etc. should be avoided).
 - The Programme also facilitates the management of visitors across the tourist season so that growth can be sought in times outside of the summer peak.
- Focus on Paid Bednights rather than Visitors
 - The objective of growing length of stay (paid bednights) rather than number of visitors has less potential to result in adverse environmental effects.
 - Increased length of stay in the context of the touring route is likely to lead to a better geographic distribution of visitors – which will reduce environmental and infrastructural stresses and associated effects in popular areas.
 - The Programme facilitates for a better seasonal spread of bednights which can reduce environmental and infrastructural stresses and associated effects during peak months.

- Environmental Management and Sustainability Strategy
 - The Programme's Environmental Management and Sustainability Strategy which requires all emerging developments and activities to continue to comply with all relevant environmental and planning requirements – as well as with Fáilte Ireland Wild Atlantic Way Guidelines for the consideration, design, management and monitoring of new and existing visitor initiatives.
 - The Programme includes an 'Environmental Management for Local Authorities and Others' Appendix comprising various provisions which will be complied with by local authorities and others at lower levels of decision making in order to get funding. These measures are reproduced at Table 9.1 below.
- Detailed Monitoring Strategy and Guidelines for Local Authorities
 - See Section 9.6 below.

9.6 Detailed Monitoring Strategy and Guidelines for Local Authorities

- The development of a detailed Monitoring Strategy which is currently being implemented and will produce various data⁷⁴ including an indication of the types of impacting activities at Signature Discovery Points and control sites (and the extent of ecological effect zones, if present) and the type of mitigation responses which may be required.
- The route and the candidate Discovery Points may change if the environmental monitoring strategy in particular locations produces results that show that visitor activity and/or visitor intensification is predicted or observed to result in a negative impact on the environment. For this reason, a mid-term review of the route and the candidate Discovery Points has been built into the Operational Programme. The Monitoring Strategy is included as an Appendix to the Operational Programme.
- Findings from the Environmental Monitoring will be used to inform Local Authorities, through the
 publication of a set of guidelines, on the nature and extent of any proposed interventions at
 candidate Discovery Points and candidate Signature Discovery Points in order to improve visitor
 management at these sites, where appropriate. The guidelines will be prepared in consultation
 with the Environmental Authorities.
- Central to the monitoring of the Operational Programme will be the establishment of a
 Monitoring Group. This establishment is provided for by the Operational Programme on foot of
 submissions from various environmental authorities including the National Parks and Wildlife
 Service and the Environmental Protection Agency. The establishment of the Monitoring Group is
 to ensure that robust systems are in place, in appropriate existing authorities, to ensure that all
 key commitments made at the Programme level will be delivered effectively (including at the
 appropriate time), and to ensure that no adverse effects on the integrity of the environment will
 result.

⁷⁴ The programme of indicators and targets for monitoring the effects of implementing the Operational Programme included in this SEA (see Section 10) will be further refined when the findings of the Monitoring Strategy emerge.

Table 9.1 Provisions contained in Operational Programme Appendix 'Environmental Management for Local Authorities and Others'

Topic ⁷⁵	Potentially Significant Adverse Effect, if Unmitigated	Requirement ⁷⁶
All	Various below	Regulatory framework for environmental protection and management Local authorities and others shall cumulatively contribute towards – in combination with other users and bodies – the achievement of the objectives of the regulatory framework for environmental protection and management. Local authorities and others will demonstrate, as appropriate, that plans, programmes and projects comply with EU Directives - including the Habitats Directive (92/43/EEC, as amended), the Birds Directive (2009/147/EC), the Environmental Impact Assessment Directive (85/337/EEC, as amended) and the Strategic Environmental Assessment Directive (2001/42/EC) – and relevant transposing Regulations.
All	Various below	Information to be considered by local authorities and others at lower levels of decision making and environmental assessment Lower levels of decision making and environmental assessment by local authorities and others, as relevant, should consider the sensitivities identified in Section 4 of the SEA Environmental Report, including the following: Candidate Special Areas of Conservation and Special Protection Areas; Features of the landscape that provide linkages/connectivity to designated sites (e.g. watercourses, areas of semi-natural habitat such as linear woodlands etc) Salmonid Waters; Shellfish Waters; Freshwater Pearl Mussel catchments; Nature Reserves; Natural Heritage Areas and proposed Natural Heritage Areas; Areas likely to contain a habitat listed in annex 1 of the Habitats Directive; Entries to the Record of Monuments and Places and Zones of Archaeological Potential; Entries to the Record of Protected Structures; Un-designated sites of importance to wintering or breeding bird species of conservation concern; Architectural Conservation Areas; and Relevant landscape designations.
All	Various below	Construction and Environmental Management Plan Construction Environment Management Plans (CEMPs) shall be prepared in advance of the construction of larger projects and implemented throughout. Such plans shall incorporate relevant mitigation measures indicated in this Appendix to the Operational Programme and any lower tier Environmental Impact Statement or Appropriate Assessment. CEMPs typically provide details of intended construction practice for the proposed development, including: a. location of the sites and materials compound(s) including area(s) identified for the storage of construction refuse, b. location of areas for construction site offices and staff facilities, c. details of site security fencing and hoardings, d. details of on-site car parking facilities for site workers during the course of construction, e. details of the timing and routing of construction traffic to and from the construction site and associated directional signage, f. measures to obviate queuing of construction traffic on the adjoining road network, g. measures to prevent the spillage or deposit of clay, rubble or other debris, h. alternative arrangements to be put in place for pedestrians and vehicles in the case of the closure of any public right of way during the course of site development works, i. details of appropriate mitigation measures for noise, dust and vibration, and monitoring of such levels, j. containment of all construction-related fuel and oil within specially constructed bunds to ensure that fuel spillages are fully contained; such bunds shall be roofed to exclude rainwater,

⁷⁵ The SEA Directive identifies a number of environmental topics which must be considered in the assessments being undertaken for plans and programmes. These topics are listed in this column and comprise biodiversity and flora and fauna, population and human health, soil, water, air and climatic factors, material assets, cultural heritage including architectural and archaeological heritage, landscape.

76 The provisions listed under this column are the requirements which the local authorities and others will have to comply with in order to get funding.

SEA Environmental Report for the Wild Atlantic Way Operational Programme				
		k. disposal of construction/demolition waste and details of how it is proposed to manage excavated soil,		
		I. a water and sediment management plan, providing for means to ensure that surface water runoff is controlled such that no silt or other pollutants enter local		
		water courses or drains,		
		m. details of a water quality monitoring and sampling plan.		
		n. if peat is encountered - a peat storage, handling and reinstatement management plan.		
		o. measures adopted during construction to prevent the spread of invasive species (such as Japanese Knotweed).		
		p. appointment of an ecological clerk of works at site investigation, preparation and construction phases.		
All	Various below	Maintenance Plan		
		Lower tier assessments should examine the need for Maintenance Plans informed by environmental considerations to be prepared and implemented.		
Biodiversity	Arising from both	Protection of Biodiversity including Natura 2000 Network		
and flora	9	Local authorities and others shall contribute, as appropriate, towards the protection of designated ecological sites including candidate Special Areas of		
and fauna	reuse and	Conservation (cSACs) and Special Protection Areas (SPAs); UNESCO World Heritage and UNESCO Biosphere sites; Ramsar Sites; Salmonid Waters; Shellfish		
	reinforcement of	Waters; Freshwater Pearl Mussel catchments; Flora Protection Order sites; Wildlife Sites (including Nature Reserves); Certain entries to the Water Framework		
	existing viewing points	Directive Register of Protected Areas; Natural Heritage Areas (NHAs) and proposed Natural Heritage Areas (pNHAs); Wildfowl Sanctuaries (see S.I. 192 of		
	and lay-bys) and	1979) ; and Tree Preservation Orders (TPOs).		
	operation: loss			
	of/damage to	Local authorities and others shall demonstrate compliance with relevant EU Environmental Directives and applicable National Legislation, Policies, Plans and		
	biodiversity in	Guidelines, including the following and any updated/superseding documents):		
	designated sites,	• EU Directives, including the Habitats Directive (92/43/EEC, as amended) ⁷⁷ , the Birds Directive (2009/147/EC) ⁷⁸ , the Environmental Liability Directive		
	ecological connectivity	(2004/35/EC) ⁷⁹ , the Environmental Impact Assessment Directive (85/337/EEC, as amended), the Water Framework Directive (2000/60/EC) and the		
	and non-designated	Strategic Environmental Assessment Directive (2001/42/EC).		
	habitats; and	National legislation, including the Wildlife Act 1976 ⁸⁰ , the European Communities (Environmental Impact Assessment) Regulations 1989 (SI No. 349)		
	disturbance to	of 1989) (as amended), the Wildlife (Amendment) Act 2000, the European Union (Water Policy) Regulations 2003 (as amended), the Planning and		
	biodiversity and flora	Development Act 2000 (as amended), the European Communities (Birds and Natural Habitats) Regulations 2011 (SI No. 477 of 2011), the European		
	and fauna	Communities (Environmental Liability) Regulations 2008 ⁸¹ and the Flora Protection Order 1999.		
	 Habitat loss, 	National policy guidelines (including any clarifying Circulars or superseding versions of same), including the Landscape and Landscape Assessment		
	fragmentation and	Draft Guidelines 2000, the Environmental Impact Assessment Sub-Threshold Development Guidelines 2003, Strategic Environmental Assessment		
	deterioration, including	Guidelines 2004 and the Appropriate Assessment Guidance 2010.		
	patch size and edge	Catchment and water resource management Plans, including River Basin District Management Plans 2009-2015 (including any superseding versions)		
	effects	of same).		
	 Disturbance and 	Biodiversity Plans and guidelines, including Actions for Biodiversity 2011-2016: Ireland's 2 nd National Biodiversity Plan (including any superseding)		
	displacement of	version of same).		
	protected species and	Ireland's Environment 2014 (EPA, 2014, including any superseding versions of same), and to make provision where appropriate to address the		
	coastal squeeze	report's goals and challenges.		
		Appropriate Assessment		
		All projects and plans arising from this programme will be screened for the need to undertake Appropriate Assessment under Article 6 of the Habitats Directive.		
		A plan or project will only be authorised after the competent authority has ascertained, based on scientific evidence, Screening for Appropriate Assessment,		
		and a Stage 2 Appropriate Assessment where necessary, that:		
		1. The Plan or project will not give rise to significant adverse direct, indirect or secondary effects on the integrity of any European site (either		
		individually or in combination with other plans or projects); or		
		2. The Plan or project will have significant adverse effects on the integrity of any European site (that does not host a priority natural habitat type/and		
		or a priority species) but there are no alternative solutions and the plan or project must nevertheless be carried out for imperative reasons of		
		overriding public interest, including those of a social or economic nature. In this case, it will be a requirement to follow procedures set out in		
		legislation and agree and undertake all compensatory measures necessary to ensure the protection of the overall coherence of Natura 2000; or		

⁷⁷ Including Annex I habitats, Annex II species and their habitats and Annex IV species and their breeding sites and resting places (wherever they occur). Note that the NPWS provide sensitive areas mapping for Freshwater Pearl Mussels which are listed under Annex II of the Directive.

 ⁷⁸ Including Annex I species and other regularly occurring migratory species, and their habitats (wherever they occur).
 ⁷⁹ Including protected species and natural habitats.
 ⁸⁰ Including species of flora and fauna and their key habitats.
 ⁸¹ Including protected species and natural habitats.

		3. The Plan or project will have a significant adverse effect on the integrity of any European site (that hosts a natural habitat type and/or a priority species) but there are no alternative solutions and the plan or project must nevertheless be carried out for imperative reasons for overriding public interest, restricted to reasons of human health or public safety, to beneficial consequences of primary importance for the environment or, further to an opinion from the Commission, to other imperative reasons of overriding public interest. In this case, it will be a requirement to follow procedures set out in legislation and agree and undertake all compensatory measures necessary to ensure the protection of the overall coherence of Natura 2000. Protection of Natura 2000 Sites No projects giving rise to significant cumulative, direct, indirect or secondary impacts on Natura 2000 sites arising from their size or scale, land take, proximity, resource requirements, emissions (disposal to land, water or air), transportation requirements, duration of construction, operation, decommissioning or from any other effects shall be permitted on the basis of this programme (either individually or in combination with other plans or projects ⁵⁰). NPWS & Integrated Management Plans Regarding, integrated management plans, Article 6(1) of the Habitats Directive requires that Member States establish the necessary conservation measures for Special Area of Conservation involving, if need be, appropriate management plans specifically designed for the sites or integrated into other development plans. The NPWS's current priority is to identify site specific conservation objectives; management plans may be considered after this is done. Where Integrated Management Plans are being prepared for all Natura sites (or parts thereof), Fáilte Ireland and local authorities shall engage with the National Parks and Wildlife Service in order to ensure that plans are fully integrated with the Operational Programme and other plans and programmes
		appropriate. Non-Designated Sites Local authorities and others shall demonstrate the appropriate protection of non-designated habitats and landscapes and to conserve the biological diversity. Non-native invasive species Local authorities and others shall support, as appropriate, the National Parks and Wildlife Service's efforts to seek to control the spread of non-native invasive species on land and water.
Population and human health	Potential interactions if effects upon environmental vectors such as water are not mitigated	Human Health Local authorities and others shall assess proposals for development in terms of, inter alia, potential impact on existing adjacent developments, existing land uses and/or the surrounding landscape. Where proposed developments would be likely to have a significant adverse effect on the amenities of the area through pollution by noise, fumes, odours, dust, grit or vibration, or cause pollution of air, water and/or soil, local authorities and others shall ensure the introduction of mitigation measures in order to eliminate adverse environmental impacts or reduce them to an acceptable operating level.
Soil	Adverse impacts on the hydrogeological and ecological function	Soil Protection and Contamination Local authorities and others shall ensure that adequate soil protection measures are undertaken where appropriate. Adequate and appropriate investigations shall be carried out into the nature and extent of any soil and groundwater contamination and the risks associated with site development work, where brownfield development is proposed.

⁸² Except as provided for in Section 6(4) of the Habitats Directive, viz. There must be:
a) no alternative solution available,
b) imperative reasons of overriding public interest for the project to proceed; and
c) Adequate compensatory measures in place.
CAAS for Fáilte Ireland

	of the soil resource	Areas of geological interest Local authorities and others shall demonstrate protection and maintenance of the character, integrity and conservation value of features or areas of geological interest.
Water	Adverse impacts upon the status of water bodies and entries to the WFD Register of Protected Areas, arising from changes in quality, flow and/or morphology	Water Framework Directive and associated legislation Local authorities and others shall contribute towards, as appropriate, the protection of existing and potential water resources, and their use by humans and wildlife, including rivers, streams, wetlands, groundwater, coastal waters and associated habitats and species in accordance with the requirements and guidance in the EU Water Framework Directive 2000 (2000/60/EC), the European Union (Water Policy) Regulations 2003 (as amended), the European Communities Environmental Objectives (Surface Waters) Regulations 2009 (SI No. 272 of 2009), the Groundwater Directive 2006/118/EC and the European Communities Environmental Objectives (groundwater) Regulations, 2010 (S.I. No. 9 of 2010) and other relevant EU Directives, including associated national legislation and policy guidance (including any superseding versions of same). Local authorities and others shall support the application and implementation of a catchment planning and management approach to development and conservation, including the implementation of Sustainable Drainage System techniques for new development.
		River Basin Management Plan Local authorities and others shall support the implementation of the relevant recommendations and measures as outlined in the various River Basin Management Plans 2009 – 2015, and associated Programmes of Measures, or any such plans that may supersede same during the lifetime of the Operational Programme, as well as relevant recommendations contained in the Water Quality in Ireland 2007 – 2009 (EPA, 2011, and any updated/superseding document). Local authorities and others shall demonstrate that proposals for development would not have an unacceptable impact on the water environment, including surface waters, groundwater quality and quantity, river corridors and associated woodlands and coastal waters. Also local authorities and others shall have cognisance of, where relevant, the EU's Common Implementation Strategy Guidance Document No. 20 which provides guidance on exemptions to the environmental objectives of the Water Framework Directive. Bathing Water
		Local authorities and others shall contribute towards the achievement of the requirements of the EU Bathing Water Directive and transposing Bathing Water Quality Regulations (SI No. 79 of 2008) and EU Mandatory Values, as a minimum, and EU Guide Values, where possible.
		Flood Risk Management Guidelines Local authorities and others shall support, as appropriate, in co-operation with the OPW, the implementation of the EU Flood Risk Directive (2007/60/EC), the Flood Risk Regulations (SI No. 122 of 2010), the DEHLG/OPW publication <i>The Planning System and Flood Risk Management Guidelines</i> (2009) (including any clarifying Circulars or superseding versions of same) and relevant outputs of the Catchment and Flood Risk Assessment and Management Studies (CFRAMS). Surface Water Drainage and Sustainable Drainage Systems (SuDs)
		Local authorities and others shall ensure that new development is adequately serviced with surface water drainage infrastructure and promote the use of Sustainable Drainage Systems as appropriate.
Air and Climatic Factors	Failure to contribute towards sustainable transport and associated impacts (energy usage and emissions to air including noise and greenhouse gases)	Infrastructure for Walking, Cycling and Water-based activities Local Authorities and others shall work with Fáilte Ireland, the National Trails Office, Coillte, the Department of the Environment, Heritage and Local Government and the Department of Transport, Tourism and Sport, and other relevant stakeholders, to improve on the existing level of infrastructure and facilities for walking, cycling and water-based activities along the Wild Atlantic Way.
Material Assets	The need to provide adequate and appropriate water services (it is the function of Irish Water	Construction Waste Local authorities and others shall demonstrate that all waste arising during construction phase will be managed and disposed of in a way that ensures the provisions of the Waste Management Acts and regulations and Regional Waste Management Plans. Construction Waste Management Plans will be implemented by local authorities and others to minimise waste and ensure correct handling and disposal of construction waste streams in accordance with the Best Practice Guidelines on the Preparation of Waste Management Plans for Construction and Demolition Projects, Department of the Environment, July 2006.
	to provide for such needs) • Increases in waste levels	Waste Creation Local authorities and others shall support the minimisation of waste creation and promote a practice of reduce, reuse and recycle where possible. Waste Disposal Local authorities and others shall safeguard the environment by seeking to ensure that residual waste is disposed of appropriately.
		Irish Water Local authorities and others shall co-operate with and support, as relevant and appropriate, Irish Water in its new role as the lead authority for water services.
Cultural Heritage	Potential effects on protected and	Archaeological Heritage Local authorities and others shall contribute, as appropriate, towards the protection and sympathetic enhancement of archaeological heritage, in particular by

SEA Environmental Report for the Wild Atlantic Way Operational Programme

	unknown archaeology	implementing the relevant provisions of the Planning and Development Act 2000 (as amended) and the National Monuments Act, 1930 (as amended).		
	and protected	Protection of Archaeological Sites		
	architecture arising	Local authorities and others shall contribute, as appropriate, towards the protection of archaeological sites and monuments and their settings, archaeological		
	from construction and	objects and underwater archaeological sites that are listed in the Record of Monuments and Places, in the ownership/guardianship of the State, or that are		
	operation	subject of Preservation Orders or have been registered in the Register of Historic Monuments. Contribute, as appropriate, towards the protection and		
		preservation of archaeological sites, which have been identified subsequent to the publication of the Record of Monuments and Places.		
		Consultation		
		Local authorities and others shall consult with the National Monuments Service of the Department of Arts Heritage and the Gaeltacht in relation to proposed		
		developments adjoining archaeological sites.		
		Underwater Archaeological Sites		
		Local authorities and others shall contribute, as appropriate, towards the protection and preservation of underwater archaeological sites in riverine, intertidal		
		and sub-tidal locations.		
		Architectural Heritage		
		Local authorities and others shall help to ensure the appropriate protection of architectural heritage by complying, as appropriate, with the legislative		
		provisions of the Planning and Development Act 2000 (as amended) in relation to architectural heritage and the policy guidance contained in the Architectural		
		Heritage Protection Guidelines 2011 (and any updated/superseding document).		
Landscape	Occurrence of adverse	Landscape Designations		
	visual impacts and	Local authorities and others shall contribute, as appropriate, towards the protection of county and local level landscape designations from incompatible		
	conflicts with the	developments. Proposals for development that have the potential to significantly adversely impact upon these designations shall be accompanied by an		
	appropriate protection	assessment of the potential landscape character and visual impacts of the proposed development - demonstrating that landscape impacts have been		
	of statutory	anticipated and avoided to a level consistent with the sensitivity of the landscape and the nature of the designation. Such assessments should be prepared		
	designations relating	having regard to the relevant aspects of the Guidelines for Landscape and Visual Impact Assessment (2013 Landscape Institute).		
	to the landscape	Coastal Areas and Seascapes		
		Local authorities and others shall protect the character and visual potential of the coast and conserve the character and quality of seascapes.		

Section 10 Monitoring Measures

10.1 Introduction

The SEA Directive requires that the significant environmental effects of the implementation of plans and programmes are monitored. This section details the measures which will be used in order to monitor the likely significant effects of implementing the Operational Programme.

Monitoring can enable, at an early stage, the identification of unforeseen adverse effects and the undertaking of appropriate remedial action.

Central to the Monitoring Programme will be the establishment of a Monitoring Group. This establishment is provided for by the Operational Programme on foot of submissions environmental from including the National Parks and Wildlife Service and the Environmental Protection Agency. The establishment of the Monitoring Group is to ensure that robust systems are in place, in appropriate existing authorities, to ensure that all key commitments made at the Programme level will be delivered effectively (including at the appropriate time), and to ensure that no adverse effects on the integrity of the environment will result.

10.2 Updating Monitoring Measures

Monitoring is an ongoing process. The measures identified for monitoring in this section will be further refined when the findings of the Monitoring Strategy for Operational Programme candidate Signature Discovery Points emerge. This Monitoring Strategy is included as an Appendix to the Operational Programme.

The Monitoring Strategy contains three elements or levels of monitoring, as follows:

 Macro monitoring of Regional/County visitor numbers and associated level effects caused by the visitor contributions to loadings on transportation, waste and water infrastructure;

- 2. Site Surveys of visitor behaviour to describe general activities and associated environmental effects of visitors (including impacts on wildlife, vegetation, monuments and site features); and
- 3. Site Surveys to describe the specific effects on the ecology of areas that were observed to have been used/trafficked by visitors.

The Environmental Survey and Monitoring Strategy intends to produce data relating to:

- Movement patterns of visitors at sites along the route;
- Variations in visitor/traffic numbers;
- Water quality effects at tourism settlements along the route;
- Increases in tourism related planning applications;
- Patterns of visitor activity, movement and behaviour at candidate Signature Discovery Points and control sites;
- An indication of types of impacting activities at candidate Signature Discovery Points and control sites;
- An indication of extent of ecological effect zones around candidate Signature Discovery Points and control sites; and
- The need and type mitigation responses.

10.3 Indicators and Targets

Monitoring is based around indicators which allow quantitative measures of trends and progress over time relating to the Strategic Environmental Objectives identified in Section 5 and used in the evaluation. Each indicator to be monitored is accompanied by the target(s) which were identified with regard to the relevant strategic actions.

Table 10.1 overleaf shows the indicators and targets which have been selected for monitoring the likely significant environmental effects of implementing the Programme, if unmitigated.

Monitoring is an ongoing process and targets and indicators will be further refined when the when the findings of the Monitoring Strategy (see Section 10.2) for Operational Programme candidate Signature Discovery Points emerge. The Monitoring Programme may also be updated to deal with specific environmental issues - including unforeseen effects - as they arise.

Many of the indicators below relate to more than one of the marine, freshwater and terrestrial environments, for example: indicator B1 'Conservation status of habitats and species as assessed under Article 17 of the Habitats Directive' relates to marine, freshwater and terrestrial habitats and species; and indicator W1 'To maintain and improve, where possible, the quality and status of surface waters' relates to coastal and estuarine waters as well as rivers.

10.4 Sources

Measurements for indicators generally come from existing monitoring sources. Existing monitoring sources include those maintained by the relevant authorities e.g. local authorities, the Environmental Protection Agency, the National Parks and Wildlife Service and the Central Statistics Office.

Where significant effects - including positive, negative, cumulative and indirect - have the potential to occur upon environmental components as a result of the undertaking of individual projects or multiple individual projects such instances should be identified and recorded by local authorities and others and should feed into the monitoring evaluation.

10.5 Reporting

There will be mid-term review of the A stand-alone Operational Programme. Monitoring Report on the significant environmental effects of implementing the Operational Programme will be prepared in advance of this review and in advance of the 5 vear review. These reports will address the indicators set out below which may be refined when the findings of the Monitoring Strategy (see Section 10.2) for Operational Programme candidate Signature Discovery Points emerge.

Fáilte Ireland will coordinate the ongoing review of indicators and targets, collating existing relevant monitored data, the preparation of monitoring evaluation report(s), the publication of these reports and, if necessary, the carrying out of corrective action. Input will be sought from local authorities and others with respect to lower tier environmental assessment and decision making undertaken.

10.6 Thresholds and Corrective Action

The occurrence of persistent significant adverse environmental effects which are directly attributable to tourism would necessitate consideration of the effects in the context of the OP and a possible review of part(s) of the OP.

The route and the candidate Discovery Points may change if the Monitoring Strategy produces results that show that visitor activity and/or visitor intensification is predicted or observed to result in a negative impact on the environment in particular locations. For this reason, a mid-term review of the route and the candidate Discovery Points has been built into the Operational Programme. Changes that could be made include the de-marketing of candidate Discovery Points, the removal of signage and the temporary or permanent removal of candidate Discovery Points from the route.

Examples of where consultation with local authorities and others and the possible coordination of corrective action may be required include:

- Complaints received from statutory avoidable consultees regarding impacts anv environmental on components resulting from development which is aranted permission under the Programme;
- Court cases taken by the Department of Arts, Heritage and the Gaeltacht regarding impacts upon archaeological heritage from development which is granted permission under the Programme;
- Failure to meet bathing water Mandatory Values directly attributable to tourism;

- Fish kills directly attributable to tourism; and
- Boil notices on drinking water directly attributable to tourism.

Table 10.1 Selected Indicators, Targets and Monitoring Sources

Environmental	Current Indicators	Current Target(s)	Source (Frequency)
Component	(subject to review of findings from Monitoring Strategy for Operational Programme candidate Signature Discovery Points)	(subject to review of findings from Monitoring Strategy for Operational Programme candidate Signature Discovery Points)	
Biodiversity, Flora and Fauna	B1: Conservation status of habitats and species as assessed under Article 17 of the Habitats Directive	B1: Maintenance of favourable conservation status for all habitats and species protected under National and International legislation to be unaffected by implementation of the Programme ⁸³	 Lower tier environmental assessment and decision making by local authorities SEA Monitoring Programme reports for the land use plans of relevant local authorities (as required, monitoring reports published on various timescales and frequencies) Department of Arts, Heritage and the Gaeltacht report of the implementation of the measures contained in the Habitats Directive - as required by Article 17 of the Directive (every 6 years) Department of Arts, Heritage and the Gaeltacht's National Monitoring Report for the Birds Directive under Article 12 (every 3 years) Consultations with the NPWS (at monitoring evaluation - see Section 10.5)
	B2: Percentage loss of functional connectivity without remediation resulting from development provided for by the Programme	B2: No significant ecological networks or parts thereof which provide functional connectivity to be lost without remediation resulting from development provided for by the Programme	 Lower tier environmental assessment and decision making by local authorities Review of permissions granted and the SEA Monitoring Programme reports for the land use plans of relevant local authorities (as required, monitoring reports published on various timescales and frequencies) CORINE mapping resurvey (every c. 5 years) Review of EPA Ecological Network Mapping (if available)
	B3i: Number of significant impacts on relevant habitats, species, environmental features or other sustaining resources in designated sites including Wildlife Sites resulting from development provided for by the Programme B3ii: Number of significant impacts on the protection of listed species	B3i: Avoid significant impacts on relevant habitats, species, environmental features or other sustaining resources in designated sites including Wildlife Sites resulting from development provided for by the Programme B3ii: No significant impacts on the protection of listed species	 Lower tier environmental assessment and decision making by local authorities Review of permissions granted and the SEA Monitoring Programme reports for the land use plans of relevant local authorities (as required, monitoring reports published on various timescales and frequencies) Consultations with the NPWS (at monitoring evaluation - see Section 10.5)
Population and Human Health	PHH1: Occurrence (any) of a spatially concentrated deterioration in human health arising from environmental factors resulting from development provided for by the Programme, as identified by the Health Service Executive and Environmental Protection Agency	PHH1: No spatial concentrations of health problems arising from environmental factors as a result of implementing the Programme	Lower tier environmental assessment and decision making by local authorities Consultations with EPA and Health Service Executive (at monitoring evaluation - see Section 10.5)

⁸³ Except as provided for in Section 6(4) of the Habitats Directive, viz. There must be:
(a) No alternative solution available;
(b) Imperative reasons of overriding public interest for the programme to proceed; and
(c) Adequate compensatory measures in place.

Soil	S1: Soil extent and hydraulic connectivity	S1: To minimise reductions in soil extent and hydraulic connectivity	 Lower tier environmental assessment and decision making by local authorities Review of permissions granted and the SEA Monitoring Programme reports for the land use plans of relevant local authorities (as required, monitoring reports published on various timescales and frequencies)
Water	W1i: Classification of Overall Status (comprised of ecological and chemical status) under the European Communities Environmental Objectives (Surface Waters) Regulations 2009 (SI No. 272 of 2009) W1ii: Mandatory and Guide values as set by the EU Bathing Water Directive and transposing Bathing Water Quality Regulations (SI No. 79 of 2008)	W1i: Not to cause deterioration in the status of any surface water or affect the ability of any surface water to achieve 'good status' ⁸⁴ by 2015 W1ii: To achieve - as a minimum - Mandatory values and, where possible, to achieve Guide values as set by the EU Bathing Water Directive and transposing Bathing Water Quality Regulations (SI No. 79 of 2008)	 Lower tier environmental assessment and decision making by local authorities. SEA Monitoring Programme reports for the land use plans of relevant local authorities (as required, monitoring reports published on various timescales and frequencies) Data issued under the Water Framework Directive Monitoring Programme for Ireland (multi-annual) EPA The Quality of Bathing Water in Ireland reports
	W2: Groundwater Quality Standards and Threshold Values under Directive 2006/118/EC	W2: Not to affect the ability of groundwaters to comply with Groundwater Quality Standards and Threshold Values under Directive 2006/118/EC	 Lower tier environmental assessment and decision making by local authorities SEA Monitoring Programme reports for the land use plans of relevant local authorities (as required, monitoring reports published on various timescales and frequencies) Data issued under the Water Framework Directive Monitoring Programme for Ireland (multi-annual)
	Compliance of lower tier assessments and decision making by local authorities with the Flood Risk Management Guidelines	W3: For all lower tier assessments and decision making by local authorities to comply with the Flood Risk Management Guidelines	 Lower tier environmental assessment and decision making by local authorities SEA Monitoring Programme reports for the land use plans of relevant local authorities (as required, monitoring reports published on various timescales and frequencies)
Air and Climatic Factors	C1: Percentage of population using the Wild Atlantic Way travelling by non-mechanical means	C1: To contribute towards an increase in the percentage of the population using the Wild Atlantic Way travelling by non-mechanical means	Internal Fáilte Ireland monitoring
Material Assets	M1: Number of Wild Atlantic Way developments granted permission which can be adequately and appropriately served with waste water treatment, if required	M1: All new Wild Atlantic Way developments granted permission which can be adequately and appropriately served with waste water treatment, if required	 Lower tier environmental assessment and decision making by local authorities SEA Monitoring Programme reports for the land use plans of relevant local authorities (as required, monitoring reports published on various timescales and frequencies)
	M2: Number of non-compliances with the 48 parameters identified in the European Communities (Drinking Water) Regulations (No. 2) 2007 which present a potential danger to human health as a result of implementing the Programme	M2: No non-compliances with the 48 parameters identified in the European Communities (Drinking Water) Regulations (No. 2) 2007 which present a potential danger to human health as a result of implementing the Programme	 EPA The Provision and Quality of Drinking Water in Ireland reports (multi-annual) EPA Remedial Action List (every quarter)

Good status as defined by the WFD equates to approximately the following in the current national schemes of classification as set out by the EPA:
 Q4 in the biological classification of *rivers*;
 Mesotrophic in the trophic classification of lakes, as set out by the EPA;
 Unpolluted status in the Assessment of Trophic Status of Estuaries and Bays in Ireland (ATSEBI).

SEA Environmental Report for the Wild Atlantic Way Operational Programme

	M3: Preparation and implementation of construction and environmental management plans M4: Percentage length of the Wild Atlantic Way route aligned to existing infrastructure	M3: For construction and environmental management plans to be prepared and implemented for relevant projects M4: To maximise the length of Wild Atlantic Way route developed along existing infrastructure, taking into account other factors such as environmental protection and planning considerations	 Internal examination of compliance with SEA and lower ties assessment mitigation measures Internal identification of percentage length of the Wild Atlantic Way route aligned to existing infrastructure
Cultural Heritage	CH1: Percentage of entries to the Record of Monuments and Places - including Zones of Archaeological Potential (and the context of the above within the surrounding landscape where relevant) - protected from significant adverse effects arising from development of the Wild Atlantic Way	CH1: Protect entries to the Record of Monuments and Places - including Zones of Archaeological Potential (and their context of the above within the surrounding landscape where relevant) from significant adverse effects arising from development of the Wild Atlantic Way	 Review of permissions granted and the Lower tier environmenta assessment and decision making by local authorities SEA Monitoring Programme reports for the land use plans of relevant local authorities (as required, monitoring reports published on various timescales and frequencies) Consultation with Department of Arts, Heritage and the Gaeltacht (as monitoring evaluation - see Section 10.5)
	CH2: Percentage of entries to the Records of Protected Structures and Architectural Conservation Areas and their context protected from significant adverse effects arising from development of the Wild Atlantic Way	CH2: Protect entries to the Records of Protected Structures and Architectural Conservation Areas and their context from significant adverse effects arising from development of the Wild Atlantic Way	 Lower tier environmental assessment and decision making by loca authorities SEA Monitoring Programme reports for the land use plans of relevant local authorities (as required, monitoring reports published on various timescales and frequencies) Consultation with Department of Arts, Heritage and the Gaeltacht (at monitoring evaluation - see Section 10.5)
Landscape	L1: Number of unmitigated conflicts with the appropriate protection of statutory designations relating to the landscape, including those included in the land use plans of local authorities	L1: No unmitigated conflicts with the appropriate protection of statutory designations relating to the landscape, including those included in the land use plans of local authorities	 Lower tier environmental assessment and decision making by loca authorities SEA Monitoring Programme reports for the land use plans or relevant local authorities (as required, monitoring reports published on various timescales and frequencies)

Section 11 SEA Summary Table

Below is a summary table outlining how potential significant effects are linked to relevant mitigation measures and indicators for monitoring.

Table 11.1 SEA Summary Table

Topic	Potentially Significant Adverse Effect, if Unmitigated	Mitigation Reference (see Section 9)	Primary Indicator for monitoring (subject to review of findings from Monitoring Strategy for Operational Programme Signature candidate Discovery Points)
All – see below	All – see below	Visitor Management Focus on Paid Bednights rather than Visitors Environmental Management and Sustainability Strategy Detailed Monitoring Strategy and Guidelines for Local Authorities Regulatory framework for environmental protection and management Information to be considered by local authorities and others at lower levels of decision making and environmental assessment Construction and Environmental Management Plan Maintenance Plan	All – see below
Biodiversity and flora and fauna	Arising from both construction (including reuse and reinforcement of existing viewing points and lay-bys) and operation: loss of/damage to biodiversity in designated sites, ecological connectivity and non-designated habitats; and disturbance to biodiversity and flora and fauna Habitat loss, fragmentation and deterioration, including patch size and edge effects Disturbance and displacement of protected species and coastal squeeze	Protection of Biodiversity including Natura 2000 Network Appropriate Assessment Protection of Natura 2000 Sites NPWS & Integrated Management Plans Coastal Zone Management Biodiversity and Ecological Networks Protection of Riparian Zone and Waterbodies and Watercourses Non-Designated Sites Non-native invasive species	B1: Conservation status of habitats and species as assessed under Article 17 of the Habitats Directive B2: Percentage loss of functional connectivity without remediation resulting from development provided for by the Programme B3i: Number of significant impacts on relevant habitats, species, environmental features or other sustaining resources in designated sites including Wildlife Sites resulting from development provided for by the Programme B3ii: Number of significant impacts on the protection of listed species
Population and human health	Potential interactions if effects upon environmental vectors such as water are not mitigated	Human Health	PHH1: Occurrence (any) of a spatially concentrated deterioration in human health arising from environmental factors resulting from development provided for by the Programme, as identified by the Health Service Executive and Environmental Protection Agency

Soil	Adverse impacts on the hydrogeological and	Soil Protection and Contamination Areas of geological	S1: Soil extent and hydraulic connectivity
	ecological function of the soil resource	 Areas of geological interest 	
Water	Adverse impacts upon the status of water bodies and entries to the WFD Register of Protected Areas, arising from changes in quality, flow and/or morphology	 Water Framework Directive and associated legislation River Basin Management Plan Bathing Water Flood Risk Management Guidelines Surface Water Drainage and Sustainable Drainage Systems (SuDs) 	W1i: Classification of Overall Status (comprised of ecological and chemical status) under the European Communities Environmental Objectives (Surface Waters) Regulations 2009 (SI No. 272 of 2009) W1ii: Mandatory and Guide values as set by the EU Bathing Water Directive and transposing Bathing Water Quality Regulations (SI No. 79 of 2008) W2: Groundwater Quality Standards and Threshold Values
			under Directive 2006/118/EC W3: Compliance of lower tier assessments and decision making by local authorities with the Flood Risk Management Guidelines
Air and Climatic Factors	Failure to contribute towards sustainable transport and associated impacts (energy usage and emissions to air including noise and greenhouse gases)	 Infrastructure for Walking, Cycling and Water-based activities 	C1: Percentage of population using the Wild Atlantic Way travelling by non-mechanical means
Material Assets	The need to provide adequate and appropriate water services (it is the function of Irish Water to provide for such needs) Increases in waste levels	 Construction Waste Waste Creation Waste Disposal Irish Water 	M1: Number of Wild Atlantic Way developments granted permission which can be adequately and appropriately served with waste water treatment, if required M2: Number of non-compliances with the 48 parameters identified in the European Communities (Drinking Water) Regulations (No. 2) 2007 which present a potential danger to human health as a result of implementing the Programme M3: Preparation and implementation of construction
			and environmental management plans M4: Percentage length of the Wild Atlantic Way route aligned to existing infrastructure
Cultural Heritage	Potential effects on protected and unknown archaeology and protected architecture arising from construction and operation	 Archaeological Heritage Protection of Archaeological Sites Consultation Underwater Archaeological Sites Architectural Heritage 	CH1: Percentage of entries to the Record of Monuments and Places - including Zones of Archaeological Potential (and the context of the above within the surrounding landscape where relevant) - protected from significant adverse effects arising from development of the Wild Atlantic Way CH2: Percentage of entries to the Records of Protected Structures and Architectural Conservation Areas and their context protected from significant adverse effects arising from development of the Wild Atlantic Way

Landscape	Occurrence of adverse visual	 Landscape Designations 	L1: Number of unmitigated
	impacts and conflicts with	 Coastal Areas and 	conflicts with the appropriate
	the appropriate protection of	Seascapes	protection of statutory
	statutory designations		designations relating to the
	relating to the landscape		landscape, including those
			included in the land use plans of
			local authorities

Appendix I: Detailed Assessment of candidate Discovery Points and Embarkment Points

This Appendix comprises a 'Detailed Assessment of candidate Discovery Points and Embarkment Points'. Spatial coordinates for each point were used to identify potential conflicts with the following databases of environmental sensitivities:

- Candidate Special Areas of Conservation (cSACs) or Special Protection Areas (SPAs) the National Parks and Wildlife Service Map Viewer⁸⁵ was used to identify whether cSACs or SPAs occur at or adjacent to the point in question. This record was cross checked with the findings of the Appropriate Assessment to ensure all Natura 2000 sites within a 15km radius are accounted for.
- $_{\odot}$ National Inventory of Architectural Heritage (NIAH)⁸⁶ this dataset was used to identify if any architectural designations occur at the point in question.
- National Monuments Service Record of Monuments and Places⁸⁷ this dataset was used to identify if any archaeological designations occur at or adjacent to the location the point in question. If a designation occurred in an enclosed field system separate to the site, or across a stream, on rocky cliffs etc., it is considered that they are inaccessible to the general public and will be unaffected.
- Landscape designations the landscape designations of local authorities, including those contained in land use plans, were used to identify if the point in question occurred within an area to which a landscape designation applies such as: landscapes designated as more sensitive or vulnerable or valuable; and designated views and routes/prospects

The overall findings of the evaluation are that:

- All candidate Signature Discovery Points, Discovery Point or Embarkment Points occur at preexisting lay-bys and viewing points.
- The majority of sites occur at or within 15km of a Natura 2000 site. Detailed project level examination by Local Authorities will contribute towards compliance with be required to ensure protection afforded by the Habitats Directive.
- Architectural and archaeological designated occur at or adjacent to some sites.
- The majority of sites are subject to landscape designations under specific land use plans.
- The undertaking of the 'Strategy for Environmental Monitoring' (including Ecological Method Statement and included as an Appendix to the Programme) would benefit all environmental components. This and other mitigation measures are detailed under Section 9 'Mitigation Measures'.

CAAS for Fáilte Ireland

-

⁸⁵ http://webgis.npws.ie/npwsviewer/

⁸⁶ http://webgis.buildingsofireland.ie/niahviewer/

⁸⁷ http://webgis.archaeology.ie/NationalMonuments/FlexViewer/

Explanation of codes assigned to each candidate Discovery Point/Embarkment Point and accompanying notes

The SEO codes in the table below were assigned to each candidate Discovery Point/Embarkment Point:

SEO Code	SEO	Interaction with environment
C1	To reduce travel related emissions to air and to encourage modal change from car to more sustainable forms of transport	Potential Conflict which can be mitigated
M1	For new development to be served with adequate and appropriate waste water treatment	Potential Conflict which can be mitigated
M2	For new development to be served with adequate drinking water that is both wholesome and clean	Potential Conflict which can be mitigated
М3	To reduce waste volumes, minimise waste to landfill and increase recycling and reuse	Potential Conflict which can be mitigated
PHH1	To ensure that the WAW route is aligned on existing infrastructure and takes into account the capacity of roads and road safety	Likely to Improve the status of SEO
PHH2	To protect populations and human health from exposure to incompatible landuses	Potential Conflict which can be mitigated
B1	To ensure compliance with the Habitats and Birds Directives with regard to the protection of Natura 2000 Sites and Annexed habitats and species ⁸⁸	Potential Conflict which can be mitigated Likely to Improve the status of the SEO
B2	To ensure compliance with Article 10 of the Habitats Directive with regard to the management of features of the landscape which - by virtue of their linear and continuous structure or their function act as stepping stones (designated or not) - are of major importance for wild fauna and flora and essential for the migration, dispersal and genetic exchange of wild species	Potential Conflict which can be mitigated Likely to Improve the status of the SEO
В3	To avoid significant impacts on relevant habitats, species, environmental features or other sustaining resources within and outside of designated sites including Wildlife Sites ⁸⁹ and to ensure compliance with the Wildlife Acts 1976-2010 with regard to the protection of listed species	Potential Conflict which can be mitigated Likely to Improve the status of the SEO
S1	To avoid damage to the hydrogeological and ecological function of the soil resource	Potential Conflict which can be mitigated
W1	To maintain and improve, where possible, the quality and status of surface waters	Potential Conflict which can be mitigated
W2	To prevent pollution and contamination of groundwater	Potential Conflict which can be mitigated
W3	To comply as appropriate with the provisions of the <i>Planning System</i> and Flood Risk Management: Guidelines for Planning Authorities	Potential Conflict which can be mitigated
CH1	To protect archaeological heritage including entries to the Record of Monuments and Places and/or their context	Potential Conflict which can be mitigated Likely to Improve the status of the SEO The likelihood to improve depends on archaeological designation being present
CH2	To protect architectural heritage including entries to the Records of Protected Structures and Architectural Conservation Areas and their context	Potential Conflict which can be mitigated Likely to Improve the status of the SEO Both of these depends on archaeological designation being present
L1	To avoid adverse visual effects including those upon statutory designations relating to the landscape e.g. those included in the Development Plans of local authorities	Potential Conflict which can be mitigated Likely to Improve the status of the SEO

^{88 &#}x27;Annexed habitats and species' refer to those listed under Annex I, II & IV of the EU Habitats Directive and Annex I of the EU Birds Directive.

89 The Planning and Development Act 2000 as amended defines a 'wildlife site'.

The following was noted under each candidate Discovery Point/Embarkment Point as they occurred:

- 1. Identify whether candidate Discovery Point/Embarkment Point is within/adjacent to a Natura 2000 /NHA site/sites (name them). If not within/adjacent refer to closest site.
- 2. Identify whether an entry to the Record of Monuments and Places is within/adjacent to a candidate Discovery Point/Embarkment Point (name and identify number).
- 3. Identify whether an entry to the archaeological designations (Architectural Conservation Area, Record of Protected Structures and National Inventory Architectural Heritage entries is within/adjacent to a candidate Discovery Point/Embarkment Point (name and identify number).
- 4. Identify whether a sensitive landscape designations e.g. the most important landscape sensitivity and value areas; High amenity zones and Scenic views and prospects (name the designation).

	Likely to Improve	Probable Conflict	Potential	No Likely
	status of SEOs	with status of	Conflict with	interaction with
	Status of SEOS	SEOs - unlikely to	status of SEOs-	status of SEOs
		be mitigated	likely to be	Status of SEOS
		be magacea	mitigated	
Oonegal Conegal Conega			1	l
nishowen Head	PHH1 B1 B2 B3		C1 M1 M2 M3	
	L1		PHH2 B1 B2 B3	
			S1 W1 W2 W3	
			CH1 CH2 L1	
Potential conflict with North Inishowen Coast (002012) SAC, Lough Foyle SPA (004087) N				
Northern Ireland Designations: Potential conflict with Lough Foyle SPA, Magilligan cSAC, L				
nteractions with architectural designations: Strove Lighthouse 40901301, Lighthouse stor				
t is an objective of the County Donegal Development Plan 2012-2018 to prepare a Lands		<u> </u>		
Magilligan Point View	PHH1 B1 B2 B3		C1 M1 M2 M3	
	L1		PHH2 B1 B2 B3	
			S1 W1 W2 W3	
			CH1 L1	
Potential conflict with North Inishowen Coast (002012) SAC, Lough Foyle SPA (004087) N				
Northern Ireland Designations: Potential conflict with Lough Foyle SPA, Magilligan cSAC, L				
t is an objective of the County Donegal Development Plan 2012-2018 to prepare a Lands	cape Character Assessment (Objective NH-0	O-7, NH-P-13, BH-P-10		
Kinnagoe Bay	PHH1 B1 B2 B3		04 144 140 140	
			C1 M1 M2 M3	
Milliague Bay	L1		PHH2 B1 B2 B3	
Allinague bay			PHH2 B1 B2 B3 S1 W1 W2 W3	
	L1		PHH2 B1 B2 B3	
Potential conflict with North Inishowen Coast (002012) SAC, Lough Foyle SPA (004087) N	atura 2000 Site		PHH2 B1 B2 B3 S1 W1 W2 W3	
Potential conflict with North Inishowen Coast (002012) SAC, Lough Foyle SPA (004087) N Northern Ireland Designations: Potential conflict with Lough Foyle SPA, Magilligan cSAC, L	atura 2000 Site ough Foyle Area of Special Scientific Intere		PHH2 B1 B2 B3 S1 W1 W2 W3 CH1 L1	
Potential conflict with North Inishowen Coast (002012) SAC, Lough Foyle SPA (004087) N	atura 2000 Site ough Foyle Area of Special Scientific Interecape Character Assessment (Objective NH-0		PHH2 B1 B2 B3 S1 W1 W2 W3 CH1 L1	
Potential conflict with North Inishowen Coast (002012) SAC, Lough Foyle SPA (004087) N Northern Ireland Designations: Potential conflict with Lough Foyle SPA, Magilligan cSAC, L	atura 2000 Site ough Foyle Area of Special Scientific Intere		PHH2 B1 B2 B3 S1 W1 W2 W3 CH1 L1	
Potential conflict with North Inishowen Coast (002012) SAC, Lough Foyle SPA (004087) N Northern Ireland Designations: Potential conflict with Lough Foyle SPA, Magilligan cSAC, L t is an objective of the County Donegal Development Plan 2012-2018 to prepare a Lands	atura 2000 Site ough Foyle Area of Special Scientific Interecape Character Assessment (Objective NH-0		PHH2 B1 B2 B3 S1 W1 W2 W3 CH1 L1	
Potential conflict with North Inishowen Coast (002012) SAC, Lough Foyle SPA (004087) N Northern Ireland Designations: Potential conflict with Lough Foyle SPA, Magilligan cSAC, L t is an objective of the County Donegal Development Plan 2012-2018 to prepare a Lands	atura 2000 Site ough Foyle Area of Special Scientific Interecape Character Assessment (Objective NH-0		PHH2 B1 B2 B3 S1 W1 W2 W3 CH1 L1	
Potential conflict with North Inishowen Coast (002012) SAC, Lough Foyle SPA (004087) N Northern Ireland Designations: Potential conflict with Lough Foyle SPA, Magilligan cSAC, L t is an objective of the County Donegal Development Plan 2012-2018 to prepare a Lands	atura 2000 Site ough Foyle Area of Special Scientific Interecape Character Assessment (Objective NH-0		PHH2 B1 B2 B3 S1 W1 W2 W3 CH1 L1 C1 M1 M2 M3 PHH2 B1 B2 B3	
Potential conflict with North Inishowen Coast (002012) SAC, Lough Foyle SPA (004087) N Northern Ireland Designations: Potential conflict with Lough Foyle SPA, Magilligan cSAC, L t is an objective of the County Donegal Development Plan 2012-2018 to prepare a Lands	atura 2000 Site ough Foyle Area of Special Scientific Interecape Character Assessment (Objective NH-0 PHH1 B1 B2 B3 L1		PHH2 B1 B2 B3 S1 W1 W2 W3 CH1 L1 C1 M1 M2 M3 PHH2 B1 B2 B3 S1 W1 W2 W3	
Potential conflict with North Inishowen Coast (002012) SAC, Lough Foyle SPA (004087) Northern Ireland Designations: Potential conflict with Lough Foyle SPA, Magilligan cSAC, Let is an objective of the County Donegal Development Plan 2012-2018 to prepare a Lands Culdaff Beach Potential conflict with 'North Inishowen Coast (002012) SAC, Trabreaga Bay SPA (004034)	atura 2000 Site ough Foyle Area of Special Scientific Interecape Character Assessment (Objective NH-0 PHH1 B1 B2 B3 L1		PHH2 B1 B2 B3 S1 W1 W2 W3 CH1 L1 C1 M1 M2 M3 PHH2 B1 B2 B3 S1 W1 W2 W3	
Potential conflict with North Inishowen Coast (002012) SAC, Lough Foyle SPA (004087) Northern Ireland Designations: Potential conflict with Lough Foyle SPA, Magilligan cSAC, Let is an objective of the County Donegal Development Plan 2012-2018 to prepare a Lands Culdaff Beach Potential conflict with 'North Inishowen Coast (002012) SAC, Trabreaga Bay SPA (004034) Interactions with RPM: DG005-036 Promontory fort - coastal	atura 2000 Site ough Foyle Area of Special Scientific Interecape Character Assessment (Objective NH-0 PHH1 B1 B2 B3 L1) Natura 2000 Site	O-7, NH-P-13, BH-P-10	PHH2 B1 B2 B3 S1 W1 W2 W3 CH1 L1 C1 M1 M2 M3 PHH2 B1 B2 B3 S1 W1 W2 W3 CH1 CH2 L1	00509
Potential conflict with North Inishowen Coast (002012) SAC, Lough Foyle SPA (004087) Northern Ireland Designations: Potential conflict with Lough Foyle SPA, Magilligan cSAC, Lt is an objective of the County Donegal Development Plan 2012-2018 to prepare a Lands Culdaff Beach Potential conflict with 'North Inishowen Coast (002012) SAC, Trabreaga Bay SPA (004034) Interactions with RPM: DG005-036 Promontory fort - coastal Interactions with architectural designations: Warren Lodge 40900514, House 40900513, F	atura 2000 Site ough Foyle Area of Special Scientific Interecape Character Assessment (Objective NH-0 PHH1 B1 B2 B3 L1) Natura 2000 Site House 40900511, Boat house 40900510, Life	D-7, NH-P-13, BH-P-10	PHH2 B1 B2 B3 S1 W1 W2 W3 CH1 L1 C1 M1 M2 M3 PHH2 B1 B2 B3 S1 W1 W2 W3 CH1 CH2 L1 D8, Bunagee Pier 409	00509
Potential conflict with North Inishowen Coast (002012) SAC, Lough Foyle SPA (004087) Northern Ireland Designations: Potential conflict with Lough Foyle SPA, Magilligan cSAC, Lt is an objective of the County Donegal Development Plan 2012-2018 to prepare a Lands Culdaff Beach Potential conflict with 'North Inishowen Coast (002012) SAC, Trabreaga Bay SPA (004034) Interactions with RPM: DG005-036 Promontory fort - coastal Interactions with architectural designations: Warren Lodge 40900514, House 40900513, Ft is an objective of the County Donegal Development Plan 2012-2018 to prepare a Lands	atura 2000 Site ough Foyle Area of Special Scientific Interecape Character Assessment (Objective NH-0 PHH1 B1 B2 B3 L1 Natura 2000 Site House 40900511, Boat house 40900510, Lifecape Character Assessment (Objective NH-0	D-7, NH-P-13, BH-P-10	PHH2 B1 B2 B3 S1 W1 W2 W3 CH1 L1 C1 M1 M2 M3 PHH2 B1 B2 B3 S1 W1 W2 W3 CH1 CH2 L1 D8, Bunagee Pier 409	00509
Potential conflict with North Inishowen Coast (002012) SAC, Lough Foyle SPA (004087) Northern Ireland Designations: Potential conflict with Lough Foyle SPA, Magilligan cSAC, Lt is an objective of the County Donegal Development Plan 2012-2018 to prepare a Lands Culdaff Beach Potential conflict with 'North Inishowen Coast (002012) SAC, Trabreaga Bay SPA (004034) Interactions with RPM: DG005-036 Promontory fort - coastal Interactions with architectural designations: Warren Lodge 40900514, House 40900513, F	atura 2000 Site ough Foyle Area of Special Scientific Interecape Character Assessment (Objective NH-0 PHH1 B1 B2 B3 L1 Natura 2000 Site House 40900511, Boat house 40900510, Lift cape Character Assessment (Objective NH-0 PHH1	D-7, NH-P-13, BH-P-10	PHH2 B1 B2 B3 S1 W1 W2 W3 CH1 L1 C1 M1 M2 M3 PHH2 B1 B2 B3 S1 W1 W2 W3 CH1 CH2 L1 C8, Bunagee Pier 409 C1 M1 M2 M3	00509
Potential conflict with North Inishowen Coast (002012) SAC, Lough Foyle SPA (004087) Northern Ireland Designations: Potential conflict with Lough Foyle SPA, Magilligan cSAC, Lt is an objective of the County Donegal Development Plan 2012-2018 to prepare a Lands Culdaff Beach Potential conflict with 'North Inishowen Coast (002012) SAC, Trabreaga Bay SPA (004034) Interactions with RPM: DG005-036 Promontory fort - coastal Interactions with architectural designations: Warren Lodge 40900514, House 40900513, Ft is an objective of the County Donegal Development Plan 2012-2018 to prepare a Lands	atura 2000 Site ough Foyle Area of Special Scientific Interecape Character Assessment (Objective NH-0 PHH1 B1 B2 B3 L1 Natura 2000 Site House 40900511, Boat house 40900510, Lifecape Character Assessment (Objective NH-0	D-7, NH-P-13, BH-P-10	PHH2 B1 B2 B3 S1 W1 W2 W3 CH1 L1 C1 M1 M2 M3 PHH2 B1 B2 B3 S1 W1 W2 W3 CH1 CH2 L1 O8, Bunagee Pier 409 O) C1 M1 M2 M3 PHH2 B1 B2 B3 PHH2 B1 B2 B3	00509
Potential conflict with North Inishowen Coast (002012) SAC, Lough Foyle SPA (004087) Northern Ireland Designations: Potential conflict with Lough Foyle SPA, Magilligan cSAC, Lt is an objective of the County Donegal Development Plan 2012-2018 to prepare a Lands Culdaff Beach Potential conflict with 'North Inishowen Coast (002012) SAC, Trabreaga Bay SPA (004034) Interactions with RPM: DG005-036 Promontory fort - coastal Interactions with architectural designations: Warren Lodge 40900514, House 40900513, Ft is an objective of the County Donegal Development Plan 2012-2018 to prepare a Lands	atura 2000 Site ough Foyle Area of Special Scientific Interecape Character Assessment (Objective NH-0 PHH1 B1 B2 B3 L1 Natura 2000 Site House 40900511, Boat house 40900510, Lift cape Character Assessment (Objective NH-0 PHH1	D-7, NH-P-13, BH-P-10	PHH2 B1 B2 B3 S1 W1 W2 W3 CH1 L1 C1 M1 M2 M3 PHH2 B1 B2 B3 S1 W1 W2 W3 CH1 CH2 L1 C8, Bunagee Pier 409 C1 M1 M2 M3	00509

	Likely to Improve	Probable Conflict	Potential	No Likely
	status of SEOs	with status of	Conflict with	interaction with
		SEOs - unlikely to	status of SEOs-	status of SEOs
		be mitigated '	likely to be	
			mitigated	
nteractions with architectural designations:: Watchman's Hut 40900104, Marconi Telegi				
t is an objective of the County Donegal Development Plan 2012-2018 to prepare a Lanc		<u>0-7, NH-P-13, BH-P-10</u>		1
ollan Bay	PHH1 B1 B2 B3		C1 M1 M2 M3	
	L1		PHH2 B1 B2 B3	
			S1 W1 W2 W3	
			CH1 L1	
otential conflict with 'North Inishowen Coast (002012) SAC, Trabreaga Bay SPA (00403) nteractions with: RPM DG003-007 Ritual site - holy well	•			
t is an objective of the County Donegal Development Plan 2012-2018 to prepare a Lanc		O-7, NH-P-13, BH-P-10		
Gap of Mamore	PHH1 B1 B2 B3		C1 M1 M2 M3	
	L1		PHH2 B1 B2 B3	
			S1 W1 W2 W3	
			CH1 L1	
Potential conflict with North Inishowen Coast (002012) SAC, Horn Head to Fanad Head S	SPA (004194) Natura 2000 Site			
t is an objective of the County Donegal Development Plan 2012-2018 to prepare a Lanc		O-7, NH-P-13, BH-P-10	0)	
Dunree Head	PHH1 B1 B2 B3		C1 M1 M2 M3	
	L1		PHH2 B1 B2 B3	
			S1 W1 W2 W3	
			CH1 CH2 L1	
Potential conflict with North Inishowen Coast (002012) SAC, Horn Head to Fanad Head S	SPA (004194) Natura 2000 Site	•	1	•
Interactions with RPM: DG018-007 Midden, DG018-008 Burial ground, DG018-013 Cist	,			
interactions with architectural designations: Dunree Fort Barracks (40901824), Dunree F	Fort (40901827), Dunree Fort Barracks (4090	1828), Lighthouse (40	901829). Liahthouse	(40901830).
Dunree Fort Officers House (40901831), Battery (40901813)	(,,	//5 (,,	(, ,
t is an objective of the County Donegal Development Plan 2012-2018 to prepare a Lanc	Iscape Character Assessment (Objective NH-0	O-7, NH-P-13, BH-P-10	0)	
	PHH1 B1 B2 B3		C1 M1 M2 M3	
isfannon Beach				
isfannon Beach	11		DHH2 R1 R2 R3	
isfannon Beach	L1		PHH2 B1 B2 B3	
Lisfannon Beach	Li		S1 W1 W2 W3	
Lisfannon Beach	Li			
			S1 W1 W2 W3	
Potential conflict with Lough Swilly SPA (004075), Lough Swilly SAC (002287) Natura 20			S1 W1 W2 W3	
Potential conflict with Lough Swilly SPA (004075), Lough Swilly SAC (002287) Natura 20 Interactions with architectural designations: Woodlands House (40903818)	00 Site	0.7 NH D 12 DL D 14	S1 W1 W2 W3 CH1 CH2 L1	
Potential conflict with Lough Swilly SPA (004075), Lough Swilly SAC (002287) Natura 20 interactions with architectural designations: Woodlands House (40903818) it is an objective of the County Donegal Development Plan 2012-2018 to prepare a Lanc	00 Site Iscape Character Assessment (Objective NH-0	O-7, NH-P-13, BH-P-10	S1 W1 W2 W3 CH1 CH2 L1	
Potential conflict with Lough Swilly SPA (004075), Lough Swilly SAC (002287) Natura 20 interactions with architectural designations: Woodlands House (40903818) it is an objective of the County Donegal Development Plan 2012-2018 to prepare a Lanc	00 Site Iscape Character Assessment (Objective NH-0 PHH1 B1 B2 B3	O-7, NH-P-13, BH-P-10	S1 W1 W2 W3 CH1 CH2 L1	
Potential conflict with Lough Swilly SPA (004075), Lough Swilly SAC (002287) Natura 20 Interactions with architectural designations: Woodlands House (40903818) It is an objective of the County Donegal Development Plan 2012-2018 to prepare a Lanc Inch Island	00 Site Iscape Character Assessment (Objective NH-0	O-7, NH-P-13, BH-P-10	S1 W1 W2 W3 CH1 CH2 L1	
Potential conflict with Lough Swilly SPA (004075), Lough Swilly SAC (002287) Natura 20 Interactions with architectural designations: Woodlands House (40903818) It is an objective of the County Donegal Development Plan 2012-2018 to prepare a Lanc	00 Site Iscape Character Assessment (Objective NH-0 PHH1 B1 B2 B3	O-7, NH-P-13, BH-P-10	S1 W1 W2 W3 CH1 CH2 L1 C1 M1 M2 M3 PHH2 B1 B2 B3 S1 W1 W2 W3	
Potential conflict with Lough Swilly SPA (004075), Lough Swilly SAC (002287) Natura 20 Interactions with architectural designations: Woodlands House (40903818) It is an objective of the County Donegal Development Plan 2012-2018 to prepare a Lanc Inch Island	00 Site Iscape Character Assessment (Objective NH-0 PHH1 B1 B2 B3 L1	O-7, NH-P-13, BH-P-10	S1 W1 W2 W3 CH1 CH2 L1	
Potential conflict with Lough Swilly SPA (004075), Lough Swilly SAC (002287) Natura 20 nteractions with architectural designations: Woodlands House (40903818) t is an objective of the County Donegal Development Plan 2012-2018 to prepare a Lancinch Island Potential conflict with Lough Swilly SAC (002287), Castlemaine Harbour SPA (0040209)	00 Site Iscape Character Assessment (Objective NH-0 PHH1 B1 B2 B3 L1	O-7, NH-P-13, BH-P-10	S1 W1 W2 W3 CH1 CH2 L1 C1 M1 M2 M3 PHH2 B1 B2 B3 S1 W1 W2 W3	
otential conflict with Lough Swilly SPA (004075), Lough Swilly SAC (002287) Natura 20 nteractions with architectural designations: Woodlands House (40903818) is an objective of the County Donegal Development Plan 2012-2018 to prepare a Lancench Island	00 Site Scape Character Assessment (Objective NH-0 PHH1 B1 B2 B3 L1 Natura 2000 site Natura 2000 Site		C1 M1 M2 M3 PHH2 B1 B2 B3 S1 W1 W2 W3 CH1 CH2 L1	

Detailed Assessment of candidate Discovery Points and Embarkment Points	uc way Operational Frogran			
Detailed Assessment of Canadate Discovery Former and Emparkment Former	Likely to Improve	Probable Conflict	Potential	No Likely
	status of SEOs	with status of SEOs - unlikely to be mitigated	Conflict with status of SEOs-likely to be mitigated	interaction with status of SEOs
Manorcunningham View	PHH1 B1 B2 B3 L1		C1 M1 M2 M3 PHH2 B1 B2 B3 S1 W1 W2 W3 CH1 L1	
Potential conflict with Lough Swilly SPA (004075), Lough Swilly SAC (002287) Natura 2000 Site				
Ballymastocker Strand	PHH1 B1 B2 B3 L1		C1 M1 M2 M3 PHH2 B1 B2 B3 S1 W1 W2 W3 CH1 CH2 L1	
Potential conflict with Horn Head to Fanad Head SPA (004194) and Ballyhoorisky Point to Fanad Head SA It is an objective of the County Donegal Development Plan 2012-2018 to prepare a Landscape Character	Assessment (Objective NH-		0)	
Cionn Fhánada	PHH1 B1 B2 B3 L1		C1 M1 M2 M3 PHH2 B1 B2 B3 S1 W1 W2 W3 CH1 CH2 L1	
Potential conflict with Horn Head to Fanad Head SPA (004194) and Ballyhoorisky Point to Fanad Head SA Interactions with RPM: DB009-011 Promontory Fort Interactions with architectural designations: Survey of area not yet published It is an objective of the County Donegal Development Plan 2012-2018 to prepare a Landscape Character	,		0)	
Bá Bhaile Uí Thiarnáin	PHH1 B1 B2 B3 L1		C1 M1 M2 M3 PHH2 B1 B2 B3 S1 W1 W2 W3 CH1 CH2 L1	
Potential conflict with Horn Head to Fanad Head SPA (004194) and Ballyhoorisky Point to Fanad Head SA Interactions with architectural designations: Survey of area not yet published It is an objective of the County Donegal Development Plan 2012-2018 to prepare a Landscape Character	,		•	-
Oileán an Bhráighe	PHH1 B1 B2 B3 L1		C1 M1 M2 M3 PHH2 B1 B2 B3 S1 W1 W2 W3 CH1 CH2 L1	
Potential conflict with Mulroe Bay SAC (002159), Horn Head to Fanad Head SPA (004194) Natura 2000 s Interactions with architectural designations: Survey of area not yet published It is an objective of the County Donegal Development Plan 2012-2018 to prepare a Landscape Character		O-7 NH-P-13 RH-P-10	1)	
Ros Goill	PHH1 B1 B2 B3 L1	7, 1111 13, 5111-10	C1 M1 M2 M3 PHH2 B1 B2 B3 S1 W1 W2 W3 CH1 CH2 L1	
Potential conflict with Tranarossan And Melmore Lough SAC (000194), Horn Head to Fanad Head SPA (00 Interactions with architectural designations: Survey of area not yet published	04194) Natura 2000 Site	1		1

Interactions with architectural designations: Survey of area not yet published It is an objective of the County Donegal Development Plan 2012-2018 to prepare a Landscape Character Asse	PHH1 B1 B2 B3 L1 a 2000 Site essment (Objective NH-0 PHH1 B1 B2 B3 L1		C1 M1 M2 M3 PHH2 B1 B2 B3 S1 W1 W2 W3 CH1 CH2 L1 0) C1 M1 M2 M3 PHH2 B1 B2 B3 S1 W1 W2 W3	interaction with status of SEOs
Potential conflict with Sheephaven SAC (001190), Derryveagh and Glendowan Mountains SPA (004039) Natural Interactions with architectural designations: Survey of area not yet published It is an objective of the County Donegal Development Plan 2012-2018 to prepare a Landscape Character Assemblehill Potential conflict with Sheephaven SAC (001190), Horn Head to Fanad Head SPA (004194) Natura 2000 Site Interactions with architectural designations: Survey of area not yet published It is an objective of the County Donegal Development Plan 2012-2018 to prepare a Landscape Character Assemble.	PHH1 B1 B2 B3 L1 a 2000 Site essment (Objective NH-0 PHH1 B1 B2 B3 L1	be mitigated O-7, NH-P-10	likely to be mitigated 0) C1 M1 M2 M3 PHH2 B1 B2 B3 S1 W1 W2 W3 CH1 CH2 L1 0) C1 M1 M2 M3 PHH2 B1 B2 B3 S1 W1 W2 W3	status of SEOs
Potential conflict with Sheephaven SAC (001190), Derryveagh and Glendowan Mountains SPA (004039) Natural Interactions with architectural designations: Survey of area not yet published It is an objective of the County Donegal Development Plan 2012-2018 to prepare a Landscape Character Assomathe Marblehill Potential conflict with Sheephaven SAC (001190), Horn Head to Fanad Head SPA (004194) Natura 2000 Site Interactions with architectural designations: Survey of area not yet published It is an objective of the County Donegal Development Plan 2012-2018 to prepare a Landscape Character Associated Interactions with architectural designations: Survey of area not yet published It is an objective of the County Donegal Development Plan 2012-2018 to prepare a Landscape Character Associated Interactions with architectural designations: Survey of area not yet published It is an objective of the County Donegal Development Plan 2012-2018 to prepare a Landscape Character Associated Interactions with architectural designations:	PHH1 B1 B2 B3 L1 a 2000 Site essment (Objective NH-0 PHH1 B1 B2 B3 L1	D-7, NH-P-13, BH-P-10	mitigated 0) C1 M1 M2 M3 PHH2 B1 B2 B3 S1 W1 W2 W3 CH1 CH2 L1 0) C1 M1 M2 M3 PHH2 B1 B2 B3 S1 W1 W2 W3	
Potential conflict with Sheephaven SAC (001190), Derryveagh and Glendowan Mountains SPA (004039) Natural Interactions with architectural designations: Survey of area not yet published It is an objective of the County Donegal Development Plan 2012-2018 to prepare a Landscape Character Assomathe Marblehill Potential conflict with Sheephaven SAC (001190), Horn Head to Fanad Head SPA (004194) Natura 2000 Site Interactions with architectural designations: Survey of area not yet published It is an objective of the County Donegal Development Plan 2012-2018 to prepare a Landscape Character Associated Interactions with architectural designations: Survey of area not yet published It is an objective of the County Donegal Development Plan 2012-2018 to prepare a Landscape Character Associated Interactions with architectural designations: Survey of area not yet published It is an objective of the County Donegal Development Plan 2012-2018 to prepare a Landscape Character Associated Interactions with architectural designations:	PHH1 B1 B2 B3 L1 a 2000 Site essment (Objective NH-0 PHH1 B1 B2 B3 L1		C1 M1 M2 M3 PHH2 B1 B2 B3 S1 W1 W2 W3 CH1 CH2 L1 C1 M1 M2 M3 PHH2 B1 B2 B3 S1 W1 W2 W3	
Potential conflict with Sheephaven SAC (001190), Derryveagh and Glendowan Mountains SPA (004039) Natural Interactions with architectural designations: Survey of area not yet published It is an objective of the County Donegal Development Plan 2012-2018 to prepare a Landscape Character Assemblehill Potential conflict with Sheephaven SAC (001190), Horn Head to Fanad Head SPA (004194) Natura 2000 Site Interactions with architectural designations: Survey of area not yet published It is an objective of the County Donegal Development Plan 2012-2018 to prepare a Landscape Character Assembles.	PHH1 B1 B2 B3 L1 a 2000 Site essment (Objective NH-0 PHH1 B1 B2 B3 L1		C1 M1 M2 M3 PHH2 B1 B2 B3 S1 W1 W2 W3 CH1 CH2 L1 C1 M1 M2 M3 PHH2 B1 B2 B3 S1 W1 W2 W3	
Potential conflict with Sheephaven SAC (001190), Derryveagh and Glendowan Mountains SPA (004039) Natural Interactions with architectural designations: Survey of area not yet published It is an objective of the County Donegal Development Plan 2012-2018 to prepare a Landscape Character Assemblehill Potential conflict with Sheephaven SAC (001190), Horn Head to Fanad Head SPA (004194) Natura 2000 Site Interactions with architectural designations: Survey of area not yet published It is an objective of the County Donegal Development Plan 2012-2018 to prepare a Landscape Character Assemble.	PHH1 B1 B2 B3 L1 a 2000 Site essment (Objective NH-0 PHH1 B1 B2 B3 L1		C1 M1 M2 M3 PHH2 B1 B2 B3 S1 W1 W2 W3 CH1 CH2 L1 0) C1 M1 M2 M3 PHH2 B1 B2 B3 S1 W1 W2 W3	
Interactions with architectural designations: Survey of area not yet published It is an objective of the County Donegal Development Plan 2012-2018 to prepare a Landscape Character Asse Marblehill Potential conflict with Sheephaven SAC (001190), Horn Head to Fanad Head SPA (004194) Natura 2000 Site Interactions with architectural designations: Survey of area not yet published It is an objective of the County Donegal Development Plan 2012-2018 to prepare a Landscape Character Asse	a 2000 Site essment (Objective NH-0 PHH1 B1 B2 B3 L1	O-7, NH-P-13, BH-P-10	0) C1 M1 M2 M3 PHH2 B1 B2 B3 S1 W1 W2 W3	
Interactions with architectural designations: Survey of area not yet published It is an objective of the County Donegal Development Plan 2012-2018 to prepare a Landscape Character Asse Marblehill Potential conflict with Sheephaven SAC (001190), Horn Head to Fanad Head SPA (004194) Natura 2000 Site Interactions with architectural designations: Survey of area not yet published It is an objective of the County Donegal Development Plan 2012-2018 to prepare a Landscape Character Asse	PHH1 B1 B2 B3 L1	O-7, NH-P-13, BH-P-10	CH1 CH2 L1 0) C1 M1 M2 M3 PHH2 B1 B2 B3 S1 W1 W2 W3	
Interactions with architectural designations: Survey of area not yet published It is an objective of the County Donegal Development Plan 2012-2018 to prepare a Landscape Character Asse Marblehill Potential conflict with Sheephaven SAC (001190), Horn Head to Fanad Head SPA (004194) Natura 2000 Site Interactions with architectural designations: Survey of area not yet published It is an objective of the County Donegal Development Plan 2012-2018 to prepare a Landscape Character Asse	PHH1 B1 B2 B3 L1	O-7, NH-P-13, BH-P-10	0) C1 M1 M2 M3 PHH2 B1 B2 B3 S1 W1 W2 W3	
Interactions with architectural designations: Survey of area not yet published It is an objective of the County Donegal Development Plan 2012-2018 to prepare a Landscape Character Asse Marblehill Potential conflict with Sheephaven SAC (001190), Horn Head to Fanad Head SPA (004194) Natura 2000 Site Interactions with architectural designations: Survey of area not yet published It is an objective of the County Donegal Development Plan 2012-2018 to prepare a Landscape Character Asse	PHH1 B1 B2 B3 L1	O-7, NH-P-13, BH-P-1	0) C1 M1 M2 M3 PHH2 B1 B2 B3 S1 W1 W2 W3	
It is an objective of the County Donegal Development Plan 2012-2018 to prepare a Landscape Character Assemblehill Potential conflict with Sheephaven SAC (001190), Horn Head to Fanad Head SPA (004194) Natura 2000 Site Interactions with architectural designations: Survey of area not yet published It is an objective of the County Donegal Development Plan 2012-2018 to prepare a Landscape Character Assembles.	PHH1 B1 B2 B3 L1	O-7, NH-P-13, BH-P-10	C1 M1 M2 M3 PHH2 B1 B2 B3 S1 W1 W2 W3	
Marblehill Potential conflict with Sheephaven SAC (001190), Horn Head to Fanad Head SPA (004194) Natura 2000 Site Interactions with architectural designations: Survey of area not yet published It is an objective of the County Donegal Development Plan 2012-2018 to prepare a Landscape Character Asse	PHH1 B1 B2 B3 L1	O-7, NH-P-13, BH-P-1	C1 M1 M2 M3 PHH2 B1 B2 B3 S1 W1 W2 W3	
Potential conflict with Sheephaven SAC (001190), Horn Head to Fanad Head SPA (004194) Natura 2000 Site Interactions with architectural designations: Survey of area not yet published It is an objective of the County Donegal Development Plan 2012-2018 to prepare a Landscape Character Asse	L1		PHH2 B1 B2 B3 S1 W1 W2 W3	
Interactions with architectural designations: Survey of area not yet published It is an objective of the County Donegal Development Plan 2012-2018 to prepare a Landscape Character Asse			PHH2 B1 B2 B3 S1 W1 W2 W3	
Interactions with architectural designations: Survey of area not yet published It is an objective of the County Donegal Development Plan 2012-2018 to prepare a Landscape Character Asse				
Interactions with architectural designations: Survey of area not yet published It is an objective of the County Donegal Development Plan 2012-2018 to prepare a Landscape Character Asse				
Potential conflict with Sheephaven SAC (001190), Horn Head to Fanad Head SPA (004194) Natura 2000 Site Interactions with architectural designations: Survey of area not yet published It is an objective of the County Donegal Development Plan 2012-2018 to prepare a Landscape Character Assemble Horn Head		•	CH1 CH2 L1	
	PHH1 B1 B2 B3 L1	<i>J-7</i> , Nn-P-13, Bn-P-1	C1 M1 M2 M3 PHH2 B1 B2 B3	
			S1 W1 W2 W3	
			CH1 CH2 L1	
Potential conflict with Horn Head and Rinclevan SAC (00147), Horn Head to Fanad Head SPA (004194) Natura Interactions with architectural designations: Survey of area not yet published It is an objective of the County Donegal Development Plan 2012-2018 to prepare a Landscape Character Asse		O-7, NH-P-13, BH-P-1	0)	
Cé Machaire Uí Robhartaigh (Embarkation Point for 20,21)	PHH1 B1 B2 B3		C1 M1 M2 M3	
	L1		PHH2 B1 B2 B3	
			S1 W1 W2 W3	
			CH1 CH2 L1	
Potential conflict with Bayness Bay cSAC (001090) and Falcarragh to Meenlaragh SPA (004149) Natura 2000 Interactions with architectural designations: Survey of area not yet published It is an objective of the County Donegal Development Plan 2012-2018 to prepare a Landscape Character Asset		O-7, NH-P-13, BH-P-1	0)	
Inis Bó Finne	PHH1 B1 B2 B3	T	C1 M1 M2 M3	
	L1		PHH2 B1 B2 B3	
			S1 W1 W2 W3	
			CH1 CH2 L1	
Potential conflict with Bayness Bay SAC (001090), Inishbofin, Inishdooey and Inishbeg SPA (004083) Natura	2000 Site	•		•
Interactions with architectural designations: Survey of area not yet published				
It is an objective of the County Donegal Development Plan 2012-2018 to prepare a Landscape Character Asse	essment (Objective NH-0	O-7, NH-P-13, BH-P-1	0)	

	Likely to Improve	Probable Conflict	Potential	No Likely
	status of SEOs	with status of	Conflict with	interaction with
		SEOs - unlikely to	status of SEOs-	status of SEOs
		be mitigated	likely to be	
			mitigated	
oraigh	PHH1 B1 B2 B3		C1 M1 M2 M3	
	L1		PHH2 B1 B2 B3	
			S1 W1 W2 W3	
otential conflict with Tory Island Coast SAC (002259), Tory Island SPA (004073) N			CH1 CH2 L1	
nteractions with RPM: DG006-002001 Graveyard, DG006-002002 Tau cross, DG006-0006-003 Cairn, DG006-002013 Cross, DG006-002012 Cross-slab, DG006-002014 Interactions with architectural designations: Survey of area not yet published is an objective of the County Donegal Development Plan 2012-2018 to prepare a	Excavation		·	004 Round tower
Cnoc Fola	PHH1 B1 B2 B3		C1 M1 M2 M3	
CHOC FOIA	L1		PHH2 B1 B2 B3	
			S1 W1 W2 W3	
			CH1 CH2 L1	
is an objective of the County Donegal Development Plan 2012-2018 to prepare a	PHH1 B1 B2 B3	O-7, NH-P-13, BH-P-10	C1 M1 M2 M3	
nteractions with architectural designations: Survey of area not yet published t is an objective of the County Donegal Development Plan 2012-2018 to prepare a cé an Bhuna Bhig (Embarkation Point for 21,23)	PHH1 B1 B2 B3 L1	O-7, NH-P-13, BH-P-10		
t is an objective of the County Donegal Development Plan 2012-2018 to prepare a Cé an Bhuna Bhig (Embarkation Point for 21,23) Potential conflict with Gweedore Bay and Islands SAC (001141) and West Donegal on the control of the c	PHH1 B1 B2 B3 L1 Coast SPA (004150) Natura 2000 Site		C1 M1 M2 M3 PHH2 B1 B2 B3 S1 W1 W2 W3 CH1 CH2 L1	
t is an objective of the County Donegal Development Plan 2012-2018 to prepare a Sé an Bhuna Bhig (Embarkation Point for 21,23) Totential conflict with Gweedore Bay and Islands SAC (001141) and West Donegal onteractions with architectural designations: Survey of area not yet published at is an objective of the County Donegal Development Plan 2012-2018 to prepare a	PHH1 B1 B2 B3 L1 Coast SPA (004150) Natura 2000 Site		C1 M1 M2 M3 PHH2 B1 B2 B3 S1 W1 W2 W3 CH1 CH2 L1	
t is an objective of the County Donegal Development Plan 2012-2018 to prepare a de an Bhuna Bhig (Embarkation Point for 21,23) otential conflict with Gweedore Bay and Islands SAC (001141) and West Donegal on teractions with architectural designations: Survey of area not yet published it is an objective of the County Donegal Development Plan 2012-2018 to prepare a	PHH1 B1 B2 B3 L1 Coast SPA (004150) Natura 2000 Site Landscape Character Assessment (Objective NH-		C1 M1 M2 M3 PHH2 B1 B2 B3 S1 W1 W2 W3 CH1 CH2 L1	
t is an objective of the County Donegal Development Plan 2012-2018 to prepare a de an Bhuna Bhig (Embarkation Point for 21,23) otential conflict with Gweedore Bay and Islands SAC (001141) and West Donegal on teractions with architectural designations: Survey of area not yet published it is an objective of the County Donegal Development Plan 2012-2018 to prepare a	PHH1 B1 B2 B3 L1 Coast SPA (004150) Natura 2000 Site Landscape Character Assessment (Objective NH-PHH1 B1 B2 B3		C1 M1 M2 M3 PHH2 B1 B2 B3 S1 W1 W2 W3 CH1 CH2 L1	
t is an objective of the County Donegal Development Plan 2012-2018 to prepare a de an Bhuna Bhig (Embarkation Point for 21,23) otential conflict with Gweedore Bay and Islands SAC (001141) and West Donegal on teractions with architectural designations: Survey of area not yet published it is an objective of the County Donegal Development Plan 2012-2018 to prepare a	PHH1 B1 B2 B3 L1 Coast SPA (004150) Natura 2000 Site Landscape Character Assessment (Objective NH-PHH1 B1 B2 B3		C1 M1 M2 M3 PHH2 B1 B2 B3 S1 W1 W2 W3 CH1 CH2 L1	
t is an objective of the County Donegal Development Plan 2012-2018 to prepare a Cé an Bhuna Bhig (Embarkation Point for 21,23) Potential conflict with Gweedore Bay and Islands SAC (001141) and West Donegal on the county architectural designations: Survey of area not yet published to is an objective of the County Donegal Development Plan 2012-2018 to prepare a Gabhla Potential conflict with Gweedore Bay and Islands SAC (001141) and West Donegal Contential conflict with Gweedore Bay and Islands SAC (001141) and West Donegal Contential conflict with Gweedore Bay and Islands SAC (001141) and West Donegal Contential conflict with Gweedore Bay and Islands SAC (001141) and West Donegal Contential conflict with Gweedore Bay and Islands SAC (001141) and West Donegal Contential conflict with Gweedore Bay and Islands SAC (001141) and West Donegal Contential conflict with Gweedore Bay and Islands SAC (001141) and West Donegal Contential conflict with Gweedore Bay and Islands SAC (001141) and West Donegal Contential conflict with Gweedore Bay and Islands SAC (001141) and West Donegal Contential conflict with Gweedore Bay and Islands SAC (001141) and West Donegal Contential conflict with Gweedore Bay and Islands SAC (001141) and West Donegal Contential conflict with Gweedore Bay and Islands SAC (001141) and West Donegal Contential conflict with Gweedore Bay and Islands SAC (001141) and West Donegal Contential conflict with Gweedore Bay and Islands SAC (001141) and West Donegal Contential Contential Conflict with Gweedore Bay and Islands SAC (001141) and West Donegal Contential Contential Conflict with Gweedore Bay and Islands SAC (001141) and West Donegal Contential Conflict With Gweedore Bay and Islands SAC (001141) and West Donegal Contential Conflict With Gweedore Bay and Islands SAC (001141) and West Donegal Contential Conflict With Gweedore Bay and Islands SAC (001141) and West Donegal Contential Conflict With Gweedore Bay and Islands SAC (001141) and West Donegal Contential Conflict With Gweedore Bay and Islands	PHH1 B1 B2 B3 L1 Coast SPA (004150) Natura 2000 Site Landscape Character Assessment (Objective NH-PHH1 B1 B2 B3 L1 Islands SPA (004230) Natura 2000 Site	O-7, NH-P-13, BH-P-10	C1 M1 M2 M3 PHH2 B1 B2 B3 S1 W1 W2 W3 CH1 CH2 L1 C1 M1 M2 M3 PHH2 B1 B2 B3 S1 W1 W2 W3 CH1 CH2 L1	
is an objective of the County Donegal Development Plan 2012-2018 to prepare a de an Bhuna Bhig (Embarkation Point for 21,23) otential conflict with Gweedore Bay and Islands SAC (001141) and West Donegal on the county architectural designations: Survey of area not yet published is an objective of the County Donegal Development Plan 2012-2018 to prepare a diabhla otential conflict with Gweedore Bay and Islands SAC (001141) and West Donegal interactions with architectural designations: Survey of area not yet published is an objective of the County Donegal Development Plan 2012-2018 to prepare a	PHH1 B1 B2 B3 L1 Coast SPA (004150) Natura 2000 Site Landscape Character Assessment (Objective NH-PHH1 B1 B2 B3 L1 Islands SPA (004230) Natura 2000 Site Landscape Character Assessment (Objective NH-	O-7, NH-P-13, BH-P-10	C1 M1 M2 M3 PHH2 B1 B2 B3 S1 W1 W2 W3 CH1 CH2 L1 C1 M1 M2 M3 PHH2 B1 B2 B3 S1 W1 W2 W3 CH1 CH2 L1	
t is an objective of the County Donegal Development Plan 2012-2018 to prepare a de an Bhuna Bhig (Embarkation Point for 21,23) otential conflict with Gweedore Bay and Islands SAC (001141) and West Donegal of the teractions with architectural designations: Survey of area not yet published to it is an objective of the County Donegal Development Plan 2012-2018 to prepare a diabhla otential conflict with Gweedore Bay and Islands SAC (001141) and West Donegal Interactions with architectural designations: Survey of area not yet published to it is an objective of the County Donegal Development Plan 2012-2018 to prepare a diabhla to it is an objective of the County Donegal Development Plan 2012-2018 to prepare a	PHH1 B1 B2 B3 L1 Coast SPA (004150) Natura 2000 Site Landscape Character Assessment (Objective NH-PHH1 B1 B2 B3 L1 Islands SPA (004230) Natura 2000 Site Landscape Character Assessment (Objective NH-PHH1 B1 B2 B3	O-7, NH-P-13, BH-P-10	C1 M1 M2 M3 PHH2 B1 B2 B3 S1 W1 W2 W3 CH1 CH2 L1 C1 M1 M2 M3 PHH2 B1 B2 B3 S1 W1 W2 W3 CH1 CH2 L1 C1 M1 M2 M3	
t is an objective of the County Donegal Development Plan 2012-2018 to prepare a de an Bhuna Bhig (Embarkation Point for 21,23) otential conflict with Gweedore Bay and Islands SAC (001141) and West Donegal of the teractions with architectural designations: Survey of area not yet published to it is an objective of the County Donegal Development Plan 2012-2018 to prepare a diabhla otential conflict with Gweedore Bay and Islands SAC (001141) and West Donegal Interactions with architectural designations: Survey of area not yet published to it is an objective of the County Donegal Development Plan 2012-2018 to prepare a diabhla to it is an objective of the County Donegal Development Plan 2012-2018 to prepare a	PHH1 B1 B2 B3 L1 Coast SPA (004150) Natura 2000 Site Landscape Character Assessment (Objective NH-PHH1 B1 B2 B3 L1 Islands SPA (004230) Natura 2000 Site Landscape Character Assessment (Objective NH-	O-7, NH-P-13, BH-P-10	C1 M1 M2 M3 PHH2 B1 B2 B3 S1 W1 W2 W3 CH1 CH2 L1 C1 M1 M2 M3 PHH2 B1 B2 B3 S1 W1 W2 W3 CH1 CH2 L1	
is an objective of the County Donegal Development Plan 2012-2018 to prepare a defan Bhuna Bhig (Embarkation Point for 21,23) otential conflict with Gweedore Bay and Islands SAC (001141) and West Donegal of the county Bonegal Development Plan 2012-2018 to prepare a diabhla otential conflict with Gweedore Bay and Islands SAC (001141) and West Donegal Development Plan 2012-2018 to prepare a diabhla otential conflict with Gweedore Bay and Islands SAC (001141) and West Donegal Development Plan 2012-2018 to prepare a diabhla of the County Donegal Development Plan 2012-2018 to prepare a diabhla objective of the County Donegal Development Plan 2012-2018 to prepare a	PHH1 B1 B2 B3 L1 Coast SPA (004150) Natura 2000 Site Landscape Character Assessment (Objective NH-PHH1 B1 B2 B3 L1 Islands SPA (004230) Natura 2000 Site Landscape Character Assessment (Objective NH-PHH1 B1 B2 B3	O-7, NH-P-13, BH-P-10	C1 M1 M2 M3 PHH2 B1 B2 B3 S1 W1 W2 W3 CH1 CH2 L1 C1 M1 M2 M3 PHH2 B1 B2 B3 S1 W1 W2 W3 CH1 CH2 L1 C1 M1 M2 M3 PHH2 B1 B2 B3 S1 W1 W2 W3 CH1 CH2 L1	
t is an objective of the County Donegal Development Plan 2012-2018 to prepare a Sé an Bhuna Bhig (Embarkation Point for 21,23) Totential conflict with Gweedore Bay and Islands SAC (001141) and West Donegal on the county architectural designations: Survey of area not yet published to is an objective of the County Donegal Development Plan 2012-2018 to prepare a Gabhla Totential conflict with Gweedore Bay and Islands SAC (001141) and West Donegal Dotential conflict with Gweedore Bay and Islands SAC (001141) and West Donegal Dotential conflict with Gweedore Bay and Islands SAC (001141) and West Donegal Dotential conflict with Gweedore Bay and Islands SAC (001141) and West Donegal Dotential conflict with Gweedore Bay and Islands SAC (001141) and West Donegal Dotential conflict with Gweedore Bay and Islands SAC (001141) and West Donegal Dotential conflict with Gweedore Bay and Islands SAC (001141) and West Donegal Dotential conflict with Gweedore Bay and Islands SAC (001141) and West Donegal Dotential conflict with Gweedore Bay and Islands SAC (001141) and West Donegal Dotential conflict with Gweedore Bay and Islands SAC (001141) and West Donegal Dotential Conflict with Gweedore Bay and Islands SAC (001141) and West Donegal Dotential Conflict with Gweedore Bay and Islands SAC (001141) and West Donegal Dotential Conflict with Gweedore Bay and Islands SAC (001141) and West Donegal Dotential Conflict with Gweedore Bay and Islands SAC (001141) and West Donegal Dotential Conflict with Gweedore Bay and Islands SAC (001141) and West Donegal Dotential Conflict with Gweedore Bay and Islands SAC (001141) and West Donegal Dotential Conflict with Gweedore Bay and Islands SAC (001141) and West Donegal Dotential Conflict With Gweedore Bay and Islands SAC (001141) and West Donegal Dotential Conflict With Gweedore Bay and Islands SAC (001141) and West Donegal Dotential Conflict With Gweedore Bay and Islands SAC (001141) and West Donegal Dotential Conflict With Gweedore Bay and Islands SAC (001141) and West Donegal Dotential Co	PHH1 B1 B2 B3 L1 Coast SPA (004150) Natura 2000 Site Landscape Character Assessment (Objective NH-PHH1 B1 B2 B3 L1 Islands SPA (004230) Natura 2000 Site Landscape Character Assessment (Objective NH-PHH1 B1 B2 B3 L1 PHH1 B1 B2 B3 L1	O-7, NH-P-13, BH-P-10	C1 M1 M2 M3 PHH2 B1 B2 B3 S1 W1 W2 W3 CH1 CH2 L1 C1 M1 M2 M3 PHH2 B1 B2 B3 S1 W1 W2 W3 CH1 CH2 L1 C1 M1 M2 M3 PHH2 B1 B2 B3 S1 W1 W2 W3 CH1 CH2 L1	

	Likely to Improve	Probable Conflict	Potential	No Likely
	status of SEOs	with status of	Conflict with	interaction with
		SEOs - unlikely to	status of SEOs-	status of SEOs
		be mitigated '	likely to be	
			mitigated	
é Ailt an Chorráin (Embarkation Point for 25,26)	PHH1 B1 B2 B3		C1 M1 M2 M3	
, ,	L1		PHH2 B1 B2 B3	
			S1 W1 W2 W3	
			CH1 CH2 L1	
otential conflict with Rutland Island and Sound SAC (002283), Illanacrone and Inishkeeragh SPA (0 nteractions with architectural designations: Survey of area not yet published t is an objective of the County Donegal Development Plan 2012-2018 to prepare a Landscape Chara	,	O-7 NH-P-13 RH-P-10	1)	
nis Fraoigh	PHH1 B1 B2 B3		C1 M1 M2 M3	
ins rradigii	L1		PHH2 B1 B2 B3	
			S1 W1 W2 W3	
			CH1 CH2 L1	
Potential conflict with Rutland Island and Sound SAC (002283), Illanacrone and Inishkeeragh SPA (0 nteractions with architectural designations: Survey of area not yet published t is an objective of the County Donegal Development Plan 2012-2018 to prepare a Landscape Chara	acter Assessment (Objective NH-C	O-7, NH-P-13, BH-P-10		
Árainn Mhór	PHH1 B1 B2 B3		C1 M1 M2 M3	
	L1		PHH2 B1 B2 B3	
			S1 W1 W2 W3	
			CH1 L1	
Potential conflict with Rutland Island and Sound SAC (002283), Illanacrone and Inishkeeragh SPA (0 t is an objective of the County Donegal Development Plan 2012-2018 to prepare a Landscape Chara	acter Assessment (Objective NH-C	O-7, NH-P-13, BH-P-10		
Narin-Portnoo Strand	PHH1 B1 B2 B3		C1 M1 M2 M3	
	L1		PHH2 B1 B2 B3	
			S1 W1 W2 W3	
			CH1 CH2 L1	
Potential conflict with West of Ardara/Maas Road SAC (000197) and Inishkeel SPA (004116) Natura interactions with RPM:DG064-007, Church, DG064-008 Standing stone, DG064-007001 Graveyard interactions with architectural designations: Survey of area not yet published it is an objective of the County Donegal Development Plan 2012-2018 to prepare a Landscape Chara	acter Assessment (Objective NH-0	O-7, NH-P-13, BH-P-10		
Malaidh Ghleann Gheis	PHH1		C1 M1 M2 M3	
	B1 B2 B3 L1		PHH2 B1 B2 B3	
			S1 W1 W2 W3	
			CH1 CH2 L1	
Potential conflict with Slieve Tooey/Toormore Island/Loughros Beg SAC (000190) and West Donegal nteractions with architectural designations: Survey of area not yet published t is an objective of the County Donegal Development Plan 2012-2018 to prepare a Landscape Chara	, ,))	

Detailed Assessment of candidate Discovery Points and E	mharkment Points	THE STATE OF THE S		
Detailed Assessment of Candidate Discovery Points and E		Probable Conflict	Dotontial	No Likely
	Likely to <u>Improve</u>		Potential	
	status of SEOs	with status of	Conflict with	interaction with
		SEOs - unlikely to	status of SEOs-	status of SEOs
		be mitigated	likely to be	
			mitigated	
Málainn Bhig	PHH1 B1 B2 B3		C1 M1 M2 M3	
	L1		PHH2 B1 B2 B3	
			S1 W1 W2 W3	
			CH1 CH2 L1	
Potential conflict with Slieve League SAC (000189) and West Donegal Co	ast SPA (004150) Natura 2000 Site			
Interactions with RPM:DG089-016 Standing Stone	,			
Interactions with architectural designations: Survey of area not yet publi	shed			
It is an objective of the County Donegal Development Plan 2012-2018 to		O-7. NH-P-13. BH-P-10))	
Sliabh Liag	PHH1 B1 B2 B3		C1 M1 M2 M3	
Mabii Liag	L1		PHH2B1 B2 B3	
			S1 W1 W2 W3	
			CH1 L1	
D-11'-1			CHILI	
Potential conflict with Slieve League SAC (000189) and West Donegal C		0 = 101 0 40 011 0 44	• •	
It is an objective of the County Donegal Development Plan 2012-2018 to		J-/, NH-P-13, BH-P-10		Т
Cionn Mhucrois	PHH1 B1 B2 B3		C1 M1 M2 M3	
	L1		PHH2 B1 B2 B3	
			S1 W1 W2 W3	
			CH1 L1	
Potential conflict with Slieve League SAC (000189) and West Donegal C	past SPA (004150) Natura 2000 Site			
It is an objective of the County Donegal Development Plan 2012-2018 to	prepare a Landscape Character Assessment (Objective NH-C	D-7, NH-P-13, BH-P-10	0)	
Bá Fhionntrá	PHH1 B1 B2 B3		C1 M1 M2 M3	
	L1		PHH2 B1 B2 B3	
			S1 W1 W2 W3	
			CH1 L1	
Potential conflict with St. Johns Point SAC (000191), Inishduff SPA (004:	55) Natura 2000 site			
It is an objective of the County Donegal Development Plan 2012-2018 to		7_7 NH_D_13 RH_D_1(1)	
Mountcharles Pier	PHH1 B1 B2 B3		C1 M1 M2 M3	
Mountaines Pier			PHH2 B1 B2 B3	
	CH1 L1			
			S1 W1 W2 W3	
			CH1 L1	
Potential conflict with Donegal Bay (Murvagh) SAC (000133) and Doneg	ai Bay SPA (004151) Natura 2000 Site			
Interactions with architectural designations: Salthill Pier (40909908)				
It is an objective of the County Donegal Development Plan 2012-2018 to		<u> </u>		r
Murvagh Beach	PHH1 B1 B2 B3		C1 M1 M2 M3	
	L1		PHH2 B1 B2 B3	
			S1 W1 W2 W3	
			CH1 L1	
Potential conflict with Donegal Bay (Murvagh) SAC (000133) and Doneg	al Bay SPA (004151) Natura 2000 Site	1	1	ı
It is an objective of the County Donegal Development Plan 2012-2018 to		7-7 NH-P-13 RH-P-10	וו	
to an objective of the county bonegal bevelopment fall 2012 2010 to	prepare a Lariascape character rissessificite (Objective III)	<i>- , , , , , , , , , , , , , , , , , , ,</i>	· ,	

Detailed Assessment of candidate Discovery Points and Embarkmen	t Points			
	Likely to <u>Improve</u> status of SEOs	Probable <u>Conflict</u> with status of SEOs - unlikely to be mitigated	Potential Conflict with status of SEOs-likely to be mitigated	No Likely interaction with status of SEOs
Rossnowlagh Beach	PHH1 B1 B2 B3 L1		C1 M1 M2 M3 PHH2 B1 B2 B3 S1 W1 W2 W3 CH1 L1	
Potential conflict with Donegal Bay (Murvagh) SAC (000133) and Donegal Bay SPA (00 It is an objective of the County Donegal Development Plan 2012-2018 to prepare a La		O-7, NH-P-13, BH-P-10))	
Tullan Strand	PHH1 B1 B2 B3 CH1 L1		C1 M1 M2 M3 PHH2 B1 B2 B3 S1 W1 W2 W3 CH1 L1	
			CHILI	

Sligo		
Mullaghmore Head	PHH1 B1 B2 B3	C1 M1 M2 M3
•	L1	PHH2 B1 B2 B3
		S1 W1 W2 W3
		CH1 L1
Potential conflict with Bunduff Lough and Donegal Bay SPA (004151) Natura 2000 Site		·
Interactions with designated Visually Vulnerable Features, Sensitive Rural Landscape an		
Streedagh Beach	PHH1 B1 B2 B3	C1 M1 M2 M3
	L1	PHH2 B1 B2 B3
		S1 W1 W2 W3
		CH1 L1
Potential conflict with Streedagh Point Dunes SAC (001680), Inishmurray SPA (004068) Interactions with designated Visually Vulnerable Features and Sensitive Rural Landscape		
Rosses Point	PHH1 B1 B2 B3	C1 M1 M2 M3
	L1	PHH2 B1 B2 B3
		S1 W1 W2 W3
		CH1 L1
Potential conflict with Cummeen Strand/Drumcliff Bay (Sligo Bay) SAC (000627), Cumm (00627)	een Strand SPA (004035) SAC Natura 2000 Site	
Interactions with designated Visually Vulnerable Features		
Strandhill Beach	PHH1 B1 B2 B3	C1 M1 M2 M3
	L1	PHH2 B1 B2 B3
		S1 W1 W2 W3
D. L. L'- d' - L. 'H. C Chan d/D l'ff D (Cl' - D) CAC (000C37). D. ll.	- dava Dava CDA (00.4130) National 2000 City	CH1 L1
Potential conflict with Cummeen Strand/Drumcliff Bay (Sligo Bay) SAC (000627), Ballysa Interactions with designated Visually Vulnerable Features and Sensitive Rural Landscape	e	
Aughris Head	PHH1 B1 B2 B3	C1 M1 M2 M3
	L1	PHH2 B1 B2 B3
		S1 W1 W2 W3
		CH1 CH2 L1
Potential conflict with Knockalongry and Knockachree Cliffs SAC (001669), Aughris Head Interactions with Polllachurry Pier (32401210)		
Interactions with designated Visually Vulnerable Features, Sensitive Rural Landscape and	PHH1 B1 B2 B3	C1 M1 M2 M3
Easky Beach	L1	PHH2 B1 B2 B3
	L1	S1 W1 W2 W3
		CH1 L1
Potential conflict with Killala Bay/Moy Estuary SPA (004036), Aughris Head SPA (004133 Interactions with RPM:SL11-100 Midden and SL11-020 Castle-Tower	3) Natura 2000 Site	CHILLI
Interactions with designated Visually Vulnerable Features, Sensitive Rural Landscape an	nd designated Scenic Routes	
Inishcrone Pier	PHH1 B1B2 B3	C1 M1 M2 M3
	L1	PHH2 B1 B2 B3
		S1 W1 W2 W3
		CH1 CH2 L1
		CIT CITE ET

PHH B1 B2 B3		scape	
Ballina Quay PHH1 B1 B2 B3 L1 C1 M1 M2 M3 S1 W1 W2 W3 CH1 L1 PhH2 B1 B2 B3 S1 W1 W2 W3 CH1 CH2 L1 PhH2 B1 B2 B3 S1 W1 W2 W3 CH1 CH2 L1 PhH2 B1 B2 B3 S1 W1 W2 W3 CH1 CH2 L1 PhH2 B1 B2 B3 S1 W1 W2 W3 CH1 CH2 L1 PhH2 B1 B2 B3 S1 W1 W2 W3 CH1 CH2 L1 PhH2 B1 B2 B3 S1 W1 W2 W3 CH1 CH2 L1 PhH2 B1 B2 B3 S1 W1 W2 W3 CH1 CH2 L1 PhH2 B1 B2 B3 S1 W1 W2 W3 CH1 CH2 L1 PhH2 B1 B2 B3 S1 W1 W2 W3 CH1 CH2 L1 PhH2 B1 B2 B3 S1 W1 W2 W3 CH1 CH2 L1 PhH2 B1 B2 B3 S1 W1 W2 W3 CH1 CH2 L1 PhH2 B1 B2 B3 S1 W1 W2 W3 CH1 CH2 L1 PhH2 B1 B2 B3 C1 M1 M2 M3 PhH2 B1 B2 B3 S1 W1 W2 W3 CH1 CH2 L1 PhH2 B1 B2 B3 C1 M1 M2 M3 PhH2 B1 B2 B3 S1 W1 W2 W3 CH1 CH2 L1 PhH2 B1 B2 B3 C1 M1 M2 M3 PhH2 B1 B2 B3 S1 W1 W2 W3 CH1 CH2 L1 PhH2 B1 B2 B3 S1 W1 W2 W3 CH1 CH2 L1 PhH2 B1 B2 B3 S1 W1 W2 W3 CH1 CH2 L1 PhH2 B1 B2 B3 S1 W1 W2 W3 CH1 CH2 L1 PhH2 B1 B2 B3 S1 W1 W2 W3 CH1 CH2 L1 PhH2 B1 B2 B3 S1 W1 W2 W3 CH1 CH2 L1 PhH2 B1 B2 B3 S1 W1 W2 W3 CH1 CH2 L1 PhH2 B1 B2 B3 S1 W1 W2 W3 CH1 CH2 L1 PhH2 B1 B2 B3 S1 W1 W2 W3 CH1 CH2 L1 PhH2 B1 B2 B3 S1 W1 W2 W3 CH1 CH2 L1 PhH2 B1 B2 B3 S1 W1 W2 W3 CH1 CH2 L1 PhH2 B1 B2 B3 S1 W1 W2 W3 CH1 CH2 L1 PhH2 B1 B2 B3 S1 W1 W2 W3 CH1 CH2 L1 PhH2 B1 B2 B3 S1 W1 W2 W3 CH1 CH2 L1 PhH2 B1 B2 B3 S1 W1 W2 W3 CH1 CH2 L1 PhH2 B1 B2 B3 S1 W1 W2 W3 CH1 CH2 L1 PhH2 B1 B2 B3 S1 W1 W2 W3 CH1 CH2 L1 PhH2 B1 B2 B3 S1 W1 W2 W3 CH1 CH2 L1 PhH2 B1	Mayo		
Potential conflict with Killala Bay/Moy Estuary SAC (000458) and Killala Bay/Moy Estuary SPA (004036) Interactions with landscape designations: Vulnerable Areas – Coastline, River Banks and Lake Shorelines and designated Scenic Routes (III BI B B B B B B B B B B B B B B B B	Ballina Quay	PHH1 B1 B2 B3	C1 M1 M2 M3
Potential conflict with Killala Bay/Moy Estuary SAC (000458) and Killala Bay/Moy Estuary SPA (004036) Interactions with landscape designations: Vulnerable Areas – Coastline, River Banks and Lake Shorelines and designated Scenic Routes Gillala Quay PHH1 B1 B2 B3 L1 C1 M1 M2 M3 PHH2 B1 B2 B3 S1 W1 W2 W3 C1 M1 M2 M3 PHH2 B1 B2 B3 S1 W1 W2 W3 C1 M1 M2 M3 PHH2 B1 B2 B3 S1 W1 W2 W3 C1 M1 M2 M3 C1 M1 M1 M3 C1 M1 M1 M3 C1 M1 M1 M1 M1 C1 M1 M1 M1 M1 C1 M1 M1 M1 M1 C1 M1 M1 M1	• ,	L1	
Potential conflict with Killala Bay/Moy Estuary SAC (000458) and Killala Bay/Moy Estuary SPA (004036) Cillala Quay Potential conflict with Aidacape designations: Vulnerable Areas – Coastline, River Banks and Lake Shorelines and designated Scenic Routes Cillala Quay PHH1 B1 B2 B3 C1 M1 M2 M3 PHH2 B1 B2 B3 S1 W1 W2 W3 CH1 L1 PHH1 B1 B2 B3 C1 M1 M2 M3 CH1 L1 PHH2 B1 B2 B3 S1 W1 W2 W3 CH1 L1 PHH1 B1 B2 B3 C1 M1 M2 M3 FHH2 B1 B2 B3 S1 W1 W2 W3 CH1 L1 Potential conflict with Lackan Saltmarsh and Kilcummin Head SAC (00516) and Killala Bay/Moy Estuary SPA (004036) Natura 2000 Site Interactions with landscape designations: Vulnerable Areas – Coastline, River Banks and Lake Shorelines and designated Scenic Routes PHH1 B1 B2 B3 C1 M1 M2 M3 FHH2 B1 B2 B3 S1 W1 W2 W3 CH1 L1 Potential conflict with Glenamoy Bog Complex SAC (000500) and Killala Bay/Moy Estuary SPA (004036) Natura 2000 Site Interactions with Glenamoy Bog Complex SAC (000500) and Killala Bay/Moy Estuary SPA (004036) Natura 2000 Site Interactions with RPM:MA007-077001 Barrow, MA007-07002 Barrow, MA007-001001 Promontory fort – coastal, MA007-001002, Building, MA007-001003 Mound, MA007-002002 Altar, MA007-002004 Penitential station, MA007-002005 Penitential station, MA007-002006 Penitential station, MA007-002007 Mound MA007-002000 Cass-slab, MA007-002009 Cross-slab, MA007-003 Promontory fort – coastal, MA007-004001 Ritual site – holy well, MA007-004002 Penitential station, MA007-004001 Ritual site – holy well, MA007-004002 Penitential station, MA007-004001 Ritual site – holy well, MA007-004002 Penitential station, MA007-004001 Ritual site – holy well, MA007-004002 Penitential station, MA007-004001 Ritual site – holy well, MA007-004002 Penitential station, MA007-004001 Ritual site – holy well, MA007-004002 Penitential station, MA007-004001 Ritual site – holy well, MA007-004002 Penitential station, MA007-004001 Ritual site – holy well, MA007-004002 Penitential station, MA007-004001 Ritual site – holy well, MA007-004002 Penitential station, M			S1 W1 W2 W3
interactions with landscape designations: Vulnerable Areas – Coastline, River Banks and Lake Shorelines and designated Scenic Routes Ci M1 M2 M3 PHH2 B1 B2 B3 S1 W1 W2 W3 CH1 L1 Protential conflict with Killala Bay/Moy Estuary SAC (000458) and Killala Bay/Moy Estuary SPA (004036) Interactions with landscape designations: Vulnerable Areas – Coastline, River Banks and Lake Shorelines and designated Scenic Routes Lackan Strand PhH1 B1 B2 B3 C1 M1 M2 M3 PHH2 B1 B2 B3 S1 W1 W2 W3 CH1 L1 PhH2 B1 B2 B3 S1 W1 W2 W3 CH1 L1 PhH2 B1 B2 B3 S1 W1 W2 W3 CH1 L1 PhH2 B1 B2 B3 S1 W1 W2 W3 CH1 L1 PhH2 B1 B2 B3 S1 W1 W2 W3 CH1 L1 PhH2 B1 B2 B3 S1 W1 W2 W3 CH1 L1 PhH2 B1 B2 B3 S1 W1 W2 W3 CH1 L1 PhH2 B1 B2 B3 S1 W1 W2 W3 CH1 L1 PhH2 B1 B2 B3 S1 W1 W2 W3 CH1 L1 PhH2 B1 B2 B3 S1 W1 W2 W3 CH1 CH1 CH2 L1 PhH2 B1 B2 B3 S1 W1 W2 W3 CH1 CH2 L1 PhH2 B1 B2 B3 S1 W1 W2 W3 CH1 CH2 L1 PhH2 B1 B2 B3 S1 W1 W2 W3 CH1 CH2 L1 PhH2 B1 B2 B3 S1 W1 W2 W3 CH1 CH2 L1 PhH2 B1 B2 B3 S1 W1 W2 W3 CH1 CH2 L1 PhH2 B1 B2 B3 S1 W1 W2 W3 CH1 CH2 L1 PhH2 B1 B2 B3 S1 W1 W2 W3 CH1 CH2 L1 PhH2 B1 B2 B3 S1 W1 W2 W3 CH1 CH2 L1 PhH2 B1 B2 B3 S1 W1 W2 W3 CH1 CH2 L1 PhH2 B1 B2 B3 S1 W1 W2 W3 CH1 CH2 L1 PhH2 B1 B2 B3 S1 W1 W2 W3 CH1 CH2 L1 PhH2 B1 B2 B3 S1 W1 W2 W3 CH1 CH2 L1 PhH2 B1 B2 B3 S1 W1 W2 W3 CH1 L1 PhH2 B1 B2 B3 S1 W1 W2 W3 CH1 L1 PhH2 B1 B2 B3 S1 W1 W2 W3 CH1 L1 PhH2 B1 B2 B3 S1 W1 W2 W3 CH1 L1 PhH2 B1 B2 B3 S1 W1 W2 W3 CH1 L1 PhH2 B1 B2 B3 S1 W1 W2 W3 CH1 L1 PhH2 B1 B2 B3 S1 W1 W2 W3 CH1 L1 PhH2 B1 B2 B3 S1 W1 W2 W3 CH1 L1 PhH2 B1 B2 B3 S1 W1 W2 W3 CH1 L1 PhH2 B1 B2 B3 S1 W1 W2 W3 CH1 L1 PhH2 B1 B2 B3 S1 W1 W2 W3 CH1 L1 PhH2 B1 B2 B3 S1 W1 W2 W3			CH1 L1
interactions with landscape designations: Vulnerable Areas – Coastline, River Banks and Lake Shorelines and designated Scenic Routes Ci M1 M2 M3 PHH2 B1 B2 B3 S1 W1 W2 W3 CH1 L1 Protential conflict with Killala Bay/Moy Estuary SAC (000458) and Killala Bay/Moy Estuary SPA (004036) Interactions with landscape designations: Vulnerable Areas – Coastline, River Banks and Lake Shorelines and designated Scenic Routes Lackan Strand PhH1 B1 B2 B3 C1 M1 M2 M3 PHH2 B1 B2 B3 S1 W1 W2 W3 CH1 L1 PhH2 B1 B2 B3 S1 W1 W2 W3 CH1 L1 PhH2 B1 B2 B3 S1 W1 W2 W3 CH1 L1 PhH2 B1 B2 B3 S1 W1 W2 W3 CH1 L1 PhH2 B1 B2 B3 S1 W1 W2 W3 CH1 L1 PhH2 B1 B2 B3 S1 W1 W2 W3 CH1 L1 PhH2 B1 B2 B3 S1 W1 W2 W3 CH1 L1 PhH2 B1 B2 B3 S1 W1 W2 W3 CH1 L1 PhH2 B1 B2 B3 S1 W1 W2 W3 CH1 L1 PhH2 B1 B2 B3 S1 W1 W2 W3 CH1 CH1 CH2 L1 PhH2 B1 B2 B3 S1 W1 W2 W3 CH1 CH2 L1 PhH2 B1 B2 B3 S1 W1 W2 W3 CH1 CH2 L1 PhH2 B1 B2 B3 S1 W1 W2 W3 CH1 CH2 L1 PhH2 B1 B2 B3 S1 W1 W2 W3 CH1 CH2 L1 PhH2 B1 B2 B3 S1 W1 W2 W3 CH1 CH2 L1 PhH2 B1 B2 B3 S1 W1 W2 W3 CH1 CH2 L1 PhH2 B1 B2 B3 S1 W1 W2 W3 CH1 CH2 L1 PhH2 B1 B2 B3 S1 W1 W2 W3 CH1 CH2 L1 PhH2 B1 B2 B3 S1 W1 W2 W3 CH1 CH2 L1 PhH2 B1 B2 B3 S1 W1 W2 W3 CH1 CH2 L1 PhH2 B1 B2 B3 S1 W1 W2 W3 CH1 CH2 L1 PhH2 B1 B2 B3 S1 W1 W2 W3 CH1 CH2 L1 PhH2 B1 B2 B3 S1 W1 W2 W3 CH1 L1 PhH2 B1 B2 B3 S1 W1 W2 W3 CH1 L1 PhH2 B1 B2 B3 S1 W1 W2 W3 CH1 L1 PhH2 B1 B2 B3 S1 W1 W2 W3 CH1 L1 PhH2 B1 B2 B3 S1 W1 W2 W3 CH1 L1 PhH2 B1 B2 B3 S1 W1 W2 W3 CH1 L1 PhH2 B1 B2 B3 S1 W1 W2 W3 CH1 L1 PhH2 B1 B2 B3 S1 W1 W2 W3 CH1 L1 PhH2 B1 B2 B3 S1 W1 W2 W3 CH1 L1 PhH2 B1 B2 B3 S1 W1 W2 W3 CH1 L1 PhH2 B1 B2 B3 S1 W1 W2 W3 CH1 L1 PhH2 B1 B2 B3 S1 W1 W2 W3	Potential conflict with Killala Bay/Moy Estuary SAC (000458) and Killala Bay/Moy Es	stuary SPA (004036)	
Potential conflict with Killala Bay/Moy Estuary SAC (000458) and Killala Bay/Moy Estuary SPA (004036) Interactions with landscape designations: Vulnerable Areas — Coastline, River Banks and Lake Shorelines and designated Scenic Routes Ackan Strand PHH B1 B2 B3 L1 Potential conflict with Lackan Saltmarsh and Kilcummin Head SAC (00516) and Killala Bay/Moy Estuary SPA (004036) Natura 2000 Site Interactions with landscape designations: Vulnerable Areas — Coastline, River Banks and Lake Shorelines and designated Scenic Routes PHH B1 B2 B3 L1 PH	interactions with landscape designations: Vulnerable Areas – Coastline, River Bank	s and Lake Shorelines and designated Scenic Routes	
PHH1 B1 B2 B3 S1 W1 W2 W3 CH1 L1 PHH2 B1 B2 B3 S1 W1 W2 W3 CH1 L1 PHH1 B1 B2 B3 C1 M1 M2 M3 PHH2 B1 B2 B3 S1 W1 W2 W3 CH1 L1 PHH1 B1 B2 B3 L1 PHH1 B1 B2 B3 L1 PHH1 B1 B2 B3 S1 W1 W2 W3 CH1 L1 PHH2 B1 B2 B3 S1 W1 W2 W3 CH1 L1 PHH2 B1 B2 B3 S1 W1 W2 W3 CH1 L1 PHH2 B1 B2 B3 S1 W1 W2 W3 CH1 L1 PHH2 B1 B2 B3 S1 W1 W2 W3 CH1 L1 PHH2 B1 B2 B3 S1 W1 W2 W3 CH1 L1 PHH2 B1 B2 B3 S1 W1 W2 W3 CH1 L1 PHH2 B1 B2 B3 S1 W1 W2 W3 CH1 L1 PHH1 B1 B2 B3 C1 M1 M2 M3 PH12 B1 B2 B3 S1 W1 W2 W3 CH1 L1 PHH1 B1 B2 B3 C1 M1 M2 M3 PH12 B1 B2 B3 S1 W1 W2 W3 CH1 CH2 L1 PHH1 B1 B2 B3 L1 PHH1 B1 B2 B3 L1 PHH2 B1 B2 B3 L1 PHH1 B1 B2 B3 L1 PHH2 B1 B2 B3 S1 W1 W2 W3 CH1 CH2 L1 PHH1 B1 B2 B3 L1 PHH2 B1 B2 B3 S1 W1 W2 W3 CH1 CH2 L1 PHH1 B1 B2 B3 C1 M1 M2 M3 PH12 B1 B2 B3 S1 W1 W2 W3 CH1 CH2 L1 PHH1 B1 B2 B3 C1 M1 M2 M3 PH12 B1 B2 B3 S1 W1 W2 W3 CH1 CH2 L1 PHH1 B1 B2 B3 L1 PHH2 B1 B2 B3 L1 PHH2 B1 B2 B3 L1 PHH1 B1 B2 B3 L1 PHH1 B1 B2 B3 L1 PHH2 B1 B2 B3 S1 W1 W2 W3 CH1 L1 PHH1 B1 B2 B3 L1 PHH2 B1 B2 B3 S1 W1 W2 W3 CH1 L1 PHH1 B1 B2 B3 L1 PHH2 B1 B2 B3 L1 PHH2 B1 B2 B3 S1 W1 W2 W3 CH1 L1 PHH1 B1 B2 B3 L1 PHH2 B1 B2 B3 S1 W1 W2 W3 CH1 L1 PHH2 B1 B2 B3 S1 W1 W2 W3 CH1 L1 PHH1 B1 B2 B3 L1 PHH2 B1 B2 B3 S1 W1 W2 W3 CH1 L1 PHH1 B1 B2 B3 L1 PHH2 B1 B2 B3 S1 W1 W2 W3 CH1 L1 PHH1 B1 B2 B3 L1 PHH2 B1 B2 B3 S1 W1 W2 W3 CH1 L1 PHH2 B1 B2 B3 S1 W1 W2 W3 CH1 L1 PHH2 B1 B2 B3 S1 W1 W2 W3	Killala Quay	PHH1 B1 B2 B3	C1 M1 M2 M3
Potential conflict with Killala Bay/Moy Estuary SAC (000458) and Killala Bay/Moy Estuary SPA (004036) Interactions with landscape designations: Vulnerable Areas – Coastline, River Banks and Lake Shorelines and designated Scenic Routes Ackan Strand PHH1 B1 B2 B3 L1 S1 W1 W2 W3 CH1 L1 PHH2 B1 B2 B3 S1 W1 W2 W3 CH1 L1 PHH1 B1 B2 B3 C1 M1 M2 M3 PHH2 B1 B2 B3 S1 W1 W2 W3 CH1 L1 PHH1 B1 B2 B3 C1 M1 M2 M3 PHH2 B1 B2 B3 S1 W1 W2 W3 CH1 L1 PHH1 B1 B2 B3 C1 M1 M2 M3 PHH2 B1 B2 B3 S1 W1 W2 W3 CH1 CH2 L1 PHH1 B1 B2 B3 C1 M1 M2 M3 PHH2 B1 B2 B3 S1 W1 W2 W3 CH1 CH2 L1 PHH1 B1 B2 B3 C1 M1 M2 M3 PHH2 B1 B2 B3 S1 W1 W2 W3 CH1 CH2 L1 PHH1 B1 B2 B3 C1 M1 M2 M3 PHH2 B1 B2 B3 S1 W1 W2 W3 CH1 CH2 L1 PHH1 B1 B2 B3 S1 W1 W2 W3 CH1 CH2 L1 PHH1 B1 B2 B3 S1 W1 W2 W3 CH1 CH2 L1 PHH1 B1 B2 B3 S1 W1 W2 W3 CH1 CH2 L1 PHH1 B1 B2 B3 S1 W1 W2 W3 CH1 CH2 L1 PHH2 B1 B2 B3 S1 W1 W2 W3 CH1 CH2 L1 PHH2 B1 B2 B3 S1 W1 W2 W3 CH1 CH2 L1 PHH2 B1 B2 B3 S1 W1 W2 W3 CH1 CH2 L1 PHH2 B1 B2 B3 S1 W1 W2 W3 CH1 CH2 L1 PHH2 B1 B2 B3 S1 W1 W2 W3 CH1 CH2 L1 PHH2 B1 B2 B3 S1 W1 W2 W3 CH1 L1 PH2 B1 B2 B3 S1 W1 W2 W3 CH1 L1 PHH2 B1 B2 B3 S1 W1 W2 W3 CH1 L1 PHB2 B1 B2 B3 S1 W1 W2 W3 CH1 L1 PHB2 B1 B2 B3 S1 W1 W2 W3 CH1 L1 PHB2 B1 B2 B3 S1 W1 W2 W3 CH1 L1 PHB2 B1 B2 B3 S1 W1 W2 W3 CH1 L1 PHB2 B1 B2 B3 S1 W1 W2 W3 CH1 L1 PHB2 B1 B2 B3 S1 W1 W2		L1	PHH2 B1 B2 B3
Potential conflict with Killala Bay/Moy Estuary SAC (000458) and Killala Bay/Moy Estuary SPA (004036) Interactions with landscape designations: Vulnerable Areas – Coastline, River Banks and Lake Shorelines and designated Scenic Routes PHH1 B1 B2 B3 L1 PhH2 B1 B2 B3 S1 W1 W2 W3 CH1 L1 Potential conflict with Lackan Saltmarsh and Kilcummin Head SAC (00516) and Killala Bay/Moy Estuary SPA (004036) Natura 2000 Site Interactions with landscape designations: Vulnerable Areas – Coastline, River Banks and Lake Shorelines and designated Scenic Routes PHH1 B1 B2 B3 S1 W1 W2 W3 CH1 L1 PhH2 B1 B2 B3 S1 W1 W2 W3 CH1 CH1 L1 PhH2 B1 B2 B3 S1 W1 W2 W3 CH1 CH2 L1 PhH1 B1 B2 B3 C1 M1 M2 M3 PhH2 B1 B2 B3 S1 W1 W2 W3 CH1 CH2 L1 PhH1 B1 B2 B3 S1 W1 W2 W3 CH1 CH2 L1 PhH1 B1 B2 B3 S1 W1 W2 W3 CH1 CH2 L1 PhH1 B1 B2 B3 S1 W1 W2 W3 CH1 CH2 L1 PhH2 B1 B2 B3 S1 W1 W2 W3 CH1 CH2 L1 PhH2 B1 B2 B3 S1 W1 W2 W3 CH1 CH2 L1 PhH2 B1 B2 B3 S1 W1 W2 W3 CH1 CH2 L1 PhH1 B1 B2 B3 S1 W1 W2 W3 CH1 CH2 L1 PhH1 B1 B2 B3 S1 W1 W2 W3 CH1 CH2 L1 PhH2 B1 B2 B3 S1 W1 W2 W3 CH1 CH2 L1 PhH2 B1 B2 B3 S1 W1 W2 W3 CH1 CH2 L1 PhH2 B1 B2 B3 S1 W1 W2 W3 CH1 CH2 L1 PhH2 B1 B2 B3 S1 W1 W2 W3 CH1 L1 PhH2 B1 B2 B3 S1 W1 W2 W3 CH1 L1 PhH2 B1 B2 B3 S1 W1 W2 W3 CH1 L1 PhH2 B1 B2 B3 S1 W1 W2 W3 CH1 L1 PhH2 B1 B2 B3 S1 W1 W2 W3 CH1 L1 PhH2 B1 B2 B3 S1 W1 W2 W3 CH1 L1 PhH2 B1 B2 B3 S1 W1 W2 W3 CH1 L1 PhH2 B1 B2 B3 S1 W1 W2 W3 CH1 CH2 L1 PhH2 B1 B2 B3 S1 W1 W2 W3 CH1 L1 PhH2 B1 B2 B3 S1 W1 W2 W3 CH1 L1 PhH2 B1 B2 B3 S1 W1 W2 W3 CH1 L1 PhH2 B1 B2 B3 S1 W1 W2 W3 CH1 L1 PhH2 B1 B2 B3 S1 W1 W2 W3 CH1 L1 PhH2 B1 B2 B3 S1 W1 W2 W3 CH1 L1 PhH2 B1 B2 B3 S1 W1 W2 W3 CH1 L1 PhH2 B1 B2 B3 S1 W1 W2 W3 CH1 L1 PhH2 B1 B2 B3 S1 W1 W2 W3 CH1 L1 PhH2 B1 B2 B3 S1 W1 W2 W3 CH1 L1 PhH2 B1 B2 B3 S1 W1 W2 W3 CH1 L1 PhH2 B1 B2 B3 S1 W1 W2 W3 CH1 L1 PhH2 B1 B2 B3 S1 W1 W2 W3 CH1 L1 PhH2 B1 B2 B3 S1 W1 W2 W3 CH1 L1 PhH2 B1 B2 B3 S1 W1 W2 W3 CH1 L1 CH1 M2 M3 PhH2 B1 B2 B3 S1 W1 W2 W3 CH1 L1 CH1 M2 M3 PhH2 B1 B2 B3 S1 W1 W2 W3 CH1 CH1 M2 M3 PhH2 B1 B2 B3 S1 W1 W2 W3 CH1 CH1 M2 M3 PhH2 B1 B2 B3 S1 W1 W2			S1 W1 W2 W3
Interactions with landscape designations: Vulnerable Areas – Coastline, River Banks and Lake Shorelines and designated Scenic Routes Lackan Strand PHH1 B1 B2 B3 L1 C1 M1 M2 M3 PHH2 B1 B2 B3 S1 W1 W2 W3 CH1 L1 Potential conflict with Lackan Saltmarsh and Kilcummin Head SAC (00516) and Killala Bay/Moy Estuary SPA (004036) Natura 2000 Site Interactions with landscape designations: Vulnerable Areas – Coastline, River Banks and Lake Shorelines and designated Scenic Routes Downpatrick Head PHH1 B1 B2 B3 L1 C1 M1 M2 M3 PHH2 B1 B2 B3 S1 W1 W2 W3			CH1 L1
Interactions with landscape designations: Vulnerable Areas – Coastline, River Banks and Lake Shorelines and designated Scenic Routes Lackan Strand PHH1 B1 B2 B3 L1 C1 M1 M2 M3 PHH2 B1 B2 B3 S1 W1 W2 W3 CH1 L1 Potential conflict with Lackan Saltmarsh and Kilcummin Head SAC (00516) and Killala Bay/Moy Estuary SPA (004036) Natura 2000 Site Interactions with landscape designations: Vulnerable Areas – Coastline, River Banks and Lake Shorelines and designated Scenic Routes Downpatrick Head PHH1 B1 B2 B3 L1 C1 M1 M2 M3 PHH2 B1 B2 B3 S1 W1 W2 W3	Potential conflict with Killala Bay/Moy Estuary SAC (000458) and Killala Bay/Moy Es	stuary SPA (004036)	· · · · · · · · · · · · · · · · · · ·
PhH1 B1 B2 B3 L1 C1 M1 M2 M3 PHH2 B1 B2 B3 St W1 W2 W3 CH1 L1 Potential conflict with Lackan Saltmarsh and Kilcummin Head SAC (00516) and Killala Bay/Moy Estuary SPA (004036) Natura 2000 Site Interactions with landscape designations: Vulnerable Areas – Coastline, River Banks and Lake Shorelines and designated Scenic Routes Potential conflict with Glenamoy Bog Complex SAC (000500) and Killala Bay/Moy Estuary SPA (004036) Natura 2000 Site Interactions with RPM:MA007-007001 Barrow, MA007-007002 Barrow, MA007-001001 Promontory fort – coastal, MA007-001002, Building, MA007-001003 Mound, MA007-002002 Altar, MA007-002008 Enclosure, MA007-002004 Penitential station, MA007-002005 Penitential station, MA007-002006 Pen			
Potential conflict with Lackan Saltmarsh and Kilcummin Head SAC (00516) and Killala Bay/Moy Estuary SPA (004036) Natura 2000 Site Interactions with landscape designations: Vulnerable Areas – Coastline, River Banks and Lake Shorelines and designated Scenic Routes Downpatrick Head PHH1 B1 B2 B3 L1 C1 M1 M2 M3 PHH2 B1 B2 B3 S1 W1 W2 W3 CH1 CH2 L1 Potential conflict with Glenamoy Bog Complex SAC (000500) and Killala Bay/Moy Estuary SPA (004036) Natura 2000 Site Interactions with RPM:MA007-077001 Barrow, MA007-0701002 Promontory fort – coastal, MA007-001002, Building, MA007-001003 Mound, MA007-002002 Altar, MA007-002008 Enclosure, MA007-002009 Cross-slab, MA007-002009 Penitential station, MA007-002006 Penitential station, MA007-002006 Penitential station, MA007-002008 Enclosure, MA007-002009 Cross-slab, MA007-003 Promontory fort – coastal, MA007-004001 Ritual site – holy well, MA007-004002 Penitential station, MA007-002008 Enclosure, MA007-002009 Cross-slab, MA007-003 Promontory fort – coastal, Ma007-004001 Ritual site – holy well, MA007-004002 Penitential station, MA007-005 Penitential station, MA007-0079 Furnace Interactions with architectural designation: Miscellaneous building (31300706) Interactions with architectural designation: Miscellaneous building (31300706) Interactions with andscape designations: Vulnerable Areas – Coastline, River Banks and Lake Shorelines Detential conflict with Glenamoy Bog Complex SAC (000500) and Illanmaster SPA (004074) Natura 2000 Site Interactions with landscape designations: Vulnerable Areas – Coastline, River Banks and Lake Shorelines And Bhinn Bhuí PHH1 B1 B2 B3 L1 C1 M1 M2 M3 PHH2 B1 B2 B3 L1 PHH1 B1 B2 B3 L1 C1 M1 M2 M3 PHH2 B1 B2 B3 S1 W1 W2 W3			C1 M1 M2 M3
CH1 L1 Chotential conflict with Lackan Saltmarsh and Kilcummin Head SAC (00516) and Killala Bay/Moy Estuary SPA (004036) Natura 2000 Site Interactions with landscape designations: Vulnerable Areas – Coastline, River Banks and Lake Shorelines and designated Scenic Routes Downpatrick Head PHH1 B1 B2 B3 L1 PHH1 B1 B2 B3 L1 PHH1 B1 B2 B3 S1 W1 W2 W3 CH1 CH2 L1 Photential conflict with Glenamoy Bog Complex SAC (000500) and Killala Bay/Moy Estuary SPA (004036) Natura 2000 Site Interactions with RPM:MA007-077001 Barrow, MA007-077002 Barrow, MA007-001001 Promontory fort – coastal, MA007-001002, Building, MA007-001003 Mound, MA007-002002 Altar, MA007-002008 Ritual site - holy/saint's stone, MA007-002001 Church, MA007-002004 Penitential station, MA007-002005 Penitential station, MA007-002006 Penitential station, MA007-002008 Penitential station, MA007-002008 Penitential station, MA007-002008 Penitential station, MA007-002008 Penitential station, MA007-004002 Penitential station, MA007-005 Penitential station, MA007-005 Penitential station, MA007-004002 Penitential station, MA007-005 Penitent		L1	PHH2 B1 B2 B3
Potential conflict with Lackan Saltmarsh and Kilcummin Head SAC (00516) and Killala Bay/Moy Estuary SPA (004036) Natura 2000 Site interactions with landscape designations: Vulnerable Areas – Coastline, River Banks and Lake Shorelines and designated Scenic Routes Downpatrick Head PHH1 B1 B2 B3 L1 C1 M1 M2 M3 PHH2 B1 B2 B3 S1 W1 W2 W3 CH1 CH2 L1 Potential conflict with Glenamoy Bog Complex SAC (000500) and Killala Bay/Moy Estuary SPA (004036) Natura 2000 Site interactions with RPM:MA007-077001 Barrow, MA007-077002 Barrow, MA007-001001 Promontory fort – coastal, MA007-001002, Building, MA007-001003 Mound, MA007-002002 Altar, MA007-002008 Enclosure, MA007-002009 Cross-slab, MA007-002004 Penitential station, MA007-002005 Penitential station, MA007-002006 Penitential station, MA007-002008 Enclosure, MA007-002009 Cross-slab, MA007-003 Promontory fort – coastal, MA007-004001 Ritual site - holy well, MA007-004002 Penitential station, MA007-0079 Furnace interactions with architectural designations: Miscellaneous building (31300706) interactions with landscape designations: Vulnerable Areas – Coastline, River Banks and Lake Shorelines Céide Fields PHH1 B1 B2 B3 L1 C1 M1 M2 M3 PH12 B1 B2 B3 S1 W1 W2 W3 CH1 L1 Potential conflict with Glenamoy Bog Complex SAC (000500) and Illanmaster SPA (004074) Natura 2000 Site interactions with landscape designations: Vulnerable Areas – Coastline, River Banks and Lake Shorelines An Bhinn Bhuí PHH1 B1 B2 B3 L1 C1 M1 M2 M3 PH12 B1 B2 B3 S1 W1 W2 W3			S1 W1 W2 W3
nteractions with landscape designations: Vulnerable Areas – Coastline, River Banks and Lake Shorelines and designated Scenic Routes PHH1 B1 B2 B3 L1 C1 M1 M2 M3 PH2 B1 B2 B3 S1 W1 W2 W3 CH1 CH2 L1 Phencion of the Company Bog Complex SAC (000500) and Killala Bay/Moy Estuary SPA (004036) Natura 2000 Site Interactions with RPM:MA007-077001 Barrow, MA007-077002 Barrow, MA007-001001 Promontory fort – coastal, MA007-001002, Building, MA007-001003 Mound, MA007-002002 Altar, MA007-002008 Enclosure, MA007-002001 Church, MA007-002004 Penitential station, MA007-002005 Penitential station, MA007-002006 Penitential station, MA007-002006 Enclosure, MA007-002009 Cross-slab, MA007-002007 fort – coastal, MA007-004001 Ritual site – holy saint's stone, MA007-002007 Mound MA007-0098 Enclosure, MA007-002009 Cross-slab, MA007-002007 fort – coastal, MA007-004001 Ritual site – holy well, MA007-002006 Penitential station, MA007-0099 Furnace Interactions with architectural designation: Miscellaneous building (31300706) Interactions with landscape designations: Vulnerable Areas – Coastline, River Banks and Lake Shorelines PHH1 B1 B2 B3 L1 C1 M1 M2 M3 PH42 B1 B2 B3 S1 W1 W2 W3 C1 M1 M2 M3 PHH2 B1 B2 B3 S1 W1 W2 W3			CH1 L1
Interactions with landscape designations: Vulnerable Areas – Coastline, River Banks and Lake Shorelines and designated Scenic Routes PHH1 B1 B2 B3 L1 PHH2 B1 B2 B3 S1 W1 W2 W3 CH1 CH2 L1 Potential conflict with Glenamoy Bog Complex SAC (000500) and Killala Bay/Moy Estuary SPA (004036) Natura 2000 Site Interactions with RPM:MA007-077001 Barrow, MA007-077002 Barrow, MA007-001001 Promontory fort – coastal, MA007-001002, Building, MA007-001003 Mound, MA007-002002 Altar, MA007-002008 Enclosure, MA007-002009 Cross-slab, MA007-002004 Penitential station, MA007-002005 Penitential station, MA007-002006 Penitential station, MA007-002008 Enclosure, MA007-002009 Cross-slab, MA007-002007 fort – coastal, MA007-004001 Ritual site – holy sell, MA007-002006 Penitential station, MA007-002007 Mound Ma007-0079 Furnace interactions with architectural designation: Miscellaneous building (31300706) interactions with landscape designations: Vulnerable Areas – Coastline, River Banks and Lake Shorelines Céide Fields PHH1 B1 B2 B3 L1 C1 M1 M2 M3 PH42 B1 B2 B3 S1 W1 W2 W3 C1 M1 M2 M3 PH4 B1 B2 B3 L1 C1 M1 M2 M3 PH4 B1 B2 B3 S1 W1 W2 W3 C1 M1 M2 M3 PH4 B1 B2 B3 S1 W1 W2 W3 C1 M1 M2 M3 PH4 B1 B2 B3 S1 W1 W2 W3 C1 M1 M2 M3 PH4 B1 B2 B3 S1 W1 W2 W3 C1 M1 M2 M3 PH4 B1 B2 B3 S1 W1 W2 W3 C1 M1 M2 M3 PH4 B1 B2 B3 S1 W1 W2 W3 C1 M1 M2 M3 PH4 B1 B2 B3 S1 W1 W2 W3 C1 M1 M2 M3 PH4 B1 B2 B3 S1 W1 W2 W3 C1 M1 M2 M3 PH4 B1 B2 B3 S1 W1 W2 W3 C1 M1 M2 W3 C1 M1 M2 W3 C1 M1 M2 M3 C1 M1	Potential conflict with Lackan Saltmarsh and Kilcummin Head SAC (00516) and Killi	ala Bav/Mov Estuary SPA (004036) Natura 2000 Site	
PHH1 B1 B2 B3 L1 C1 M1 M2 M3 PHH2 B1 B2 B3 S1 W1 W2 W3 CH1 CH2 L1 Crotential conflict with Glenamoy Bog Complex SAC (000500) and Killala Bay/Moy Estuary SPA (004036) Natura 2000 Site Interactions with RPM:MA007-077001 Barrow, MA007-077002 Barrow, MA007-001001 Promontory fort – coastal, MA007-001002, Building, MA007-001003 Mound, MA007-002002 Altar, MA007-002003 Ritual site - holy/saint's stone, MA007-002001 Church, MA007-002004 Penitential station, MA007-002005 Penitential station, MA007-002006 Penitential station, MA007-002006 Penitential station, MA007-002008 Enclosure, MA007-002009 Cross-slab, MA007-003 Promontory fort – coastal, MA007-004001 Ritual site - holy well, MA007-004002 Penitential station, MA007-005 Penitential station, MA007-005 Penitential station, MA007-004002 Penitential station, MA007-004002 Penitential station, MA007-004002 Penitential station, MA007-004001 Ritual site - holy well, MA007-004002 Penitential station, MA007-004002 Penitential station, MA007-004001 Ritual site - holy well, MA007-004002 Penitential station,			
Potential conflict with Glenamoy Bog Complex SAC (000500) and Killala Bay/Moy Estuary SPA (004036) Natura 2000 Site Interactions with RPM:MA007-077001 Barrow, MA007-077002 Barrow, MA007-001001 Promontory fort – coastal, MA007-001002, Building, MA007-001003 Mound, MA007-002002 Altar, MA007-002003 Enclosure, MA007-002001 Church, MA007-002004 Penitential station, MA007-002005 Penitential station, MA007-002006 Penitential station, MA007-002008 Enclosure, MA007-002009 Cross-slab, MA007-003 Promontory fort – coastal, MA007-004001 Ritual site – holy well, MA007-004002 Penitential station, MA007-004002 Penitential station, MA007-004002 Penitential station, MA007-004002 Penitential station, MA007-005 Penitential station, MA007-004002 Pen			C1 M1 M2 M3
Protential conflict with Glenamoy Bog Complex SAC (000500) and Killala Bay/Moy Estuary SPA (004036) Natura 2000 Site Interactions with RPM:MA007-077001 Barrow, MA007-077002 Barrow, MA007-001001 Promontory fort — coastal, MA007-001002, Building, MA007-001003 Mound, MA007-002002 Altar, MA007-002003 Ritual site - holy/saint's stone, MA007-002001 Church, MA007-002004 Penitential station, MA007-002005 Penitential station, MA007-002006 Penitential station, MA007-002009 Penitential station, MA007-002009 Penitential station, MA007-004001 Ritual site - holy well, MA007-004002 Penitential station, MA007-005 Penitential station, MA007-0079 Furnace interactions with architectural designation: Miscellaneous building (31300706) Interactions with landscape designations: Vulnerable Areas — Coastline, River Banks and Lake Shorelines Céide Fields PHH1 B1 B2 B3 L1 C1 M1 M2 M3 PHH2 B1 B2 B3 S1 W1 W2 W3 CH1 L1 POtential conflict with Glenamoy Bog Complex SAC (000500) and Illanmaster SPA (004074) Natura 2000 Site interactions with RPM:MA006-031 Habitation Site, MA006-013 Megalithic Court Tomb interactions with landscape designations: Vulnerable Areas — Coastline, River Banks and Lake Shorelines An Bhinn Bhuí PHH1 B1 B2 B3 L1 C1 M1 M2 M3 PHH2 B1 B2 B3 S1 W1 W2 W3			
CH1 CH2 L1 Potential conflict with Glenamoy Bog Complex SAC (000500) and Killala Bay/Moy Estuary SPA (004036) Natura 2000 Site interactions with RPM:MA007-077001 Barrow, MA007-077002 Barrow, MA007-001001 Promontory fort — coastal, MA007-001002, Building, MA007-001003 Mound, MA007-002002 Altar, MA007-002003 Ritual site - holy/saint's stone, MA007-002001 Church, MA007-002004 Penitential station, MA007-002005 Penitential station, MA007-002006 Penitential station, MA007-002006 Penitential station, MA007-002007 Mound MA007-079 Furnace MA007-079 Furnace Interactions with architectural designation: Miscellaneous building (31300706) Interactions with landscape designations: Vulnerable Areas — Coastline, River Banks and Lake Shorelines PHH1 B1 B2 B3 L1 C1 M1 M2 M3 PHH2 B1 B2 B3 S1 W1 W2 W3 CH1 L1 PHH1 B1 B2 B3 L1 PHH1 B1 B2 B3 L1 C1 M1 M2 M3 PHH2 B1 B2 B3 S1 W1 W2 W3 CH1 L1 PHH1 B1 B2 B3 L1 C1 M1 M2 M3 PHH2 B1 B2 B3 S1 W1 W2 W3 CH1 L1 PHH1 B1 B2 B3 L1 C1 M1 M2 M3 PHH2 B1 B2 B3 S1 W1 W2 W3 CH1 L1 PHH1 B1 B2 B3 S1 W1 W2 W3 CH1 L1 PHH1 B1 B2 B3 S1 W1 W2 W3			
Potential conflict with Glenamoy Bog Complex SAC (000500) and Killala Bay/Moy Estuary SPA (004036) Natura 2000 Site Interactions with RPM:MA007-077001 Barrow, MA007-077002 Barrow, MA007-001001 Promontory fort — coastal, MA007-001002, Building, MA007-001003 Mound, MA007-002002 Altar, MA007-002003 Ritual site - holy/saint's stone, MA007-002001 Church, MA007-002004 Penitential station, MA007-002005 Penitential station, MA007-002006 Penitential station, MA007-002007 Mound MA007-002009 Cross-slab, MA007-003 Promontory fort — coastal, MA007-004001 Ritual site - holy well, MA007-004002 Penitential station, MA007-005 Penitential station, MA007-005 Penitential station, MA007-005 Penitential station, MA007-004002 Penitential station, MA007-005 Penitential station, MA007-004001 Ritual site - holy well, MA007-004002 Penitential station, MA007-005 Penitential station, MA007-004002 Penitential station, MA007-005 Penitential station, MA007-004002 Penitential station, MA007-004001 Ritual site - holy well, MA007-004002 Penitential station, MA007-005 Penitential station, MA007-004001 Ritual site - holy well, MA007-004002 Penitential station, MA007-004002 Penitential station, MA007-004001 Ritual site - holy well, MA007-004002 Penitential station, MA007-002008 Penitential			
Interactions with RPM:MA007-077001 Barrow, MA007-07002 Barrow, MA007-001001 Promontory fort — coastal, MA007-001002, Building, MA007-001003 Mound, MA007-002002 Altar, MA007-002003 Ritual site - holy/saint's stone, MA007-002001 Church, MA007-002004 Penitential station, MA007-002005 Penitential station, MA007-002006 Penitential station, MA007-002007 Mound MA007-002009 Cross-slab, MA007-003 Promontory fort — coastal, MA007-004001 Ritual site - holy well, MA007-004002 Penitential station, MA007-005 Penitential station, MA007-004002 Penitential station, MA007-005 Penitential station, MA007-0079 Furnace interactions with architectural designation: Miscellaneous building (31300706) Interactions with landscape designations: Vulnerable Areas — Coastline, River Banks and Lake Shorelines Céide Fields PHH1 B1 B2 B3 L1 C1 M1 M2 M3 PHH2 B1 B2 B3 S1 W1 W2 W3 CH1 L1 Potential conflict with Glenamoy Bog Complex SAC (000500) and Illanmaster SPA (004074) Natura 2000 Site interactions with RPM:MA006-031 Habitation Site, MA006-013 Megalithic Court Tomb interactions with landscape designations: Vulnerable Areas — Coastline, River Banks and Lake Shorelines An Bhinn Bhuí PHH1 B1 B2 B3 L1 C1 M1 M2 M3 PHH2 B1 B2 B3 S1 W1 W2 W3 S1 W1 W2 W3 S1 W1 W2 W3 S1 W1 W2 W3			
202003 Ritual site - holy/saint's stone, MA007-002001 Church, MA007-002004 Penitential station, MA007-002005 Penitential station, MA007-002006 Penitential station, MA007-002006 Penitential station, MA007-002006 Penitential station, MA007-002007 Mound MA007-002009 Cross-slab, MA007-003 Promontory fort — coastal, MA007-004001 Ritual site - holy well, MA007-004002 Penitential station, MA007-005 Penitential station, MA007-004002 Penitential station, MA007-0	Potential conflict with Glenamov Bog Complex SAC (000500) and Killala Bav/Mov E	stuary SPA (004036) Natura 2000 Site	<u> </u>
MA007-002008 Enclosure, MA007-002009 Cross-slab, MA007-003 Promontory fort — coastal, MA007-004001 Ritual site - holy well, MA007-004002 Penitential station, MA007-005 Penitential station, MA007-079 Furnace interactions with architectural designation: Miscellaneous building (31300706) Interactions with landscape designations: Vulnerable Areas — Coastline, River Banks and Lake Shorelines Céide Fields PHH1 B1 B2 B3 L1 Potential conflict with Glenamoy Bog Complex SAC (000500) and Illanmaster SPA (004074) Natura 2000 Site interactions with RPM:MA006-031 Habitation Site, MA006-013 Megalithic Court Tomb (interactions with landscape designations: Vulnerable Areas — Coastline, River Banks and Lake Shorelines An Bhinn Bhuí C1 M1 M2 M3 PHH2 B1 B2 B3 L1 C1 M1 M2 M3 PHH2 B1 B2 B3 S1 W1 W2 W3 S1 W1 W2 W3 S1 W1 W2 W3			·
Station, MA007-079 Furnace (Interactions with architectural designation: Miscellaneous building (31300706) (Interactions with landscape designations: Vulnerable Areas – Coastline, River Banks and Lake Shorelines Céide Fields PHH1 B1 B2 B3 L1 PHH2 B1 B2 B3 S1 W1 W2 W3 CH1 L1 Potential conflict with Glenamoy Bog Complex SAC (000500) and Illanmaster SPA (004074) Natura 2000 Site (Interactions with RPM: MA006-031 Habitation Site, MA006-013 Megalithic Court Tomb (Interactions with landscape designations: Vulnerable Areas – Coastline, River Banks and Lake Shorelines An Bhinn Bhuí PHH1 B1 B2 B3 L1 PHH1 B1 B2 B3 S1 W1 W2 W3 S1 W1 W2 W3 S1 W1 W2 W3 S1 W1 W2 W3	Interactions with RPM:MA007-077001 Barrow, MA007-077002 Barrow, MA007-00	1001 Promontory fort – coastal, MA007-001002, Building, MA	007-001003 Mound, MA007-002002 Altar, MA
Interactions with architectural designation: Miscellaneous building (31300706) Interactions with landscape designations: Vulnerable Areas – Coastline, River Banks and Lake Shorelines Céide Fields PHH1 B1 B2 B3 L1 PHH2 B1 B2 B3 S1 W1 W2 W3 CH1 L1 Potential conflict with Glenamoy Bog Complex SAC (000500) and Illanmaster SPA (004074) Natura 2000 Site Interactions with RPM:MA006-031 Habitation Site, MA006-013 Megalithic Court Tomb Interactions with landscape designations: Vulnerable Areas – Coastline, River Banks and Lake Shorelines An Bhinn Bhuí PHH1 B1 B2 B3 L1 PHH1 B1 B2 B3 L1 PHH2 B1 B2 B3 S1 W1 W2 W3 S1 W1 W2 W3	nteractions with RPM:MA007-077001 Barrow, MA007-077002 Barrow, MA007-00: 002003 Ritual site - holy/saint's stone, MA007-002001 Church, MA007-002004 Per	1001 Promontory fort – coastal, MA007-001002, Building, MA nitential station, MA007-002005 Penitential station, MA007-0	007-001003 Mound, MA007-002002 Altar, MA 02006 Penitential station, MA007-002007 Mc
Interactions with landscape designations: Vulnerable Areas – Coastline, River Banks and Lake Shorelines Céide Fields PHH1 B1 B2 B3 L1 Potential conflict with Glenamoy Bog Complex SAC (000500) and Illanmaster SPA (004074) Natura 2000 Site Interactions with RPM:MA006-031 Habitation Site, MA006-013 Megalithic Court Tomb Interactions with landscape designations: Vulnerable Areas – Coastline, River Banks and Lake Shorelines An Bhinn Bhuí PHH1 B1 B2 B3 L1 C1 M1 M2 M3 PHH2 B1 B2 B3 L1 C1 M1 M2 M3 PHH2 B1 B2 B3 S1 W1 W2 W3 S1 W1 W2 W3	Interactions with RPM:MA007-077001 Barrow, MA007-077002 Barrow, MA007-00: 002003 Ritual site - holy/saint's stone, MA007-002001 Church, MA007-002004 Per MA007-002008 Enclosure, MA007-002009 Cross-slab, MA007-003 Promontory fo	1001 Promontory fort – coastal, MA007-001002, Building, MA nitential station, MA007-002005 Penitential station, MA007-0	007-001003 Mound, MA007-002002 Altar, MA 02006 Penitential station, MA007-002007 Mc
Céide Fields PHH1 B1 B2 B3 L1 C1 M1 M2 M3 PHH2 B1 B2 B3 S1 W1 W2 W3 CH1 L1 Potential conflict with Glenamoy Bog Complex SAC (000500) and Illanmaster SPA (004074) Natura 2000 Site Interactions with RPM:MA006-031 Habitation Site, MA006-013 Megalithic Court Tomb Interactions with landscape designations: Vulnerable Areas – Coastline, River Banks and Lake Shorelines An Bhinn Bhuí PHH1 B1 B2 B3 L1 C1 M1 M2 M3 PHH2 B1 B2 B3 S1 W1 W2 W3 S1 W1 W2 W3	Interactions with RPM:MA007-077001 Barrow, MA007-077002 Barrow, MA007-00: 002003 Ritual site - holy/saint's stone, MA007-002001 Church, MA007-002004 Per MA007-002008 Enclosure, MA007-002009 Cross-slab, MA007-003 Promontory fo station, MA007-079 Furnace	1001 Promontory fort – coastal, MA007-001002, Building, MA nitential station, MA007-002005 Penitential station, MA007-0	007-001003 Mound, MA007-002002 Altar, MA 02006 Penitential station, MA007-002007 Mc
Potential conflict with Glenamoy Bog Complex SAC (000500) and Illanmaster SPA (004074) Natura 2000 Site Interactions with RPM:MA006-031 Habitation Site, MA006-013 Megalithic Court Tomb Interactions with landscape designations: Vulnerable Areas – Coastline, River Banks and Lake Shorelines An Bhinn Bhuí PHH1 B1 B2 B3 L1 C1 M1 M2 M3 PHH2 B1 B2 B3 S1 W1 W2 W3	Interactions with RPM:MA007-077001 Barrow, MA007-077002 Barrow, MA007-00:002003 Ritual site - holy/saint's stone, MA007-002001 Church, MA007-002004 Per MA007-002008 Enclosure, MA007-002009 Cross-slab, MA007-003 Promontory fo station, MA007-079 Furnace Interactions with architectural designation: Miscellaneous building (31300706)	1001 Promontory fort – coastal, MA007-001002, Building, MA nitential station, MA007-002005 Penitential station, MA007-0 ort – coastal, MA007-004001 Ritual site - holy well, MA007-	007-001003 Mound, MA007-002002 Altar, MA 02006 Penitential station, MA007-002007 Mc
Potential conflict with Glenamoy Bog Complex SAC (000500) and Illanmaster SPA (004074) Natura 2000 Site Interactions with RPM:MA006-031 Habitation Site, MA006-013 Megalithic Court Tomb Interactions with landscape designations: Vulnerable Areas – Coastline, River Banks and Lake Shorelines An Bhinn Bhuí PHH1 B1 B2 B3 L1 C1 M1 M2 M3 PHH2 B1 B2 B3 S1 W1 W2 W3	Interactions with RPM:MA007-077001 Barrow, MA007-077002 Barrow, MA007-00:002003 Ritual site - holy/saint's stone, MA007-002001 Church, MA007-002004 Per MA007-002008 Enclosure, MA007-002009 Cross-slab, MA007-003 Promontory for station, MA007-079 Furnace (interactions with architectural designation: Miscellaneous building (31300706) (interactions with landscape designations: Vulnerable Areas – Coastline, River Bank	1001 Promontory fort – coastal, MA007-001002, Building, MA nitential station, MA007-002005 Penitential station, MA007-0 ort – coastal, MA007-004001 Ritual site - holy well, MA007-0 cs and Lake Shorelines	007-001003 Mound, MA007-002002 Altar, MA 02006 Penitential station, MA007-002007 Mc 004002 Penitential station, MA007-005 Penite
Potential conflict with Glenamoy Bog Complex SAC (000500) and Illanmaster SPA (004074) Natura 2000 Site Interactions with RPM:MA006-031 Habitation Site, MA006-013 Megalithic Court Tomb Interactions with landscape designations: Vulnerable Areas – Coastline, River Banks and Lake Shorelines An Bhinn Bhuí PHH1 B1 B2 B3 L1 C1 M1 M2 M3 PHH2 B1 B2 B3 S1 W1 W2 W3	Interactions with RPM:MA007-077001 Barrow, MA007-077002 Barrow, MA007-00:002003 Ritual site - holy/saint's stone, MA007-002001 Church, MA007-002004 Per MA007-002008 Enclosure, MA007-002009 Cross-slab, MA007-003 Promontory fo station, MA007-079 Furnace Interactions with architectural designation: Miscellaneous building (31300706) Interactions with landscape designations: Vulnerable Areas – Coastline, River Bank	1001 Promontory fort – coastal, MA007-001002, Building, MA hitential station, MA007-002005 Penitential station, MA007-0 hrt – coastal, MA007-004001 Ritual site - holy well, MA007-0 hits and Lake Shorelines PHH1 B1 B2 B3	007-001003 Mound, MA007-002002 Altar, MA 02006 Penitential station, MA007-002007 Mc 004002 Penitential station, MA007-005 Penite
Potential conflict with Glenamoy Bog Complex SAC (000500) and Illanmaster SPA (004074) Natura 2000 Site Interactions with RPM:MA006-031 Habitation Site, MA006-013 Megalithic Court Tomb Interactions with landscape designations: Vulnerable Areas – Coastline, River Banks and Lake Shorelines An Bhinn Bhuí C1 M1 M2 M3 PHH2 B1 B2 B3 S1 W1 W2 W3	Interactions with RPM:MA007-077001 Barrow, MA007-077002 Barrow, MA007-00:002003 Ritual site - holy/saint's stone, MA007-002001 Church, MA007-002004 Per MA007-002008 Enclosure, MA007-002009 Cross-slab, MA007-003 Promontory fo station, MA007-079 Furnace Interactions with architectural designation: Miscellaneous building (31300706) Interactions with landscape designations: Vulnerable Areas – Coastline, River Bank	1001 Promontory fort – coastal, MA007-001002, Building, MA hitential station, MA007-002005 Penitential station, MA007-0 hrt – coastal, MA007-004001 Ritual site - holy well, MA007-0 hits and Lake Shorelines PHH1 B1 B2 B3	007-001003 Mound, MA007-002002 Altar, MA 02006 Penitential station, MA007-002007 Mc 004002 Penitential station, MA007-005 Penite C1 M1 M2 M3 PHH2 B1 B2 B3
Interactions with RPM:MA006-031 Habitation Site, MA006-013 Megalithic Court Tomb Interactions with landscape designations: Vulnerable Areas – Coastline, River Banks and Lake Shorelines An Bhinn Bhuí PHH1 B1 B2 B3 L1 C1 M1 M2 M3 PHH2 B1 B2 B3 S1 W1 W2 W3	Interactions with RPM:MA007-077001 Barrow, MA007-077002 Barrow, MA007-00:002003 Ritual site - holy/saint's stone, MA007-002001 Church, MA007-002004 Per MA007-002008 Enclosure, MA007-002009 Cross-slab, MA007-003 Promontory fo station, MA007-079 Furnace Interactions with architectural designation: Miscellaneous building (31300706) Interactions with landscape designations: Vulnerable Areas – Coastline, River Bank	1001 Promontory fort – coastal, MA007-001002, Building, MA hitential station, MA007-002005 Penitential station, MA007-0 hrt – coastal, MA007-004001 Ritual site - holy well, MA007-0 hits and Lake Shorelines PHH1 B1 B2 B3	007-001003 Mound, MA007-002002 Altar, MA 02006 Penitential station, MA007-002007 Mc 004002 Penitential station, MA007-005 Penite C1 M1 M2 M3 PHH2 B1 B2 B3 S1 W1 W2 W3
Interactions with landscape designations: Vulnerable Areas – Coastline, River Banks and Lake Shorelines An Bhinn Bhuí PHH1 B1 B2 B3 L1 C1 M1 M2 M3 PHH2 B1 B2 B3 S1 W1 W2 W3	Interactions with RPM:MA007-077001 Barrow, MA007-077002 Barrow, MA007-00:002003 Ritual site - holy/saint's stone, MA007-002001 Church, MA007-002004 Per MA007-002008 Enclosure, MA007-002009 Cross-slab, MA007-003 Promontory for station, MA007-079 Furnace (Interactions with architectural designation: Miscellaneous building (31300706) (Interactions with landscape designations: Vulnerable Areas – Coastline, River Bank Céide Fields	1001 Promontory fort – coastal, MA007-001002, Building, MA hitential station, MA007-002005 Penitential station, MA007-0 hrt – coastal, MA007-004001 Ritual site - holy well, MA007-0 hitential station, MA007-004001 Ritual site - holy well, MA007-0 hitential station, MA007-004001 Ritual site - holy well, MA007-004001 Ritual site - holy w	007-001003 Mound, MA007-002002 Altar, MA 02006 Penitential station, MA007-002007 Mc 004002 Penitential station, MA007-005 Penite C1 M1 M2 M3 PHH2 B1 B2 B3 S1 W1 W2 W3
An Bhinn Bhuí PHH1 B1 B2 B3 L1 C1 M1 M2 M3 PHH2 B1 B2 B3 S1 W1 W2 W3	Interactions with RPM:MA007-077001 Barrow, MA007-077002 Barrow, MA007-00:002003 Ritual site - holy/saint's stone, MA007-002001 Church, MA007-002004 Per MA007-002008 Enclosure, MA007-002009 Cross-slab, MA007-003 Promontory for station, MA007-079 Furnace Interactions with architectural designation: Miscellaneous building (31300706) Interactions with landscape designations: Vulnerable Areas – Coastline, River Bank Céide Fields Potential conflict with Glenamoy Bog Complex SAC (000500) and Illanmaster SPA (1001 Promontory fort – coastal, MA007-001002, Building, MA nitential station, MA007-002005 Penitential station, MA007-0 ort – coastal, MA007-004001 Ritual site - holy well, MA007-0 ort state station, MA007-004001 Ritual site - holy well, MA007-004001 Ritual si	007-001003 Mound, MA007-002002 Altar, MA 02006 Penitential station, MA007-002007 Mc 004002 Penitential station, MA007-005 Penite C1 M1 M2 M3 PHH2 B1 B2 B3 S1 W1 W2 W3
L1 PHH2 B1 B2 B3 S1 W1 W2 W3	Interactions with RPM:MA007-077001 Barrow, MA007-077002 Barrow, MA007-00:002003 Ritual site - holy/saint's stone, MA007-002001 Church, MA007-002004 Per MA007-002008 Enclosure, MA007-002009 Cross-slab, MA007-003 Promontory for station, MA007-079 Furnace Interactions with architectural designation: Miscellaneous building (31300706) Interactions with landscape designations: Vulnerable Areas — Coastline, River Bank Céide Fields Potential conflict with Glenamoy Bog Complex SAC (000500) and Illanmaster SPA (Interactions with RPM:MA006-031 Habitation Site, MA006-013 Megalithic Court Total Conflict Court Total Conflict Court Total Court Tota	1001 Promontory fort – coastal, MA007-001002, Building, MA nitential station, MA007-002005 Penitential station, MA007-0 ort – coastal, MA007-004001 Ritual site - holy well, MA007-0 ort sand Lake Shorelines PHH1 B1 B2 B3 L1 (004074) Natura 2000 Site mb	007-001003 Mound, MA007-002002 Altar, MA 02006 Penitential station, MA007-002007 Mc 004002 Penitential station, MA007-005 Penite C1 M1 M2 M3 PHH2 B1 B2 B3 S1 W1 W2 W3
S1 W1 W2 W3	nteractions with RPM:MA007-077001 Barrow, MA007-077002 Barrow, MA007-002003 Ritual site - holy/saint's stone, MA007-002001 Church, MA007-002004 Per MA007-002008 Enclosure, MA007-002009 Cross-slab, MA007-003 Promontory for station, MA007-079 Furnace nteractions with architectural designation: Miscellaneous building (31300706) nteractions with landscape designations: Vulnerable Areas — Coastline, River Bank Céide Fields Potential conflict with Glenamoy Bog Complex SAC (000500) and Illanmaster SPA (nteractions with RPM:MA006-031 Habitation Site, MA006-013 Megalithic Court Tonteractions with landscape designations: Vulnerable Areas — Coastline, River Bank Contents of the National Republic Court Tonteractions with landscape designations: Vulnerable Areas — Coastline, River Bank Contents of the National Republic Court Tonteractions with landscape designations: Vulnerable Areas — Coastline, River Bank	1001 Promontory fort – coastal, MA007-001002, Building, MA nitential station, MA007-002005 Penitential station, MA007-0 ort – coastal, MA007-004001 Ritual site - holy well, MA007-0 ort sand Lake Shorelines PHH1 B1 B2 B3 L1 (004074) Natura 2000 Site mb or and Lake Shorelines	007-001003 Mound, MA007-002002 Altar, MA 02006 Penitential station, MA007-002007 Mc 004002 Penitential station, MA007-005 Penite C1 M1 M2 M3 PHH2 B1 B2 B3 S1 W1 W2 W3 CH1 L1
	Interactions with RPM:MA007-077001 Barrow, MA007-077002 Barrow, MA007-002003 Ritual site - holy/saint's stone, MA007-002001 Church, MA007-002004 Per MA007-002008 Enclosure, MA007-002009 Cross-slab, MA007-003 Promontory for station, MA007-079 Furnace Interactions with architectural designation: Miscellaneous building (31300706) Interactions with landscape designations: Vulnerable Areas — Coastline, River Bank Céide Fields Potential conflict with Glenamoy Bog Complex SAC (000500) and Illanmaster SPA (Interactions with RPM:MA006-031 Habitation Site, MA006-013 Megalithic Court To Interactions with landscape designations: Vulnerable Areas — Coastline, River Bank Interactions with landscape designations: Vulnerable Areas — Coastline, River Bank Interactions with landscape designations: Vulnerable Areas — Coastline, River Bank Interactions with landscape designations: Vulnerable Areas — Coastline, River Bank Interactions with landscape designations: Vulnerable Areas — Coastline, River Bank Interactions with landscape designations: Vulnerable Areas — Coastline, River Bank Interactions with landscape designations: Vulnerable Areas — Coastline, River Bank Interactions with landscape designations: Vulnerable Areas — Coastline, River Bank Interactions with landscape designations: Vulnerable Areas — Coastline, River Bank Interactions with landscape designations: Vulnerable Areas — Coastline, River Bank Interactions with landscape designations: Vulnerable Areas — Coastline, River Bank Interactions with landscape designations: Vulnerable Areas — Coastline, River Bank Interactions with landscape designations: Vulnerable Areas — Coastline, River Bank Interactions with landscape designations: Vulnerable Areas — Coastline, River Bank Interactions with landscape designations: Vulnerable Areas — Coastline, River Bank Interactions with landscape designations: Vulnerable Areas — Coastline River Bank Interactions with landscape designations: Vulnerable Areas — Coastline River Bank Interactions with landscape designations: Vulnerable	1001 Promontory fort – coastal, MA007-001002, Building, MA nitential station, MA007-002005 Penitential station, MA007-0 ort – coastal, MA007-004001 Ritual site - holy well, MA007-0 ort sand Lake Shorelines PHH1 B1 B2 B3 L1 (004074) Natura 2000 Site mb or and Lake Shorelines PHH1 B1 B2 B3 PHH1 B1 B2 B3	007-001003 Mound, MA007-002002 Altar, MA 02006 Penitential station, MA007-002007 Mc 004002 Penitential station, MA007-005 Penite C1 M1 M2 M3 PHH2 B1 B2 B3 S1 W1 W2 W3 CH1 L1 C1 M1 M2 M3
	Interactions with RPM:MA007-077001 Barrow, MA007-077002 Barrow, MA007-00:002003 Ritual site - holy/saint's stone, MA007-002001 Church, MA007-002004 Per MA007-002008 Enclosure, MA007-002009 Cross-slab, MA007-003 Promontory for station, MA007-079 Furnace Interactions with architectural designation: Miscellaneous building (31300706) Interactions with landscape designations: Vulnerable Areas — Coastline, River Bank Céide Fields Potential conflict with Glenamoy Bog Complex SAC (000500) and Illanmaster SPA (Interactions with RPM:MA006-031 Habitation Site, MA006-013 Megalithic Court To	1001 Promontory fort – coastal, MA007-001002, Building, MA nitential station, MA007-002005 Penitential station, MA007-0 ort – coastal, MA007-004001 Ritual site - holy well, MA007-0 ort sand Lake Shorelines PHH1 B1 B2 B3 L1 (004074) Natura 2000 Site mb or and Lake Shorelines PHH1 B1 B2 B3 PHH1 B1 B2 B3	O07-001003 Mound, MA007-002002 Altar, MA 02006 Penitential station, MA007-002007 Mc 004002 Penitential station, MA007-005 Penite C1 M1 M2 M3 PHH2 B1 B2 B3 S1 W1 W2 W3 CH1 L1 C1 M1 M2 M3 PHH2 B1 B2 B3

Ceann Iorrais	d Lake Shorelines and Vulnerable Features - Skylines PHH1 B1 B2 B3	C1 M1 M2 M3
	L1	PHH2 B1 B2 B3
		S1 W1 W2 W3
		CH1 L1
otential conflict with Erris Head SAC (001501), Blacksod Bay/Broadhaven SPA (004037		
nteractions with landscape designations: Vulnerable Areas – Coastline, River Banks an		
Dún na mBó	PHH1 B1 B2 B3	C1 M1 M2 M3
	L1	PHH2 B1 B2 B3
		S1 W1 W2 W3
		CH1 L1
Potential conflict with Erris Head SAC (001501), Mullet Peninsula SPA (004227) Natura	2000 Site	
interactions with RPM:MA009-002004 Hut Site Interactions with landscape designations: Vulnerable Areas – Coastline, River Banks an	nd Lake Sharelines	
Ceann an Eanaigh	PHH1 B1B2 B3	C1 M1 M2 M3
	L1	PHH2 B1 B2 B3
		S1 W1 W2 W3
		CH1 L1
Potential conflict with Erris Head SAC (001501), Termoncarragh Lake and Annagh Mach	hair (004093) Natura 2000 Site	,
Interactions with RPM: MA009-010008 Bullaun Stone and MA009-011 House	` '	
Interactions with landscape designations: Vulnerable Areas – Coastline, River Banks an		
Trá Oilí	PHH1 B1 B2 B3	C1 M1 M2 M3
	L1	PHH2 B1 B2 B3
		S1 W1 W2 W3
		CH1 L1
Interactions with landscape designations: Vulnerable Areas – Coastline, River Banks an	d Lake Shorelines and designated Scenic Routes	CH1 L1
Interactions with landscape designations: Vulnerable Areas – Coastline, River Banks an	d Lake Shorelines and designated Scenic Routes PHH1 B1 B2 B3	C1 M1 M2 M3
Interactions with landscape designations: Vulnerable Areas – Coastline, River Banks an	d Lake Shorelines and designated Scenic Routes	C1 M1 M2 M3 PHH2 B1 B2 B3
Interactions with landscape designations: Vulnerable Areas – Coastline, River Banks an	d Lake Shorelines and designated Scenic Routes PHH1 B1 B2 B3	CH1 L1 C1 M1 M2 M3 PHH2 B1 B2 B3 S1 W1 W2 W3
Interactions with landscape designations: Vulnerable Areas – Coastline, River Banks an An Fál Mór	d Lake Shorelines and designated Scenic Routes PHH1 B1 B2 B3 L1	C1 M1 M2 M3 PHH2 B1 B2 B3
An Fál Mór Potential conflict with Mullet/Blacksod Bay Complex SAC (000470) and Mullet Peninsula Interactions with landscape designations: Vulnerable Areas – Coastline, River Banks and Interactions with landscape designations: Vulnerable Areas – Coastline, River Banks and Interactions with landscape designations: Vulnerable Areas – Coastline, River Banks and Interactions with landscape designations: Vulnerable Areas – Coastline, River Banks and Interactions with landscape designations: Vulnerable Areas – Coastline, River Banks and Interactions with landscape designations: Vulnerable Areas – Coastline, River Banks and Interactions with landscape designations: Vulnerable Areas – Coastline, River Banks and Interactions with landscape designations: Vulnerable Areas – Coastline, River Banks and Interactions with landscape designations: Vulnerable Areas – Coastline, River Banks and Interactions with landscape designations: Vulnerable Areas – Coastline, River Banks and Interactions with landscape designations: Vulnerable Areas – Coastline, River Banks and Interactions with landscape designations: Vulnerable Areas – Coastline, River Banks and Interactions with landscape designations: Vulnerable Areas – Coastline, River Banks and Interactions with landscape designations with la	PHH1 B1 B2 B3 L1 a SPA (004227) Natura 2000 Site	CH1 L1 C1 M1 M2 M3 PHH2 B1 B2 B3 S1 W1 W2 W3 CH1 L1 WS
Interactions with landscape designations: Vulnerable Areas – Coastline, River Banks an An Fál Mór Potential conflict with Mullet/Blacksod Bay Complex SAC (000470) and Mullet Peninsula Interactions with landscape designations: Vulnerable Areas – Coastline, River Banks and	PHH1 B1 B2 B3 L1 a SPA (004227) Natura 2000 Site ad Lake Shorelines and designated Scenic Routes and Vie PHH1 B1 B2 B3	CH1 L1 C1 M1 M2 M3 PHH2 B1 B2 B3 S1 W1 W2 W3 CH1 L1 ws
Interactions with landscape designations: Vulnerable Areas – Coastline, River Banks an An Fál Mór Potential conflict with Mullet/Blacksod Bay Complex SAC (000470) and Mullet Peninsula Interactions with landscape designations: Vulnerable Areas – Coastline, River Banks and	PHH1 B1 B2 B3 L1 a SPA (004227) Natura 2000 Site ad Lake Shorelines and designated Scenic Routes	CH1 L1 C1 M1 M2 M3 PHH2 B1 B2 B3 S1 W1 W2 W3 CH1 L1 ws C1 M1 M2 M3 PHH2 B1 B2 B3
An Fál Mór Potential conflict with Mullet/Blacksod Bay Complex SAC (000470) and Mullet Peninsula Interactions with landscape designations: Vulnerable Areas – Coastline, River Banks and Interactions with landscape designations: Vulnerable Areas – Coastline, River Banks and Interactions with landscape designations: Vulnerable Areas – Coastline, River Banks and Interactions with landscape designations: Vulnerable Areas – Coastline, River Banks and Interactions with landscape designations: Vulnerable Areas – Coastline, River Banks and Interactions with landscape designations: Vulnerable Areas – Coastline, River Banks and Interactions with landscape designations: Vulnerable Areas – Coastline, River Banks and Interactions with landscape designations: Vulnerable Areas – Coastline, River Banks and Interactions with landscape designations: Vulnerable Areas – Coastline, River Banks and Interactions with landscape designations: Vulnerable Areas – Coastline, River Banks and Interactions with landscape designations: Vulnerable Areas – Coastline, River Banks and Interactions with landscape designations: Vulnerable Areas – Coastline, River Banks and Interactions with landscape designations: Vulnerable Areas – Coastline, River Banks and Interactions with landscape designations: Vulnerable Areas – Coastline, River Banks and Interactions with landscape designations wit	PHH1 B1 B2 B3 L1 a SPA (004227) Natura 2000 Site ad Lake Shorelines and designated Scenic Routes and Vie PHH1 B1 B2 B3	CH1 L1 C1 M1 M2 M3 PHH2 B1 B2 B3 S1 W1 W2 W3 CH1 L1 ws C1 M1 M2 M3 PHH2 B1 B2 B3 S1 W1 W2 W3
An Fál Mór Potential conflict with Mullet/Blacksod Bay Complex SAC (000470) and Mullet Peninsula (Interactions with landscape designations: Vulnerable Areas – Coastline, River Banks and An Fód Dubh (Embarkation Point for 55)	PHH1 B1 B2 B3 L1 a SPA (004227) Natura 2000 Site ad Lake Shorelines and designated Scenic Routes and Vie PHH1 B1 B2 B3 L1 PHH1 B1 B2 B3 L1	CH1 L1 C1 M1 M2 M3 PHH2 B1 B2 B3 S1 W1 W2 W3 CH1 L1 ws C1 M1 M2 M3 PHH2 B1 B2 B3
An Fál Mór Potential conflict with Mullet/Blacksod Bay Complex SAC (000470) and Mullet Peninsula Interactions with landscape designations: Vulnerable Areas – Coastline, River Banks and An Fód Dubh (Embarkation Point for 55) Potential conflict with Mullet/Blacksod Bay Complex SAC (000470), Blacksod Bay/Broad	PHH1 B1 B2 B3 L1 a SPA (004227) Natura 2000 Site ad Lake Shorelines and designated Scenic Routes and Vie PHH1 B1 B2 B3 L1 B1 B2 B3 L1 B1 B2 B3 L1 B1 B2 B3 L1	CH1 L1 C1 M1 M2 M3 PHH2 B1 B2 B3 S1 W1 W2 W3 CH1 L1 WS C1 M1 M2 M3 PHH2 B1 B2 B3 S1 W1 W2 W3 CH1 CH2 L1
An Fál Mór Potential conflict with Mullet/Blacksod Bay Complex SAC (000470) and Mullet Peninsula (interactions with landscape designations: Vulnerable Areas – Coastline, River Banks and An Fód Dubh (Embarkation Point for 55) Potential conflict with Mullet/Blacksod Bay Complex SAC (000470), Blacksod Bay/Broad (interactions with architectural designations: Blacksod Point Lighthouse (31303301), Lighthouse (3130	PHH1 B1 B2 B3 L1 a SPA (004227) Natura 2000 Site ad Lake Shorelines and designated Scenic Routes and Vie PHH1 B1 B2 B3 L1 Bhaven SPA (004037) Natura 2000 Site ghthouse Keepers House (31302405)(31302406)(31302406)	CH1 L1 C1 M1 M2 M3 PHH2 B1 B2 B3 S1 W1 W2 W3 CH1 L1 WS C1 M1 M2 M3 PHH2 B1 B2 B3 S1 W1 W2 W3 CH1 CH2 L1
An Fál Mór Potential conflict with Mullet/Blacksod Bay Complex SAC (000470) and Mullet Peninsula Interactions with landscape designations: Vulnerable Areas – Coastline, River Banks and An Fód Dubh (Embarkation Point for 55) Potential conflict with Mullet/Blacksod Bay Complex SAC (000470), Blacksod Bay/Broad Interactions with architectural designations: Blacksod Point Lighthouse (31303301), Lig Interactions with landscape designations: Vulnerable Areas – Coastline, River Banks and Interactions with landscape designations: Vulnerable Areas – Coastline, River Banks and Interactions with landscape designations: Vulnerable Areas – Coastline, River Banks and Interactions with landscape designations: Vulnerable Areas – Coastline, River Banks and Interactions with landscape designations: Vulnerable Areas – Coastline, River Banks and Interactions with landscape designations: Vulnerable Areas – Coastline, River Banks and Interactions with landscape designations: Vulnerable Areas – Coastline, River Banks and Interactions with landscape designations: Vulnerable Areas – Coastline, River Banks and Interactions with landscape designations: Vulnerable Areas – Coastline, River Banks and Interactions with landscape designations: Vulnerable Areas – Coastline, River Banks and Interactions with landscape designations: Vulnerable Areas – Coastline, River Banks and Interactions with landscape designations: Vulnerable Areas – Coastline, River Banks and Interactions with landscape designations: Vulnerable Areas – Coastline, River Banks and Interactions with landscape designations: Vulnerable Areas – Coastline, River Banks and Interactions with landscape designations: Vulnerable Areas – Coastline, River Banks and Interactions with landscape designations: Vulnerable Areas – Coastline, River Banks and Interactions with landscape designations: Vulnerable Areas – Coastline, River Banks and Interactions with landscape designations: Vulnerable Areas – Coastline, River Banks and Interactions with landscape designations with landscape designa	A SPA (004227) Natura 2000 Site and Lake Shorelines and designated Scenic Routes and View PHH1 B1 B2 B3 L1 Characteristic Space (004227) Natura 2000 Site and Lake Shorelines and designated Scenic Routes and View PHH1 B1 B2 B3 L1 Characteristic Space (004037) Natura 2000 Site and Space (31302405)(31302406)(31302406) (31302406)	CH1 L1 C1 M1 M2 M3 PHH2 B1 B2 B3 S1 W1 W2 W3 CH1 L1 WS C1 M1 M2 M3 PHH2 B1 B2 B3 S1 W1 W2 W3 CH1 CH2 L1 07)(31302408)
An Fál Mór Potential conflict with Mullet/Blacksod Bay Complex SAC (000470) and Mullet Peninsula Interactions with landscape designations: Vulnerable Areas – Coastline, River Banks an An Fód Dubh (Embarkation Point for 55) Potential conflict with Mullet/Blacksod Bay Complex SAC (000470), Blacksod Bay/Broad Interactions with architectural designations: Blacksod Point Lighthouse (31303301), Lig Interactions with landscape designations: Vulnerable Areas – Coastline, River Banks and Interactions with landscape designations: Vulnerable Areas – Coastline, River Banks and Interactions with landscape designations: Vulnerable Areas – Coastline, River Banks and Interactions with landscape designations: Vulnerable Areas – Coastline, River Banks and Interactions with landscape designations: Vulnerable Areas – Coastline, River Banks and Interactions with landscape designations: Vulnerable Areas – Coastline, River Banks and Interactions with landscape designations: Vulnerable Areas – Coastline, River Banks and Interactions with landscape designations: Vulnerable Areas – Coastline, River Banks and Interactions with landscape designations: Vulnerable Areas – Coastline, River Banks and Interactions with landscape designations: Vulnerable Areas – Coastline, River Banks and Interactions with landscape designations: Vulnerable Areas – Coastline, River Banks and Interactions with landscape designations: Vulnerable Areas – Coastline, River Banks and Interactions with landscape designations: Vulnerable Areas – Coastline, River Banks and Interactions with landscape designations: Vulnerable Areas – Coastline, River Banks and Interactions with landscape designations: Vulnerable Areas – Coastline, River Banks and Interactions with landscape designations: Vulnerable Areas – Coastline, River Banks and Interactions with landscape designations: Vulnerable Areas – Coastline, River Banks and Interactions with landscape designations: Vulnerable Areas – Coastline, River Banks and Interactions with landscape designations with landscape designat	PHH1 B1 B2 B3 L1 a SPA (004227) Natura 2000 Site ad Lake Shorelines and designated Scenic Routes and Vie PHH1 B1 B2 B3 L1 Ihaven SPA (004037) Natura 2000 Site ghthouse Keepers House (31302405)(31302406)(31302406) Id Lake Shorelines PHH1 B1 B2 B3 PHH1 B1 B2 B3	CH1 L1 C1 M1 M2 M3 PHH2 B1 B2 B3 S1 W1 W2 W3 CH1 L1 WS C1 M1 M2 M3 PHH2 B1 B2 B3 S1 W1 W2 W3 CH1 CH2 L1 07)(31302408) C1 M1 M2 M3
Interactions with landscape designations: Vulnerable Areas – Coastline, River Banks and An Fál Mór Potential conflict with Mullet/Blacksod Bay Complex SAC (000470) and Mullet Peninsula Interactions with landscape designations: Vulnerable Areas – Coastline, River Banks and An Fód Dubh (Embarkation Point for 55) Potential conflict with Mullet/Blacksod Bay Complex SAC (000470), Blacksod Bay/Broad Interactions with architectural designations: Blacksod Point Lighthouse (31303301), Lig Interactions with landscape designations: Vulnerable Areas – Coastline, River Banks and Andreas – Coastline, River B	A SPA (004227) Natura 2000 Site and Lake Shorelines and designated Scenic Routes and View PHH1 B1 B2 B3 L1 Characteristic Space (004227) Natura 2000 Site and Lake Shorelines and designated Scenic Routes and View PHH1 B1 B2 B3 L1 Characteristic Space (004037) Natura 2000 Site and Space (31302405)(31302406)(31302406) (31302406)	CH1 L1 C1 M1 M2 M3 PHH2 B1 B2 B3 S1 W1 W2 W3 CH1 L1 WS C1 M1 M2 M3 PHH2 B1 B2 B3 S1 W1 W2 W3 CH1 CH2 L1 O7)(31302408) C1 M1 M2 M3 PHH2 B1 B2 B3 PHH2 B1 B2 B3
Potential conflict with Mullet/Blacksod Bay Complex SAC (000470), Blacksod Bay/Broad Interactions with landscape designations: Vulnerable Areas – Coastline, River Banks an An Fál Mór Potential conflict with Mullet/Blacksod Bay Complex SAC (000470) and Mullet Peninsula Interactions with landscape designations: Vulnerable Areas – Coastline, River Banks an An Fód Dubh (Embarkation Point for 55) Potential conflict with Mullet/Blacksod Bay Complex SAC (000470), Blacksod Bay/Broad Interactions with architectural designations: Blacksod Point Lighthouse (31303301), Lig Interactions with landscape designations: Vulnerable Areas – Coastline, River Banks an Inis Gé Theas	PHH1 B1 B2 B3 L1 a SPA (004227) Natura 2000 Site ad Lake Shorelines and designated Scenic Routes and Vie PHH1 B1 B2 B3 L1 Ihaven SPA (004037) Natura 2000 Site ghthouse Keepers House (31302405)(31302406)(31302406) Id Lake Shorelines PHH1 B1 B2 B3 PHH1 B1 B2 B3	CH1 L1 C1 M1 M2 M3 PHH2 B1 B2 B3 S1 W1 W2 W3 CH1 L1 WS C1 M1 M2 M3 PHH2 B1 B2 B3 S1 W1 W2 W3 CH1 CH2 L1 07)(31302408) C1 M1 M2 M3

Interactions with landscape designations: Vulnerable Areas – Coastline, River Banks Oileán Chloigeann	PHH1 B1 B2 B3	C1 M1 M2 M3
	L1	PHH2 B1 B2 B3
		S1 W1 W2 W3
		CH1 L1
Potential conflict with Mullet/Blacksod Bay Complex SAC (000470) and Blac		
nteractions with landscape designations: Vulnerable Areas – Coastline, Riv		
An Ceann Ramhar	PHH1 B1 B2 B3	C1 M1 M2 M3
	L1	PHH2 B1 B2 B3
		S1 W1 W2 W3
		CH1 L1
Potential conflict with Mullet/Blacksod Bay Complex SAC (000470) , Blackso Interactions with RPM: MA034-008 An Rath	d Bay/Broadhaven SPA (004037) Natura 2000 Site	
Interactions with landscape designations: Vulnerable Areas – Coastline, Riv	er Banks and Lake Shorelines	
Doran's Point (Embarkation Point for 58)	PHH1 B1 B2 B3	C1 M1 M2 M3
,	L1	PHH2 B1 B2 B3
		S1 W1 W2 W3
		CH1 L1
Potential conflict with Owenduff/Nephin Complex SAC (000534), Owenduff/	(Nephin Complex SPA (004098) Natura 2000 Site	
Interactions with landscape designations: Vulnerable Areas – Coastline, Riv		
· · · · · · · · · · · · · · · · · · ·	er barks and lake shorelines	
Inis Bigil	PHH1 B1 B2 B3	C1 M1 M2 M3
Inis Bigil		C1 M1 M2 M3 PHH2 B1 B2 B3
Inis Bigil	PHH1 B1 B2 B3	
Inis Bigil	PHH1 B1 B2 B3	PHH2 B1 B2 B3
Inis Bigil Potential conflict with Doogart Machair/Lough Doo SAC (001497) and Black	PHH1 B1 B2 B3 L1	PHH2 B1 B2 B3 S1 W1 W2 W3 CH1 L1
	PHH1 B1 B2 B3 L1 sod Bay/Broadhaven SPA (004037) Natura 2000 Site Natura 2000 S	PHH2 B1 B2 B3 S1 W1 W2 W3 CH1 L1
Potential conflict with Doogart Machair/Lough Doo SAC (001497) and Black Interactions with landscape designations: Vulnerable Areas – Coastline, Riv	PHH1 B1 B2 B3 L1 sod Bay/Broadhaven SPA (004037) Natura 2000 Site Natura 2000 S	PHH2 B1 B2 B3 S1 W1 W2 W3 CH1 L1
Potential conflict with Doogart Machair/Lough Doo SAC (001497) and Black	PHH1 B1 B2 B3 L1 sod Bay/Broadhaven SPA (004037) Natura 2000 Site Natura 2000 S er Banks and Lake Shorelines	PHH2 B1 B2 B3 S1 W1 W2 W3 CH1 L1
Potential conflict with Doogart Machair/Lough Doo SAC (001497) and Black Interactions with landscape designations: Vulnerable Areas – Coastline, Riv	PHH1 B1 B2 B3 L1 sod Bay/Broadhaven SPA (004037) Natura 2000 Site Natura 2000 S er Banks and Lake Shorelines PHH1 B1 B2 B3	PHH2 B1 B2 B3 S1 W1 W2 W3 CH1 L1 Site
Potential conflict with Doogart Machair/Lough Doo SAC (001497) and Black Interactions with landscape designations: Vulnerable Areas – Coastline, Riv Claggan	sod Bay/Broadhaven SPA (004037) Natura 2000 Site Natura 2000 Ser Banks and Lake Shorelines PHH1 B1 B2 B3 L1 PHH1 B1 B2 B3 L1	PHH2 B1 B2 B3 S1 W1 W2 W3 CH1 L1 iite C1 M1 M2 M3 PHH2 B1 B2 B3
Potential conflict with Doogart Machair/Lough Doo SAC (001497) and Black Interactions with landscape designations: Vulnerable Areas – Coastline, Riv Claggan Potential conflict with Owenduff/Nephin Complex SAC (000534), Owenduff/	PHH1 B1 B2 B3 L1 sod Bay/Broadhaven SPA (004037) Natura 2000 Site Natura 2000 S er Banks and Lake Shorelines PHH1 B1 B2 B3 L1 (Nephin Complex SPA (004098) Natura 2000 Site	PHH2 B1 B2 B3 S1 W1 W2 W3 CH1 L1 iite C1 M1 M2 M3 PHH2 B1 B2 B3 S1 W1 W2 W3
Potential conflict with Doogart Machair/Lough Doo SAC (001497) and Black Interactions with landscape designations: Vulnerable Areas – Coastline, Riv Claggan Potential conflict with Owenduff/Nephin Complex SAC (000534), Owenduff/Interactions with landscape designations: Vulnerable Areas – Coastline, Riv	sod Bay/Broadhaven SPA (004037) Natura 2000 Site Natura 2000 Ser Banks and Lake Shorelines PHH1 B1 B2 B3 PHH1 B1 B2 B3 L1 (Nephin Complex SPA (004098) Natura 2000 Site er Banks and Lake Shorelines	PHH2 B1 B2 B3 S1 W1 W2 W3 CH1 L1 iite C1 M1 M2 M3 PHH2 B1 B2 B3 S1 W1 W2 W3 CH1 L1
Potential conflict with Doogart Machair/Lough Doo SAC (001497) and Black Interactions with landscape designations: Vulnerable Areas – Coastline, Riv Claggan Potential conflict with Owenduff/Nephin Complex SAC (000534), Owenduff/	PHH1 B1 B2 B3 L1 sod Bay/Broadhaven SPA (004037) Natura 2000 Site Natura 2000 S er Banks and Lake Shorelines PHH1 B1 B2 B3 L1 (Nephin Complex SPA (004098) Natura 2000 Site	PHH2 B1 B2 B3 S1 W1 W2 W3 CH1 L1 iite C1 M1 M2 M3 PHH2 B1 B2 B3 S1 W1 W2 W3
Potential conflict with Doogart Machair/Lough Doo SAC (001497) and Black Interactions with landscape designations: Vulnerable Areas – Coastline, Riv Claggan Potential conflict with Owenduff/Nephin Complex SAC (000534), Owenduff/Interactions with landscape designations: Vulnerable Areas – Coastline, Riv	Sod Bay/Broadhaven SPA (004037) Natura 2000 Site Natura 2000 Ser Banks and Lake Shorelines PHH1 B1 B2 B3 PHH1 B1 B2 B3 L1 (Nephin Complex SPA (004098) Natura 2000 Site er Banks and Lake Shorelines PHH1 B1 B2 B3 PHH1 B1 B2 B3	PHH2 B1 B2 B3 S1 W1 W2 W3 CH1 L1 iite C1 M1 M2 M3 PHH2 B1 B2 B3 S1 W1 W2 W3 CH1 L1 C1 M1 M2 M3 PHH2 B1 B2 B3
Potential conflict with Doogart Machair/Lough Doo SAC (001497) and Black Interactions with landscape designations: Vulnerable Areas – Coastline, Riv Claggan Potential conflict with Owenduff/Nephin Complex SAC (000534), Owenduff/Interactions with landscape designations: Vulnerable Areas – Coastline, Riv	Sod Bay/Broadhaven SPA (004037) Natura 2000 Site Natura 2000 Ser Banks and Lake Shorelines PHH1 B1 B2 B3 PHH1 B1 B2 B3 L1 (Nephin Complex SPA (004098) Natura 2000 Site er Banks and Lake Shorelines PHH1 B1 B2 B3 PHH1 B1 B2 B3	PHH2 B1 B2 B3 S1 W1 W2 W3 CH1 L1 iite C1 M1 M2 M3 PHH2 B1 B2 B3 S1 W1 W2 W3 CH1 L1 C1 M1 M2 M3 PHH2 B1 B2 B3 S1 W1 W2 W3 CH1 L1
Potential conflict with Doogart Machair/Lough Doo SAC (001497) and Black Interactions with landscape designations: Vulnerable Areas – Coastline, Riv Claggan Potential conflict with Owenduff/Nephin Complex SAC (000534), Owenduff/Interactions with landscape designations: Vulnerable Areas – Coastline, Riv Dumhach Bheag	Sod Bay/Broadhaven SPA (004037) Natura 2000 Site Natura 2000 Ser Banks and Lake Shorelines PHH1 B1 B2 B3 L1 (Nephin Complex SPA (004098) Natura 2000 Site er Banks and Lake Shorelines PHH1 B1 B2 B3 L1 (Nephin PHH1 B1 B2 B3 L1 (Nephin Complex SPA (004098) Natura 2000 Site er Banks and Lake Shorelines	PHH2 B1 B2 B3 S1 W1 W2 W3 CH1 L1 iite C1 M1 M2 M3 PHH2 B1 B2 B3 S1 W1 W2 W3 CH1 L1 C1 M1 M2 M3 PHH2 B1 B2 B3
Potential conflict with Doogart Machair/Lough Doo SAC (001497) and Black Interactions with landscape designations: Vulnerable Areas – Coastline, Riv Claggan Potential conflict with Owenduff/Nephin Complex SAC (000534), Owenduff/Interactions with landscape designations: Vulnerable Areas – Coastline, Riv Dumhach Bheag Potential conflict with Corraun Plateau SAC (000485), Owenduff/Nephin Co	Sod Bay/Broadhaven SPA (004037) Natura 2000 Site Natura 2000 Ser Banks and Lake Shorelines PHH1 B1 B2 B3 L1 (Nephin Complex SPA (004098) Natura 2000 Site er Banks and Lake Shorelines PHH1 B1 B2 B3 L1 (Output) PHH1 B1 B2 B3 L1 PHH1 B1 B2 B3 L1	PHH2 B1 B2 B3 S1 W1 W2 W3 CH1 L1 iite C1 M1 M2 M3 PHH2 B1 B2 B3 S1 W1 W2 W3 CH1 L1 C1 M1 M2 M3 PHH2 B1 B2 B3 S1 W1 W2 W3 CH1 L1
Potential conflict with Doogart Machair/Lough Doo SAC (001497) and Black Interactions with landscape designations: Vulnerable Areas – Coastline, Riv Claggan Potential conflict with Owenduff/Nephin Complex SAC (000534), Owenduff/Interactions with landscape designations: Vulnerable Areas – Coastline, Riv Dumhach Bheag Potential conflict with Corraun Plateau SAC (000485), Owenduff/Nephin Counteractions with landscape designations: Vulnerable Areas – Coastline, Riv Interactions with landscape designations: Vulnerable Areas – Coastline, Riv	Sod Bay/Broadhaven SPA (004037) Natura 2000 Site Natura 2000 Ser Banks and Lake Shorelines PHH1 B1 B2 B3 L1 (Nephin Complex SPA (004098) Natura 2000 Site er Banks and Lake Shorelines PHH1 B1 B2 B3 L1 (Output) PHH1 B1 B2 B3 L1 PHH1 B1 B2 B3 L1	PHH2 B1 B2 B3 S1 W1 W2 W3 CH1 L1 iite C1 M1 M2 M3 PHH2 B1 B2 B3 S1 W1 W2 W3 CH1 L1 C1 M1 M2 M3 PHH2 B1 B2 B3 S1 W1 W2 W3 CH1 L1
Potential conflict with Doogart Machair/Lough Doo SAC (001497) and Black Interactions with landscape designations: Vulnerable Areas – Coastline, Riv Claggan Potential conflict with Owenduff/Nephin Complex SAC (000534), Owenduff/Interactions with landscape designations: Vulnerable Areas – Coastline, Riv Dumhach Bheag Potential conflict with Corraun Plateau SAC (000485), Owenduff/Nephin Co	PHH1 B1 B2 B3 L1 sod Bay/Broadhaven SPA (004037) Natura 2000 Site Natura 2000 S er Banks and Lake Shorelines PHH1 B1 B2 B3 L1 (Nephin Complex SPA (004098) Natura 2000 Site er Banks and Lake Shorelines PHH1 B1 B2 B3 L1 omplex SPA (004098) Natura 2000 Site er Banks and Lake Shorelines	PHH2 B1 B2 B3 S1 W1 W2 W3 CH1 L1 iite C1 M1 M2 M3 PHH2 B1 B2 B3 S1 W1 W2 W3 CH1 L1 C1 M1 M2 M3 PHH2 B1 B2 B3 S1 W1 W2 W3 CH1 L1
Potential conflict with Doogart Machair/Lough Doo SAC (001497) and Black Interactions with landscape designations: Vulnerable Areas – Coastline, Riv Claggan Potential conflict with Owenduff/Nephin Complex SAC (000534), Owenduff/Interactions with landscape designations: Vulnerable Areas – Coastline, Riv Dumhach Bheag Potential conflict with Corraun Plateau SAC (000485), Owenduff/Nephin Counteractions with landscape designations: Vulnerable Areas – Coastline, Riv Interactions with landscape designations: Vulnerable Areas – Coastline, Riv	PHH1 B1 B2 B3 L1 sod Bay/Broadhaven SPA (004037) Natura 2000 Site Natura 2000 S er Banks and Lake Shorelines PHH1 B1 B2 B3 L1 (Nephin Complex SPA (004098) Natura 2000 Site er Banks and Lake Shorelines PHH1 B1 B2 B3 L1 omplex SPA (004098) Natura 2000 Site er Banks and Lake Shorelines PHH1 B1 B2 B3 L1 omplex SPA (004098) Natura 2000 Site er Banks and Lake Shorelines PHH1 B1 B2 B3	PHH2 B1 B2 B3 S1 W1 W2 W3 CH1 L1 iite C1 M1 M2 M3 PHH2 B1 B2 B3 S1 W1 W2 W3 CH1 L1 C1 M1 M2 M3 PHH2 B1 B2 B3 S1 W1 W2 W3 CH1 L1 C1 M1 M2 M3 CH1 L1

Interactions with RPM: MA065-026 Field System and Enclosure Interactions with landscape designations: Vulnerable Areas – Coastline, River Banks and Lake Shorelines Cuan na hAisléime PHH1 B2 Potential conflict with Keel Machair/Menaun Cliffs (001513), Clare Island SPA (004136) Natura 2000 Site Interactions with landscape designations: Vulnerable Areas – Coastline, River Banks and Lake Shorelines Trá Dumha Ghoirt PHH1 B1 L1 Potential conflict with Doogart Machair/Lough Doo SAC (001497), Blacksod Bay/Broadhaven SPA (004037) Natura 2000 Site Interactions with landscape designations: Vulnerable Areas – Coastline, River Banks and Lake Shorelines Keel Strand PHH1 B1 L1 Potential conflict with Keel Machair/Menaun Cliffs SAC (001513), Duvillaun Islands SPA (004111) Natura 2000 Site Interactions with Iandscape designations: Vulnerable Areas – Coastline, River Banks and Lake Shorelines Keem Bay PHH1 B1 L1 Potential conflict with Croaghaun/Slievemore SAC (001955), Bills Rock SPA (004177) Natura 2000 Site Interactions with RPM: MA053-03002 Altar, MA053-003008 Standing Stone, MA053-003003 Settlement Cluster Interactions with ArPM: MA053-03002 Altar, MA053-003008 Standing Stone, MA053-003003 Settlement Cluster Interactions with architectural designations: Bridge 31305302 Interactions with landscape designations: Vulnerable Areas – Coastline, River Banks and Lake Shorelines and Vulnerable Fee		C1 M1 M2 M3
Potential conflict with Mullet/Blacksod Bay Complex SAC (000470) , Blacksod Bay/Broadhaven SPA (004037) Natura 2000 Structure and Enclosure interactions with RPM: MA065-026 Field System and Enclosure interactions with landscape designations: Vulnerable Areas – Coastline, River Banks and Lake Shorelines PhH1 B2 Potential conflict with Keel Machair/Menaun Cliffs (001513), Clare Island SPA (004136) Natura 2000 Site interactions with landscape designations: Vulnerable Areas – Coastline, River Banks and Lake Shorelines PhH1 B1 Potential conflict with Doogart Machair/Lough Doo SAC (001497), Blacksod Bay/Broadhaven SPA (004037) Natura 2000 Site interactions with landscape designations: Vulnerable Areas – Coastline, River Banks and Lake Shorelines Reel Strand PhH1 B1 L1 Potential conflict with Keel Machair/Menaun Cliffs SAC (001513), Duvillaun Islands SPA (004111) Natura 2000 Site interactions with RPM: MA054-014002 Field System interactions with landscape designations: Vulnerable Areas – Coastline, River Banks and Lake Shorelines Reem Bay PHH1 B1 L1 Potential conflict with Croaghaun/Slievemore SAC (001955), Bills Rock SPA (004177) Natura 2000 Site interactions with RPM: MA053-03002 Altar, MA053-003008 Standing Stone, MA053-003003 Settlement Cluster interactions with landscape designations: Pridge 31305302 interactions with landscape designations: Vulnerable Areas – Coastline, River Banks and Lake Shorelines and Vulnerable Fecroagh Patrick View PHH1 B1 PhH1		PHH2 B1 B2 B3
Interactions with RPM: MA065-026 Field System and Enclosure Interactions with landscape designations: Vulnerable Areas – Coastline, River Banks and Lake Shorelines Cuan na hAisléime PHH1 B2 Potential conflict with Keel Machair/Menaun Cliffs (001513), Clare Island SPA (004136) Natura 2000 Site Interactions with landscape designations: Vulnerable Areas – Coastline, River Banks and Lake Shorelines Trá Dumha Ghoirt PHH1 B1 L1 Potential conflict with Doogart Machair/Lough Doo SAC (001497), Blacksod Bay/Broadhaven SPA (004037) Natura 2000 Site Interactions with RPM: MA043-003 House Interactions with landscape designations: Vulnerable Areas – Coastline, River Banks and Lake Shorelines Keel Strand PHH1 B1 L1 Potential conflict with Keel Machair/Menaun Cliffs SAC (001513), Duvillaun Islands SPA (004111) Natura 2000 Site Interactions with RPM: MA054-014002 Field System Interactions with landscape designations: Vulnerable Areas – Coastline, River Banks and Lake Shorelines Keem Bay PHH1 B1 L1 Potential conflict with Croaghaun/Slievemore SAC (001955), Bills Rock SPA (004177) Natura 2000 Site Interactions with RPM: MA053-03002 Altar, MA053-003008 Standing Stone, MA053-003003 Settlement Cluster Interactions with RPM: MA053-03002 Altar, MA053-003008 Standing Stone, MA053-003003 Settlement Cluster Interactions with landscape designations: Bridge 31305302 interactions with landscape designations: Vulnerable Areas – Coastline, River Banks and Lake Shorelines and Vulnerable Fecroagh Patrick View PHH1 B1 PHH1 B1		S1 W1 W2 W3
Potential conflict with Keel Machair/Menaun Cliffs (001513), Clare Island SPA (004136) Natura 2000 Site Interactions with landscape designations: Vulnerable Areas – Coastline, River Banks and Lake Shorelines Trá Dumha Ghoirt PHH1 B1 L1 Potential conflict with Doogart Machair/Lough Doo SAC (001497), Blacksod Bay/Broadhaven SPA (004037) Natura 2000 Site Interactions with RPM: MA043-003 House Interactions with landscape designations: Vulnerable Areas – Coastline, River Banks and Lake Shorelines Keel Strand PhH1 B1 L1 Potential conflict with Keel Machair/Menaun Cliffs SAC (001513), Duvillaun Islands SPA (004111) Natura 2000 Site Interactions with RPM: MA054-014002 Field System Interactions with landscape designations: Vulnerable Areas – Coastline, River Banks and Lake Shorelines Keem Bay PHH1 B1 L1 Potential conflict with Croaghaun/Slievemore SAC (001955), Bills Rock SPA (004177) Natura 2000 Site Interactions with RPM: MA053-03002 Altar, MA053-003008 Standing Stone, MA053-003003 Settlement Cluster Interactions with architectural designations: - Bridge 31305302 Interactions with landscape designations: Vulnerable Areas – Coastline, River Banks and Lake Shorelines and Vulnerable Fe Croagh Patrick View PHH1 B1		CH1 L1
Interactions with RPM: MA065-026 Field System and Enclosure Interactions with landscape designations: Vulnerable Areas – Coastline, River Banks and Lake Shorelines Cuan na hAisléime PhH1 B2 Potential conflict with Keel Machair/Menaun Cliffs (001513), Clare Island SPA (004136) Natura 2000 Site Interactions with landscape designations: Vulnerable Areas – Coastline, River Banks and Lake Shorelines Trá Dumha Ghoirt PhH1 B1 L1 Potential conflict with Doogart Machair/Lough Doo SAC (001497), Blacksod Bay/Broadhaven SPA (004037) Natura 2000 Site Interactions with RPM: MA043-003 House Interactions with landscape designations: Vulnerable Areas – Coastline, River Banks and Lake Shorelines Keel Strand PHH1 B1 L1 Potential conflict with Keel Machair/Menaun Cliffs SAC (001513), Duvillaun Islands SPA (004111) Natura 2000 Site Interactions with RPM: MA054-014002 Field System Interactions with landscape designations: Vulnerable Areas – Coastline, River Banks and Lake Shorelines Keem Bay PHH1 B1 L1 Potential conflict with Croaghaun/Slievemore SAC (001955), Bills Rock SPA (004177) Natura 2000 Site Interactions with RPM: MA053-03002 Altar, MA053-003008 Standing Stone, MA053-003003 Settlement Cluster Interactions with architectural designations: Bridge 31305302 Interactions with landscape designations: Vulnerable Areas – Coastline, River Banks and Lake Shorelines and Vulnerable Fe Croagh Patrick View PHH1 B1 PhH1 B1	Site	
Interactions with landscape designations: Vulnerable Areas – Coastline, River Banks and Lake Shorelines Cuan na hAisléime PHH1 B2 Potential conflict with Keel Machair/Menaun Cliffs (001513), Clare Island SPA (004136) Natura 2000 Site Interactions with landscape designations: Vulnerable Areas – Coastline, River Banks and Lake Shorelines Frá Dumha Ghoirt PHH1 B1 L1 Potential conflict with Doogart Machair/Lough Doo SAC (001497), Blacksod Bay/Broadhaven SPA (004037) Natura 2000 Site Interactions with RPM: MA043-003 House Interactions with landscape designations: Vulnerable Areas – Coastline, River Banks and Lake Shorelines Keel Strand PHH1 B1 L1 Potential conflict with Keel Machair/Menaun Cliffs SAC (001513), Duvillaun Islands SPA (004111) Natura 2000 Site Interactions with RPM: MA054-014002 Field System Interactions with landscape designations: Vulnerable Areas – Coastline, River Banks and Lake Shorelines Keem Bay PHH1 B1 L1 Potential conflict with Croaghaun/Slievemore SAC (001955), Bills Rock SPA (004177) Natura 2000 Site Interactions with APM: MA053-03002 Altar, MA053-03008 Standing Stone, MA053-003003 Settlement Cluster Interactions with architectural designations: - Bridge 31305302 Interactions with landscape designations: Vulnerable Areas – Coastline, River Banks and Lake Shorelines and Vulnerable Fe Croagh Patrick View PHH1 B1		
Potential conflict with Keel Machair/Menaun Cliffs (001513), Clare Island SPA (004136) Natura 2000 Site Interactions with landscape designations: Vulnerable Areas – Coastline, River Banks and Lake Shorelines Trá Dumha Ghoirt PHH1 B1 L1 Potential conflict with Doogart Machair/Lough Doo SAC (001497), Blacksod Bay/Broadhaven SPA (004037) Natura 2000 Site Interactions with RPM: MA043-003 House Interactions with landscape designations: Vulnerable Areas – Coastline, River Banks and Lake Shorelines Keel Strand PHH1 B1 L1 Potential conflict with Keel Machair/Menaun Cliffs SAC (001513), Duvillaun Islands SPA (004111) Natura 2000 Site Interactions with RPM: MA054-014002 Field System Interactions with landscape designations: Vulnerable Areas – Coastline, River Banks and Lake Shorelines Keem Bay PHH1 B1 L1 Potential conflict with Croaghaun/Slievemore SAC (001955), Bills Rock SPA (004177) Natura 2000 Site Interactions with RPM: MA053-03002 Altar, MA053-003008 Standing Stone, MA053-003003 Settlement Cluster Interactions with landscape designations: - Bridge 31305302 Interactions with landscape designations: Vulnerable Areas – Coastline, River Banks and Lake Shorelines and Vulnerable Fe Croagh Patrick View PHH1 B1		
Interactions with landscape designations: Vulnerable Areas – Coastline, River Banks and Lake Shorelines Trá Dumha Ghoirt Potential conflict with Doogart Machair/Lough Doo SAC (001497), Blacksod Bay/Broadhaven SPA (004037) Natura 2000 Site Interactions with RPM: MA043-003 House Interactions with landscape designations: Vulnerable Areas – Coastline, River Banks and Lake Shorelines Keel Strand PhH1 B1 L1 Potential conflict with Keel Machair/Menaun Cliffs SAC (001513), Duvillaun Islands SPA (004111) Natura 2000 Site Interactions with RPM: MA054-014002 Field System Interactions with landscape designations: Vulnerable Areas – Coastline, River Banks and Lake Shorelines Keem Bay PhH1 B1 L1 Potential conflict with Croaghaun/Slievemore SAC (001955), Bills Rock SPA (004177) Natura 2000 Site Interactions with RPM: MA053-03002 Altar, MA053-003008 Standing Stone, MA053-003003 Settlement Cluster Interactions with architectural designations: Bridge 31305302 Interactions with landscape designations: Vulnerable Areas – Coastline, River Banks and Lake Shorelines and Vulnerable Fe Croagh Patrick View PHH1 B1	2 B3 L1	C1 M1 M2 M3
Interactions with landscape designations: Vulnerable Areas – Coastline, River Banks and Lake Shorelines Trá Dumha Ghoirt Potential conflict with Doogart Machair/Lough Doo SAC (001497), Blacksod Bay/Broadhaven SPA (004037) Natura 2000 Site Interactions with RPM: MA043-003 House Interactions with landscape designations: Vulnerable Areas – Coastline, River Banks and Lake Shorelines Keel Strand PhH1 B1 L1 Potential conflict with Keel Machair/Menaun Cliffs SAC (001513), Duvillaun Islands SPA (004111) Natura 2000 Site Interactions with RPM: MA054-014002 Field System Interactions with landscape designations: Vulnerable Areas – Coastline, River Banks and Lake Shorelines Keem Bay PhH1 B1 L1 Potential conflict with Croaghaun/Slievemore SAC (001955), Bills Rock SPA (004177) Natura 2000 Site Interactions with RPM: MA053-03002 Altar, MA053-003008 Standing Stone, MA053-003003 Settlement Cluster Interactions with architectural designations:- Bridge 31305302 Interactions with landscape designations: Vulnerable Areas – Coastline, River Banks and Lake Shorelines and Vulnerable Fe Croagh Patrick View PHH1 B1 PhH1 B1 PhH1 B1 PhH1 B1 PhH1 B1 PhH1 B1 PhH1 B1 PhH1 B1 PhH1 B1 PhH1 B1 PhH1 B1 PhH1 B1 PhH1 B1 PhH1 B1 PhH1 B1 PhH1 B1 PhH1 B1 PhH1 B1 PhH1 B1 PhH1 B1		PHH2 B2 B3 S1
Interactions with landscape designations: Vulnerable Areas – Coastline, River Banks and Lake Shorelines Trá Dumha Ghoirt Potential conflict with Doogart Machair/Lough Doo SAC (001497), Blacksod Bay/Broadhaven SPA (004037) Natura 2000 Site Interactions with RPM: MA043-003 House Interactions with landscape designations: Vulnerable Areas – Coastline, River Banks and Lake Shorelines Keel Strand PhH1 B1 L1 Potential conflict with Keel Machair/Menaun Cliffs SAC (001513), Duvillaun Islands SPA (004111) Natura 2000 Site Interactions with RPM: MA054-014002 Field System Interactions with landscape designations: Vulnerable Areas – Coastline, River Banks and Lake Shorelines Keem Bay PhH1 B1 L1 Potential conflict with Croaghaun/Slievemore SAC (001955), Bills Rock SPA (004177) Natura 2000 Site Interactions with RPM: MA053-03002 Altar, MA053-003008 Standing Stone, MA053-003003 Settlement Cluster Interactions with architectural designations:- Bridge 31305302 Interactions with landscape designations: Vulnerable Areas – Coastline, River Banks and Lake Shorelines and Vulnerable Fe Croagh Patrick View PHH1 B1 PhH1 B1 PhH1 B1 PhH1 B1 PhH1 B1 PhH1 B1 PhH1 B1 PhH1 B1 PhH1 B1 PhH1 B1 PhH1 B1 PhH1 B1 PhH1 B1 PhH1 B1 PhH1 B1 PhH1 B1 PhH1 B1 PhH1 B1 PhH1 B1 PhH1 B1		W1 W2 W3
Interactions with landscape designations: Vulnerable Areas – Coastline, River Banks and Lake Shorelines Trá Dumha Ghoirt Potential conflict with Doogart Machair/Lough Doo SAC (001497), Blacksod Bay/Broadhaven SPA (004037) Natura 2000 Site Interactions with RPM: MA043-003 House Interactions with landscape designations: Vulnerable Areas – Coastline, River Banks and Lake Shorelines Keel Strand PhH1 B1 L1 Potential conflict with Keel Machair/Menaun Cliffs SAC (001513), Duvillaun Islands SPA (004111) Natura 2000 Site Interactions with RPM: MA054-014002 Field System Interactions with landscape designations: Vulnerable Areas – Coastline, River Banks and Lake Shorelines Keem Bay PhH1 B1 L1 Potential conflict with Croaghaun/Slievemore SAC (001955), Bills Rock SPA (004177) Natura 2000 Site Interactions with RPM: MA053-03002 Altar, MA053-003008 Standing Stone, MA053-003003 Settlement Cluster Interactions with architectural designations: Bridge 31305302 Interactions with landscape designations: Vulnerable Areas – Coastline, River Banks and Lake Shorelines and Vulnerable Fe Croagh Patrick View PHH1 B1		CH1 L1
Potential conflict with Doogart Machair/Lough Doo SAC (001497), Blacksod Bay/Broadhaven SPA (004037) Natura 2000 Site Interactions with RPM: MA043-003 House Interactions with landscape designations: Vulnerable Areas – Coastline, River Banks and Lake Shorelines Keel Strand PhH1 B1 L1 Potential conflict with Keel Machair/Menaun Cliffs SAC (001513), Duvillaun Islands SPA (004111) Natura 2000 Site Interactions with RPM: MA054-014002 Field System Interactions with landscape designations: Vulnerable Areas – Coastline, River Banks and Lake Shorelines Keem Bay PhH1 B1 L1 Potential conflict with Croaghaun/Slievemore SAC (001955), Bills Rock SPA (004177) Natura 2000 Site Interactions with RPM: MA053-03002 Altar, MA053-003008 Standing Stone, MA053-003003 Settlement Cluster Interactions with architectural designations:- Bridge 31305302 Interactions with landscape designations: Vulnerable Areas – Coastline, River Banks and Lake Shorelines and Vulnerable Fe Croagh Patrick View PHH1 B1		
Potential conflict with Doogart Machair/Lough Doo SAC (001497), Blacksod Bay/Broadhaven SPA (004037) Natura 2000 Site Interactions with RPM: MA043-003 House Interactions with landscape designations: Vulnerable Areas – Coastline, River Banks and Lake Shorelines Keel Strand PhH1 B1 L1 Potential conflict with Keel Machair/Menaun Cliffs SAC (001513), Duvillaun Islands SPA (004111) Natura 2000 Site Interactions with RPM: MA054-014002 Field System Interactions with landscape designations: Vulnerable Areas – Coastline, River Banks and Lake Shorelines Keem Bay Potential conflict with Croaghaun/Slievemore SAC (001955), Bills Rock SPA (004177) Natura 2000 Site Interactions with RPM: MA053-03002 Altar, MA053-003008 Standing Stone, MA053-003003 Settlement Cluster Interactions with architectural designations:- Bridge 31305302 Interactions with landscape designations: Vulnerable Areas – Coastline, River Banks and Lake Shorelines and Vulnerable Fe Croagh Patrick View PHH1 B1		
Potential conflict with Doogart Machair/Lough Doo SAC (001497), Blacksod Bay/Broadhaven SPA (004037) Natura 2000 Site Interactions with RPM: MA043-003 House Interactions with landscape designations: Vulnerable Areas – Coastline, River Banks and Lake Shorelines Keel Strand Phh1 B1 L1 Potential conflict with Keel Machair/Menaun Cliffs SAC (001513), Duvillaun Islands SPA (004111) Natura 2000 Site Interactions with RPM: MA054-014002 Field System Interactions with landscape designations: Vulnerable Areas – Coastline, River Banks and Lake Shorelines Keem Bay Phh1 B1 L1 Potential conflict with Croaghaun/Slievemore SAC (001955), Bills Rock SPA (004177) Natura 2000 Site Interactions with RPM: MA053-03002 Altar, MA053-03008 Standing Stone, MA053-003003 Settlement Cluster Interactions with architectural designations:- Bridge 31305302 Interactions with landscape designations: Vulnerable Areas – Coastline, River Banks and Lake Shorelines and Vulnerable Fe Croagh Patrick View PhH1 B1	. B2 B3	C1 M1 M2 M3
Potential conflict with Keel Machair/Menaun Cliffs SAC (001513), Duvillaun Islands SPA (004111) Natura 2000 Site Interactions with RPM: MA054-014002 Field System Interactions with landscape designations: Vulnerable Areas – Coastline, River Banks and Lake Shorelines Keem Bay PHH1 B1 L1 Potential conflict with Croaghaun/Slievemore SAC (001955), Bills Rock SPA (004177) Natura 2000 Site Interactions with RPM: MA053-03002 Altar, MA053-003008 Standing Stone, MA053-003003 Settlement Cluster Interactions with architectural designations:- Bridge 31305302 Interactions with landscape designations: Vulnerable Areas – Coastline, River Banks and Lake Shorelines and Vulnerable Fe Croagh Patrick View PHH1 B1		PHH2 B1 B2 B3
Interactions with RPM: MA043-003 House Interactions with landscape designations: Vulnerable Areas – Coastline, River Banks and Lake Shorelines Keel Strand Phh1 B1 L1 Potential conflict with Keel Machair/Menaun Cliffs SAC (001513), Duvillaun Islands SPA (004111) Natura 2000 Site Interactions with RPM: MA054-014002 Field System Interactions with landscape designations: Vulnerable Areas – Coastline, River Banks and Lake Shorelines Keem Bay Phh1 B1 L1 Potential conflict with Croaghaun/Slievemore SAC (001955), Bills Rock SPA (004177) Natura 2000 Site Interactions with RPM: MA053-03002 Altar, MA053-003008 Standing Stone, MA053-003003 Settlement Cluster Interactions with architectural designations:- Bridge 31305302 Interactions with landscape designations: Vulnerable Areas – Coastline, River Banks and Lake Shorelines and Vulnerable Fe Croagh Patrick View Phh1 B1		S1 W1 W2 W3
Interactions with RPM: MA043-003 House Interactions with landscape designations: Vulnerable Areas – Coastline, River Banks and Lake Shorelines Keel Strand Phh1 B1 L1 Potential conflict with Keel Machair/Menaun Cliffs SAC (001513), Duvillaun Islands SPA (004111) Natura 2000 Site Interactions with RPM: MA054-014002 Field System Interactions with landscape designations: Vulnerable Areas – Coastline, River Banks and Lake Shorelines Keem Bay Potential conflict with Croaghaun/Slievemore SAC (001955), Bills Rock SPA (004177) Natura 2000 Site Interactions with RPM: MA053-03002 Altar, MA053-003008 Standing Stone, MA053-003003 Settlement Cluster Interactions with architectural designations:- Bridge 31305302 Interactions with landscape designations: Vulnerable Areas – Coastline, River Banks and Lake Shorelines and Vulnerable Fe Croagh Patrick View Phh1 B1		CH1 L1
PHH1 B1 L1 Potential conflict with Keel Machair/Menaun Cliffs SAC (001513), Duvillaun Islands SPA (004111) Natura 2000 Site Interactions with RPM: MA054-014002 Field System Interactions with landscape designations: Vulnerable Areas – Coastline, River Banks and Lake Shorelines Keem Bay PHH1 B1 L1 Potential conflict with Croaghaun/Slievemore SAC (001955), Bills Rock SPA (004177) Natura 2000 Site Interactions with RPM: MA053-03002 Altar, MA053-003008 Standing Stone, MA053-003003 Settlement Cluster Interactions with architectural designations:- Bridge 31305302 Interactions with landscape designations: Vulnerable Areas – Coastline, River Banks and Lake Shorelines and Vulnerable Fe Croagh Patrick View PHH1 B1	te	
Potential conflict with Keel Machair/Menaun Cliffs SAC (001513), Duvillaun Islands SPA (004111) Natura 2000 Site Interactions with RPM: MA054-014002 Field System Interactions with landscape designations: Vulnerable Areas – Coastline, River Banks and Lake Shorelines Keem Bay Phh1 B1 L1 Potential conflict with Croaghaun/Slievemore SAC (001955), Bills Rock SPA (004177) Natura 2000 Site Interactions with RPM: MA053-03002 Altar, MA053-003008 Standing Stone, MA053-003003 Settlement Cluster Interactions with architectural designations: - Bridge 31305302 Interactions with landscape designations: Vulnerable Areas – Coastline, River Banks and Lake Shorelines and Vulnerable Fe Croagh Patrick View PHH1 B1	ח ח ח	C1 M1 M2 M3
Potential conflict with Keel Machair/Menaun Cliffs SAC (001513), Duvillaun Islands SPA (004111) Natura 2000 Site Interactions with RPM: MA054-014002 Field System Interactions with landscape designations: Vulnerable Areas – Coastline, River Banks and Lake Shorelines Keem Bay Phh1 B1 L1 Potential conflict with Croaghaun/Slievemore SAC (001955), Bills Rock SPA (004177) Natura 2000 Site Interactions with RPM: MA053-03002 Altar, MA053-003008 Standing Stone, MA053-003003 Settlement Cluster Interactions with architectural designations:- Bridge 31305302 Interactions with landscape designations: Vulnerable Areas – Coastline, River Banks and Lake Shorelines and Vulnerable Fe Croagh Patrick View PHH1 B1	. B2 B3	PHH2 B1 B2 B3
Interactions with RPM: MA054-014002 Field System Interactions with landscape designations: Vulnerable Areas – Coastline, River Banks and Lake Shorelines Keem Bay Phh1 B1 L1 Potential conflict with Croaghaun/Slievemore SAC (001955), Bills Rock SPA (004177) Natura 2000 Site Interactions with RPM: MA053-03002 Altar, MA053-003008 Standing Stone, MA053-003003 Settlement Cluster Interactions with architectural designations:- Bridge 31305302 Interactions with landscape designations: Vulnerable Areas – Coastline, River Banks and Lake Shorelines and Vulnerable Fe Croagh Patrick View PHH1 B1		S1 W1 W2 W3
Interactions with RPM: MA054-014002 Field System Interactions with landscape designations: Vulnerable Areas – Coastline, River Banks and Lake Shorelines Keem Bay PHH1 B1 L1 Potential conflict with Croaghaun/Slievemore SAC (001955), Bills Rock SPA (004177) Natura 2000 Site Interactions with RPM: MA053-03002 Altar, MA053-003008 Standing Stone, MA053-003003 Settlement Cluster Interactions with architectural designations:- Bridge 31305302 Interactions with landscape designations: Vulnerable Areas – Coastline, River Banks and Lake Shorelines and Vulnerable Fe Croagh Patrick View PHH1 B1		CH1 L1
PHH1 B1 L1 Potential conflict with Croaghaun/Slievemore SAC (001955), Bills Rock SPA (004177) Natura 2000 Site Interactions with RPM: MA053-03002 Altar, MA053-003008 Standing Stone, MA053-003003 Settlement Cluster Interactions with architectural designations:- Bridge 31305302 Interactions with landscape designations: Vulnerable Areas – Coastline, River Banks and Lake Shorelines and Vulnerable Fe Croagh Patrick View PHH1 B1	I	CHILI
Potential conflict with Croaghaun/Slievemore SAC (001955), Bills Rock SPA (004177) Natura 2000 Site Interactions with RPM: MA053-03002 Altar, MA053-003008 Standing Stone, MA053-003003 Settlement Cluster Interactions with architectural designations:- Bridge 31305302 Interactions with landscape designations: Vulnerable Areas – Coastline, River Banks and Lake Shorelines and Vulnerable Fe Croagh Patrick View PHH1 B1		
Potential conflict with Croaghaun/Slievemore SAC (001955), Bills Rock SPA (004177) Natura 2000 Site Interactions with RPM: MA053-03002 Altar, MA053-003008 Standing Stone, MA053-003003 Settlement Cluster Interactions with architectural designations:- Bridge 31305302 Interactions with landscape designations: Vulnerable Areas – Coastline, River Banks and Lake Shorelines and Vulnerable Fe Croagh Patrick View PHH1 B1	. B2 B3	C1 M1 M2 M3
Interactions with RPM: MA053-03002 Altar, MA053-003008 Standing Stone, MA053-003003 Settlement Cluster Interactions with architectural designations:- Bridge 31305302 Interactions with landscape designations: Vulnerable Areas – Coastline, River Banks and Lake Shorelines and Vulnerable Fe Croagh Patrick View PHH1 B1		PHH2 B1 B2 B3
Interactions with RPM: MA053-03002 Altar, MA053-003008 Standing Stone, MA053-003003 Settlement Cluster Interactions with architectural designations:- Bridge 31305302 Interactions with landscape designations: Vulnerable Areas – Coastline, River Banks and Lake Shorelines and Vulnerable Fe Croagh Patrick View PHH1 B1		S1 W1 W2 W3
Interactions with RPM: MA053-03002 Altar, MA053-003008 Standing Stone, MA053-003003 Settlement Cluster Interactions with architectural designations:- Bridge 31305302 Interactions with landscape designations: Vulnerable Areas – Coastline, River Banks and Lake Shorelines and Vulnerable Fe Croagh Patrick View PHH1 B1		CH1 CH2 L1
Croagh Patrick View PHH1 B1		
L1	. B2 B3	C1 M1 M2 M3
		PHH2 B1 B2 B3
		S1 W1 W2 W3
		CH1 CH2 L1
Potential conflict with Clew Bay Complex SAC (001482), Owenduff/Nephin Complex SPA (004098) Natura 2000 Site Interactions with RPM: MA087-046 Redundant record - previously listed as Togher, MA087-044002 Redundant rec		

Interactions with architectural designations: Croaghpatrick Hotel 31308706

	PHH1 B1 B2 B3	C1 M1 M2 M3
old Head	L1	PHH2 B1 B2 B3
		S1 W1 W2 W3
		CH1 L1
Potential conflict with Oldhead Wood (000532), Clare Island SPA (004136) Natura 2000 Sit		CHILI
nteractions with RPM: MA086-012 Midden, MA086-018 Midden	C	
interactions with landscape designations: Vulnerable Areas – Coastline, River Banks and La	ake Shorelines and Vulnerable Features - Skylines	
Roonagh Pier/Quay (Embarkation Point for 69,70)	PHH1 B1 B2 B3	C1 M1 M2 M3
(condition)	L1	PHH2 B1 B2 B3
		S1 W1 W2 W3
		CH1 L1
Potential conflict with Lough Cahasy Lough Baun and Roonah Lough, Clare Island Natura 2	000 Site	
nteractions with landscape designations: Vulnerable Areas – Coastline, River Banks and La		
Clare Island	PHH1 B1 B2 B3	C1 M1 M2 M3
	L1	PHH2 B1 B2 B3
		S1 W1 W2 W3
		CH1 L1
Potential conflict with Clare Island Cliffs SAC (002243), Clare Island SPA (004136) Natura 2	2000 Sites	1
interactions with RPM: MA085-078 Midden, MA085-023001 Castle, MA085-023002 Promon		
interactions with landscape designations: Vulnerable Areas – Coastline, River Banks and La		
Inishturk	PHH1 B1 B2 B3	C1 M1 M2 M3
	L1	PHH2 B1 B2 B3
		S1 W1 W2 W3
		CH1 L1
Potential conflict with Inishbofin and Inishshark SAC (000278), High Island, Inishshark and	Davillaun SPA (004144) Natura 2000 Site	CHILI
		CHILI
interactions with landscape designations: Vulnerable Areas – Coastline, River Banks and La		C1 M1 M2 M3
interactions with landscape designations: Vulnerable Areas – Coastline, River Banks and La	ake Shorelines	
interactions with landscape designations: Vulnerable Areas – Coastline, River Banks and La	PHH1 B1 B2 B3	C1 M1 M2 M3
Interactions with landscape designations: Vulnerable Areas – Coastline, River Banks and La Carrownisky Strand	PHH1 B1 B2 B3 L1	C1 M1 M2 M3 PHH2 B1 B2 B3 S1 W1 W2 W3 CH1 L1
Conteractions with landscape designations: Vulnerable Areas – Coastline, River Banks and Lace Carrownisky Strand Potential conflict with Lough Cahasy, Lough Baun and Roonah Lough SAC (001529) and Cr	PHH1 B1 B2 B3 L1 Poss Lough (Killadoon) SPA (000484) Natura 2000 Sit	C1 M1 M2 M3 PHH2 B1 B2 B3 S1 W1 W2 W3 CH1 L1
Carrownisky Strand Potential conflict with Lough Cahasy, Lough Baun and Roonah Lough SAC (001529) and Crinteractions with RPM:MA095-001, Midden, MA095-023002 Cross-inscribed stone, MA095-0	PHH1 B1 B2 B3 L1 ross Lough (Killadoon) SPA (000484) Natura 2000 Sit 032002 Midden, MA095-033 Midden	C1 M1 M2 M3 PHH2 B1 B2 B3 S1 W1 W2 W3 CH1 L1
Conteractions with landscape designations: Vulnerable Areas – Coastline, River Banks and Lace Carrownisky Strand Potential conflict with Lough Cahasy, Lough Baun and Roonah Lough SAC (001529) and Cr	PHH1 B1 B2 B3 L1 ross Lough (Killadoon) SPA (000484) Natura 2000 Sit 032002 Midden, MA095-033 Midden ake Shorelines	C1 M1 M2 M3 PHH2 B1 B2 B3 S1 W1 W2 W3 CH1 L1
Carrownisky Strand Potential conflict with Lough Cahasy, Lough Baun and Roonah Lough SAC (001529) and Crinteractions with RPM:MA095-001, Midden, MA095-023002 Cross-inscribed stone, MA095-0	PHH1 B1 B2 B3 L1 ross Lough (Killadoon) SPA (000484) Natura 2000 Sit 032002 Midden, MA095-033 Midden	C1 M1 M2 M3 PHH2 B1 B2 B3 S1 W1 W2 W3 CH1 L1
Carrownisky Strand Potential conflict with Lough Cahasy, Lough Baun and Roonah Lough SAC (001529) and Cranteractions with RPM:MA095-001, Midden, MA095-023002 Cross-inscribed stone, MA095-01, Interactions with landscape designations: Vulnerable Areas — Coastline, River Banks and Landscape designations: Vulnerable Areas — Coastline, River Banks and Landscape designations: Vulnerable Areas — Coastline, River Banks and Landscape designations: Vulnerable Areas — Coastline, River Banks and Landscape designations: Vulnerable Areas — Coastline, River Banks and Landscape designations: Vulnerable Areas — Coastline, River Banks and Landscape designations: Vulnerable Areas — Coastline, River Banks and Landscape designations: Vulnerable Areas — Coastline, River Banks and Landscape designations: Vulnerable Areas — Coastline, River Banks and Landscape designations: Vulnerable Areas — Coastline, River Banks and Landscape designations: Vulnerable Areas — Coastline, River Banks and Landscape designations: Vulnerable Areas — Coastline, River Banks and Landscape designations: Vulnerable Areas — Coastline, River Banks and Landscape designations: Vulnerable Areas — Coastline, River Banks and Landscape designations: Vulnerable Areas — Coastline, River Banks and Landscape designations: Vulnerable Areas — Coastline, River Banks and Landscape designations: Vulnerable Areas — Coastline, River Banks and Landscape designations: Vulnerable Areas — Coastline, River Banks and Landscape designations: Vulnerable Areas — Coastline, River Banks and Landscape designations: Vulnerable Areas — Coastline, River Banks and Landscape designations: Vulnerable Areas — Coastline, River Banks and Landscape designations: Vulnerable Areas — Coastline, River Banks and Landscape designations: Vulnerable Areas — Coastline, River Banks and Landscape designations: Vulnerable Areas — Coastline, River Banks and River Banks	PHH1 B1 B2 B3 L1 ross Lough (Killadoon) SPA (000484) Natura 2000 Sit 032002 Midden, MA095-033 Midden ake Shorelines	C1 M1 M2 M3 PHH2 B1 B2 B3 S1 W1 W2 W3 CH1 L1
Carrownisky Strand Potential conflict with Lough Cahasy, Lough Baun and Roonah Lough SAC (001529) and Cranteractions with RPM:MA095-001, Midden, MA095-023002 Cross-inscribed stone, MA095-01, Interactions with landscape designations: Vulnerable Areas — Coastline, River Banks and Landscape designations: Vulnerable Areas — Coastline, River Banks and Landscape designations: Vulnerable Areas — Coastline, River Banks and Landscape designations: Vulnerable Areas — Coastline, River Banks and Landscape designations: Vulnerable Areas — Coastline, River Banks and Landscape designations: Vulnerable Areas — Coastline, River Banks and Landscape designations: Vulnerable Areas — Coastline, River Banks and Landscape designations: Vulnerable Areas — Coastline, River Banks and Landscape designations: Vulnerable Areas — Coastline, River Banks and Landscape designations: Vulnerable Areas — Coastline, River Banks and Landscape designations: Vulnerable Areas — Coastline, River Banks and Landscape designations: Vulnerable Areas — Coastline, River Banks and Landscape designations: Vulnerable Areas — Coastline, River Banks and Landscape designations: Vulnerable Areas — Coastline, River Banks and Landscape designations: Vulnerable Areas — Coastline, River Banks and Landscape designations: Vulnerable Areas — Coastline, River Banks and Landscape designations: Vulnerable Areas — Coastline, River Banks and Landscape designations: Vulnerable Areas — Coastline, River Banks and Landscape designations: Vulnerable Areas — Coastline, River Banks and Landscape designations: Vulnerable Areas — Coastline, River Banks and Landscape designations: Vulnerable Areas — Coastline, River Banks and Landscape designations: Vulnerable Areas — Coastline, River Banks and Landscape designations: Vulnerable Areas — Coastline, River Banks and Landscape designations: Vulnerable Areas — Coastline, River Banks and River Banks	PHH1 B1 B2 B3 L1 Poss Lough (Killadoon) SPA (000484) Natura 2000 Sit 032002 Midden, MA095-033 Midden ake Shorelines PHH1 B1 B2 B3	C1 M1 M2 M3 PHH2 B1 B2 B3 S1 W1 W2 W3 CH1 L1
Carrownisky Strand Potential conflict with Lough Cahasy, Lough Baun and Roonah Lough SAC (001529) and Credit Carrownisky Strand (201529) and Credit Canada	PHH1 B1 B2 B3 L1 Poss Lough (Killadoon) SPA (000484) Natura 2000 Sit 032002 Midden, MA095-033 Midden ake Shorelines PHH1 B1 B2 B3	C1 M1 M2 M3 PHH2 B1 B2 B3 S1 W1 W2 W3 CH1 L1 e C1 M1 M2 M3 PHH2 B1 B2 B3
Carrownisky Strand Potential conflict with Lough Cahasy, Lough Baun and Roonah Lough SAC (001529) and Crinteractions with RPM:MA095-001, Midden, MA095-023002 Cross-inscribed stone, MA095-0 interactions with landscape designations: Vulnerable Areas – Coastline, River Banks and Laboratoria Strand	PHH1 B1 B2 B3 L1 Poss Lough (Killadoon) SPA (000484) Natura 2000 Sit 032002 Midden, MA095-033 Midden ake Shorelines PHH1 B1 B2 B3 L1	C1 M1 M2 M3 PHH2 B1 B2 B3 S1 W1 W2 W3 CH1 L1 e C1 M1 M2 M3 PHH2 B1 B2 B3 S1 W1 W2 W3
Carrownisky Strand Potential conflict with Lough Cahasy, Lough Baun and Roonah Lough SAC (001529) and Credit Carrownisky Strand (201529) and Credit Canada	PHH1 B1 B2 B3 L1 Poss Lough (Killadoon) SPA (000484) Natura 2000 Sit 032002 Midden, MA095-033 Midden ake Shorelines PHH1 B1 B2 B3 L1 SPA (004031) Natura 2000 Site	C1 M1 M2 M3 PHH2 B1 B2 B3 S1 W1 W2 W3 CH1 L1 e C1 M1 M2 M3 PHH2 B1 B2 B3 S1 W1 W2 W3
Carrownisky Strand Potential conflict with Lough Cahasy, Lough Baun and Roonah Lough SAC (001529) and Createractions with RPM:MA095-001, Midden, MA095-023002 Cross-inscribed stone, MA095-02 interactions with landscape designations: Vulnerable Areas – Coastline, River Banks and Label Cotential conflict with Mweelrea/Sheeffry/Erriff Complex SAC (001932), Inner Galway Bay Stateractions with landscape designations: Vulnerable Areas – Coastline, River Banks and Label Cotential conflict with Mweelrea/Sheeffry/Erriff Complex SAC (001932), Inner Galway Bay Stateractions with landscape designations: Vulnerable Areas – Coastline, River Banks and Label Conflict with Macape designations: Vulnerable Areas – Coastline, River Banks and Label Conflict with Industrial Conflict Wilnerable Areas – Coastline, River Banks and Label Conflict Wilnerable Areas – Coastline, River Banks and Label Conflict Wilnerable Areas – Coastline, River Banks and Label Conflict Wilnerable Areas – Coastline, River Banks and Label Conflict Wilnerable Areas – Coastline, River Banks and Label Conflict Wilnerable Areas – Coastline, River Banks and Label Conflict Wilnerable Areas – Coastline, River Banks and Label Conflict Wilnerable Areas – Coastline, River Banks and Label Conflict Wilnerable Areas – Coastline, River Banks and Label Conflict Wilnerable Areas – Coastline, River Banks and Label Conflict Wilnerable Areas – Coastline, River Banks and Label Conflict Wilnerable Areas – Coastline, River Banks and Label Conflict Wilnerable Areas – Coastline River Banks and Label Conflict Wilnerable Areas – Coastline River Banks and Label Conflict Wilnerable Areas – Coastline River Banks and Label Conflict Wilnerable Areas – Coastline River Banks and Label Conflict Wilnerable Areas – Coastline River Banks and Label Conflict Wilnerable Areas – Coastline River Banks and Label Conflict Wilnerable Areas – Coastline River Banks and Label Conflict Wilnerable Areas – Coastline River Banks and Label Conflict Wilnerable River Banks and Label Conflict Wilnerable River Ban	PHH1 B1 B2 B3 L1 Poss Lough (Killadoon) SPA (000484) Natura 2000 Sit 032002 Midden, MA095-033 Midden ake Shorelines PHH1 B1 B2 B3 L1 SPA (004031) Natura 2000 Site	C1 M1 M2 M3 PHH2 B1 B2 B3 S1 W1 W2 W3 CH1 L1 e C1 M1 M2 M3 PHH2 B1 B2 B3 S1 W1 W2 W3
Carrownisky Strand Potential conflict with Lough Cahasy, Lough Baun and Roonah Lough SAC (001529) and Createractions with RPM:MA095-001, Midden, MA095-023002 Cross-inscribed stone, MA095-02 (Interactions with landscape designations: Vulnerable Areas – Coastline, River Banks and Lace Silver Strand Potential conflict with Mweelrea/Sheeffry/Erriff Complex SAC (001932), Inner Galway Bay Strand	PHH1 B1 B2 B3 L1 Poss Lough (Killadoon) SPA (000484) Natura 2000 Sit D32002 Midden, MA095-033 Midden ake Shorelines PHH1 B1 B2 B3 L1 SPA (004031) Natura 2000 Site ake Shorelines	C1 M1 M2 M3 PHH2 B1 B2 B3 S1 W1 W2 W3 CH1 L1 e C1 M1 M2 M3 PHH2 B1 B2 B3 S1 W1 W2 W3 CH1 L1
Carrownisky Strand Potential conflict with Lough Cahasy, Lough Baun and Roonah Lough SAC (001529) and Createractions with RPM:MA095-001, Midden, MA095-023002 Cross-inscribed stone, MA095-02 (Interactions with landscape designations: Vulnerable Areas – Coastline, River Banks and Lassilver Strand Potential conflict with Mweelrea/Sheeffry/Erriff Complex SAC (001932), Inner Galway Bay Stateractions with landscape designations: Vulnerable Areas – Coastline, River Banks and Lassilver Strand	PHH1 B1 B2 B3 L1 Poss Lough (Killadoon) SPA (000484) Natura 2000 Sit D32002 Midden, MA095-033 Midden ake Shorelines PHH1 B1 B2 B3 L1 SPA (004031) Natura 2000 Site ake Shorelines PHH1 B1 B2 B3 PHH1 B1 B2 B3	C1 M1 M2 M3 PHH2 B1 B2 B3 S1 W1 W2 W3 CH1 L1 e C1 M1 M2 M3 PHH2 B1 B2 B3 S1 W1 W2 W3 CH1 L1 C1 M1 M2 M3

Interactions with landscape designations: Vulnerable Areas – Coastline, River Banks and	d Lake Shorelines and Vulnerable Features - Skylines	
Aasleagh Falls	PHH1 B1 B2 B3	C1 M1 M2 M3
	L1	PHH2 B1 B2 B3
		S1 W1 W2 W3
		CH1 L1
Potential conflict with Mweelrea/Sheeffry/Erriff Complex SAC (001932), Lough Mask SP/	4 (004062) Natura 2000 Site	CHILL
Interactions with landscape designations: Vulnerable Areas – Coastline, River Banks and		
Galway		
Killary Harbour	PHH1 B1 B2 B3	C1 M1 M2 M3
······································	L1	PHH2 B1 B2 B3
		S1 W1 W2 W3
		CH1 L1
Potential conflict with Maumturk Mountains SAC (002008), Illaunonearaun SPA (004114	l) Natura 2000 Site	CITE
Interactions with landscape designations: Landscape Sensitivity Rating -5 , Unique and		
Islands View	PHH1 B1 B2 B3	C1 M1 M2 M3
-5/4/145 7/6/1	L1	PHH2 B1 B2 B3
		S1 W1 W2 W3
		CH1 L1
Potential conflict with Rusheenduff Lough SAC (001311), Illaunoon SPA (004221) Natur		CITE
Interactions with RPM:GA10-040 Midden	a 2000 Site	
Interactions with landscape designations: Landscape Sensitivity Rating – 5, Unique and	1 Outstanding Landscape Value	
Cleggan Harbour (Embarkation Point for 77)	PHH1 B1 B2 B3	C1 M1 M2 M3
Cleggan Harbour (Embarkation Foint for 77)	L1	PHH2 B1 B2 B3
	LI	S1 W1 W2 W3
		CH1 L1
Potential conflict with Aughrusbeg Machair and Lake SAC (001228), Inishbofin, Omey Is	sland and Turbot Island SPA (004231) Natura 2000 Site	
Interactions with landscape designations: Landscape Sensitivity Rating – 5, Unique and		
Inishbofin	PHH1 B1 B2 B3	C1 M1 M2 M3
	L1	PHH2 B1 B2 B3
		S1 W1 W2 W3
		CH1 L1
Potential conflict with Inishbofin and Inishshark SPA (000278), Inishbofin, Omey Island	and Turbot Island SDA (004231) Natura 2000 Site	CHI EI
Interactions with RPM:GA009DO20 Redundant Record – recorded previously as Doonee		
Interactions with landscape designations: Landscape Sensitivity Rating -5 , Unique and		
Omey Island	PHH1 B1 B2 B3	C1 M1 M2 M3
Officy Island	L1	PHH2 B1 B2 B3
	L1	S1 W1 W2 W3
		CH1 L1
Potential conflict with Omey Island Machair SAC (001309), Inishbofin, Omey Island and	Turbot Island CDA (004221) Natura 2000 Cita	CULTI
Interactions with landscape designations: Landscape Sensitivity Rating – 5, Unique and		
Sky Road	PHH1 B1 B2 B3	C1 M1 M2 M3
Sky Rodu	L1	PHH2 B1B2 B3
	LI	S1 W1 W2 W3
		CH1 L1
Debended and Gest with 1/2 and an Dev CAC (0000CF). Trickled Geo. On the last term of the control of the contro	Taland CDA (004224) National 2000 Cita	CULTI
Potential conflict with Kingston Bay SAC (002265), Inishbofin, Omey Island and Turbot	Isiana SPA (UU4231) Natura 2000 Site	

errigimlagh	nique and Outstanding Landscape Value PHH1 B1 B2 B3	C1 M1 M2 M3
	L1	PHH2 B1 B2 B3
		S1 W1 W2 W3
		CH1 L1
otential conflict with Slyne Head Peninsula SAC (002074), Connemara Bog Co	omplex SPA (004181) Natura 2000 Site	
nteractions with landscape designations: Landscape Sensitivity Rating -5 , Un		
Bunowen Bay	PHH1 B1 B2 B3	C1 M1 M2 M3
	L1	PHH2 B1 B2 B3
		S1 W1 W2 W3
		CH1 CH2 L1
otential conflict with Slyne Head Peninsula SAC (002074), Slyne Head Islands	S SPA (000328) Natura 2000 Sites	
nteractions with architectural designations: Aillebrack Quay (30404904)		
nteractions with landscape designations: Landscape Sensitivity Rating – 5, Un		
Port na Feadóige	PHH1 B1 B2 B3	C1 M1 M2 M3
	L1	PHH2 B1 B2 B3
		S1 W1 W2 W3
		CH1 L1
otential conflict with Dog's Bay SAC (001257), Connemara Bog Complex SPA		
nteractions with RPM:GA063-001 Graveyard, GA063-022 Children's burial gro		
nteractions with landscape designations: Landscape Sensitivity Rating – 5, Ur		04.444.440.440
Glinsk Pier	PHH1 B1 B2 B3	C1 M1 M2 M3
	L1	PHH2 B1 B2 B3
		S1 W1 W2 W3
	- Carralas CDA (004101) Natura 2000 Cita	CH1 CH2 L1
otential conflict with Connemara Bog Complex SAC (002034), Connemara Bog		
nteractions with landscape designations: Landscape Sensitivity Rating – 3 (Hi	gh), High Landscape Value	C1 M1 M2 M2
	gh), High Landscape Value PHH1 B1 B2 B3	C1 M1 M2 M3
nteractions with landscape designations: Landscape Sensitivity Rating – 3 (Hi	gh), High Landscape Value	PHH2 B1B2 B3
nteractions with landscape designations: Landscape Sensitivity Rating – 3 (Hi	gh), High Landscape Value PHH1 B1 B2 B3	PHH2 B1B2 B3 S1 W1 W2 W3
nteractions with landscape designations: Landscape Sensitivity Rating – 3 (Hi	gh), High Landscape Value PHH1 B1 B2 B3 L1	PHH2 B1B2 B3
nteractions with landscape designations: Landscape Sensitivity Rating – 3 (Higher Landscape Sensitivity Rating Parket Landscape Sensitivity Rating Parket Landscape Sensitivity Rating Ra	gh), High Landscape Value PHH1 B1 B2 B3 L1	PHH2 B1B2 B3 S1 W1 W2 W3
reach an Phiarsaigh Totential conflict with Connemara Bog Complex SAC (002034), Connemara Bog Complex	gh), High Landscape Value PHH1 B1 B2 B3 L1 g Complex SPA (004181) Natura 2000 Site	PHH2 B1B2 B3 S1 W1 W2 W3
reach an Phiarsaigh Totential conflict with Connemara Bog Complex SAC (002034), Connemara Bog nteractions with RPM:GA065-013 Vernacular House nteractions with architectural designations: Teach an Phiarsaigh, Rosmuc (30-	gh), High Landscape Value PHH1 B1 B2 B3 L1 g Complex SPA (004181) Natura 2000 Site	PHH2 B1B2 B3 S1 W1 W2 W3
reach an Phiarsaigh Potential conflict with Connemara Bog Complex SAC (002034), Connemara Bog nteractions with RPM:GA065-013 Vernacular House nteractions with architectural designations: Teach an Phiarsaigh, Rosmuc (30 nteractions with landscape designations: Area of High Landscape Value	gh), High Landscape Value PHH1 B1 B2 B3 L1 g Complex SPA (004181) Natura 2000 Site	PHH2 B1B2 B3 S1 W1 W2 W3
reach an Phiarsaigh Totential conflict with Connemara Bog Complex SAC (002034), Connemara Bog nteractions with RPM:GA065-013 Vernacular House nteractions with architectural designations: Teach an Phiarsaigh, Rosmuc (30-	gh), High Landscape Value PHH1 B1 B2 B3 L1 g Complex SPA (004181) Natura 2000 Site 406502)	PHH2 B1B2 B3 S1 W1 W2 W3 CH1 CH2 L1
reach an Phiarsaigh Potential conflict with Connemara Bog Complex SAC (002034), Connemara Bog nteractions with RPM:GA065-013 Vernacular House nteractions with architectural designations: Teach an Phiarsaigh, Rosmuc (30 nteractions with landscape designations: Area of High Landscape Value	gh), High Landscape Value PHH1 B1 B2 B3 L1 g Complex SPA (004181) Natura 2000 Site 406502) PHH1 B1 B2 B3	PHH2 B1B2 B3 S1 W1 W2 W3 CH1 CH2 L1
reach an Phiarsaigh Potential conflict with Connemara Bog Complex SAC (002034), Connemara Bog nteractions with RPM:GA065-013 Vernacular House nteractions with architectural designations: Teach an Phiarsaigh, Rosmuc (30 nteractions with landscape designations: Area of High Landscape Value	gh), High Landscape Value PHH1 B1 B2 B3 L1 g Complex SPA (004181) Natura 2000 Site 406502) PHH1 B1 B2 B3	PHH2 B1B2 B3 S1 W1 W2 W3 CH1 CH2 L1 C1 M1 M2 M3 PHH2 B1 B2 B3
reach an Phiarsaigh Totential conflict with Connemara Bog Complex SAC (002034), Connemara Bog nteractions with RPM:GA065-013 Vernacular House nteractions with architectural designations: Teach an Phiarsaigh, Rosmuc (30 interactions with landscape designations: Area of High Landscape Value Droichead Charraig an Logáin	gh), High Landscape Value PHH1 B1 B2 B3 L1 g Complex SPA (004181) Natura 2000 Site 406502) PHH1 B1 B2 B3 L1	PHH2 B1B2 B3 S1 W1 W2 W3 CH1 CH2 L1 C1 M1 M2 M3 PHH2 B1 B2 B3 S1 W1 W2 W3
reach an Phiarsaigh Potential conflict with Connemara Bog Complex SAC (002034), Connemara Bog nteractions with RPM:GA065-013 Vernacular House nteractions with architectural designations: Teach an Phiarsaigh, Rosmuc (30 nteractions with landscape designations: Area of High Landscape Value	gh), High Landscape Value PHH1 B1 B2 B3 L1 g Complex SPA (004181) Natura 2000 Site 406502) PHH1 B1 B2 B3 L1	PHH2 B1B2 B3 S1 W1 W2 W3 CH1 CH2 L1 C1 M1 M2 M3 PHH2 B1 B2 B3 S1 W1 W2 W3
reach an Phiarsaigh Potential conflict with Connemara Bog Complex SAC (002034), Connemara Bog nteractions with RPM:GA065-013 Vernacular House nteractions with architectural designations: Teach an Phiarsaigh, Rosmuc (30 nteractions with landscape designations: Area of High Landscape Value Droichead Charraig an Logáin Potential conflict with Kilkiernan Bay and Islands SAC (002111), Connemara Bog nteractions with RPM:GA078-014 Children's Burial Ground	gh), High Landscape Value PHH1 B1 B2 B3 L1 g Complex SPA (004181) Natura 2000 Site 406502) PHH1 B1 B2 B3 L1 og Complex SPA (004181) Natura 2000 Site	PHH2 B1B2 B3 S1 W1 W2 W3 CH1 CH2 L1 C1 M1 M2 M3 PHH2 B1 B2 B3 S1 W1 W2 W3
reach an Phiarsaigh Potential conflict with Connemara Bog Complex SAC (002034), Connemara Bog nteractions with RPM:GA065-013 Vernacular House nteractions with architectural designations: Teach an Phiarsaigh, Rosmuc (30 nteractions with landscape designations: Area of High Landscape Value Droichead Charraig an Logáin Potential conflict with Kilkiernan Bay and Islands SAC (002111), Connemara Bog Contential conflict with Kilkiernan Bay and Islands SAC (002111), Connemara Bog Contential conflict with Kilkiernan Bay and Islands SAC (002111), Connemara Bog Contential conflict with Kilkiernan Bay and Islands SAC (002111), Connemara Bog Complex SAC (002111), Connemara Bog Com	gh), High Landscape Value PHH1 B1 B2 B3 L1 g Complex SPA (004181) Natura 2000 Site 406502) PHH1 B1 B2 B3 L1 og Complex SPA (004181) Natura 2000 Site	PHH2 B1B2 B3 S1 W1 W2 W3 CH1 CH2 L1 C1 M1 M2 M3 PHH2 B1 B2 B3 S1 W1 W2 W3

Trá an Dóilín	PHH1 B1 B2 B3	C1 M1 M2 M3
a an Donni	L1	PHH2 B1 B2 B3
	L1	S1 W1 W2 W3
	CDA (004404) N. I. 2000 C''	CH1 CH2 L1
otential conflict with Kilkiernan Bay and Islands SAC (002111), Connemara Bog Comple	ex SPA (004181) Natura 2000 Site	
nteractions with RPM:GA090-007 Children's Burial Ground		
nteractions with landscape designations: Area of High Landscape Value		
Calafort Ros an Mhíl (Embarkation Point for 98,99,100)	PHH1 B1 B2 B3	C1 M1 M2 M3
	L1	PHH2 B1 B2 B3
		S1 W1 W2 W3
		CH1 CH2 L1
otential conflict with Connemara Bog Complex SAC (002034), Connemara Bog Complex	SPA (004181) Natura 2000 Site	
nteractions with landscape designations: Area of Medium Landscape Value	,	
nis Oírr (seaport)	PHH1 B1 B2 B3	C1 M1 M2 M3
,	L1	PHH2 B1 B2 B3
		S1 W1 W2 W3
		CH1 CH2 L1
Potential conflict with Inisheer Island SAC (001275), Inishmore Island SAC (000213) Nat	tura 2000 Site	OHE OHE EE
nteractions with landscape designations: Landscape Sensitivity Rating – 5, Unique and (
nis Oírr (airport)	PHH1 B1 B2 B3	C1 M1 M2 M3
ins our (airport)	L1	PHH2 B1 B2 B3
	LI	S1 W1 W2 W3
		CH1 CH2 L1
Potential conflict with Inisheer Island SAC (001275), Inishmore Island SAC (000213) Nat	tura 2000 Site	
Interactions with RPM: GA120-036 House		
nteractions with landscape designations: Landscape Sensitivity Rating – 5, Unique and		
inis Meáin (seaport)	PHH1 B1 B2 B3	C1 M1 M2 M3
	L1	PHH2 B1 B2 B3
		S1 W1 W2 W3
		CH1 L1
Potential conflict with Inishmaan Island SAC (000212), Inishmore Island SAC (000213) N	Natura 2000 Site	· · · · · · · · · · · · · · · · · · ·
nteractions with landscape designations: Landscape Sensitivity Rating – 5, Unique and		
nis Meáin (airport)	PHH1 B1 B2 B3	C1 M1 M2 M3
ins ream (an port)	L1	PHH2 B1 B2 B3
		S1 W1 W2 W3
		CH1 L1
Potential conflict with Inishmaan Island SAC (000212), Inishmore Island SAC (000213) N	Natura 2000 Site	CITE
nteractions with RPM: GA119-072 Mass-rock	valura 2000 SILC	
nteractions with landscape designations: Landscape Sensitivity Rating – 5, Unique and (Outstanding Landscape Value	
		C1 M1 M2 M2
nis Mór (seaport)	PHH1 B1 B2 B3	C1 M1 M2 M3
	L1	PHH2 B1 B2 B3
		S1 W1 W2 W3
		CH1 CH2 L1
Potential conflict with Inishmore Island SAC (000213), Inishmore SPA (004152)Natura 2	000 Site	
nteractions with architectural designations: Factory (30411108), Pier/Jetty (30411107)		

Inis Mór (airport)	nding Landscape Value PHH1 B1 B2 B3	C1 M1 M2 M3
and soon (an porty)	L1	PHH2 B1 B2 B3
		S1 W1 W2 W3
		CH1 L1
Potential conflict with Inishmore Island SAC (000213), Inishmore SPA (004152)Natura 2000 Si	te	CITE
nteractions with landscape designations: Landscape Sensitivity Rating - 5, Unique and Outsta		
Céibh Bhaile na hAbhann	PHH1 B1 B2 B3	C1 M1 M2 M3
	L1	PHH2 B1 B2 B3
		S1 W1 W2 W3
		CH1 L1
Potential conflict with Connemara Bog Complex SAC (002034), Connemara Bog Complex SPA (Interactions with landscape designations: Area of High Landscape Value	004181) Natura 2000 Site	
Aerfort Réigiúnach Chonamara (Embarkation Point for 98,99,100)	PHH1 B1 B2 B3	C1 M1 M2 M3
	L1	PHH2 B1 B2 B3
		S1 W1 W2 W3
		CH1 L1
Potential conflict with Connemara Bog Complex SAC (002034), Connemara Bog Complex SPA (Interactions with landscape designations: Area of High Landscape Value	004181) Natura 2000 Site	
Seanchéibh an Spidéil	PHH1 B1 B2 B3	C1 M1 M2 M3
	L1	PHH2 B1 B2 B3
		S1 W1 W2 W3
		31 W1 W2 W3
		CH1 CH2 L1
Potential conflict with Connemara Bog Complex SAC (002034), Connemara Bog Complex SPA (Interactions with RPM: GA092-021001 Graveyard, GA092-021 Church Interactions with architectural designations: Church/Chapel (30327012) Interactions with landscape designations: Area of Medium to High Landscape Value	004181) Natura 2000 Site	
Interactions with RPM: GA092-021001 Graveyard, GA092-021 Church Interactions with architectural designations: Church/Chapel (30327012) Interactions with landscape designations: Area of Medium to High Landscape Value	004181) Natura 2000 Site PHH1 B1 B2 B3	
Interactions with RPM: GA092-021001 Graveyard, GA092-021 Church Interactions with architectural designations: Church/Chapel (30327012) Interactions with landscape designations: Area of Medium to High Landscape Value		CH1 CH2 L1
Interactions with RPM: GA092-021001 Graveyard, GA092-021 Church Interactions with architectural designations: Church/Chapel (30327012)	PHH1 B1 B2 B3	C1 M1 M2 M3
Interactions with RPM: GA092-021001 Graveyard, GA092-021 Church Interactions with architectural designations: Church/Chapel (30327012) Interactions with landscape designations: Area of Medium to High Landscape Value	PHH1 B1 B2 B3	C1 M1 M2 M3 PHH2 B1 B2 B3
Interactions with RPM: GA092-021001 Graveyard, GA092-021 Church Interactions with architectural designations: Church/Chapel (30327012) Interactions with landscape designations: Area of Medium to High Landscape Value Trá na gCeann Potential conflict with Galway Bay Complex SAC (000268), Inner Galway Bay SPA (004031) Na	PHH1 B1 B2 B3 L1	C1 M1 M2 M3 PHH2 B1 B2 B3 S1 W1 W2 W3
Interactions with RPM: GA092-021001 Graveyard, GA092-021 Church Interactions with architectural designations: Church/Chapel (30327012) Interactions with landscape designations: Area of Medium to High Landscape Value Trá na gCeann Potential conflict with Galway Bay Complex SAC (000268), Inner Galway Bay SPA (004031) Na Interactions with landscape designations: Area of High Landscape Value	PHH1 B1 B2 B3 L1	C1 M1 M2 M3 PHH2 B1 B2 B3 S1 W1 W2 W3
Interactions with RPM: GA092-021001 Graveyard, GA092-021 Church Interactions with architectural designations: Church/Chapel (30327012) Interactions with landscape designations: Area of Medium to High Landscape Value	PHH1 B1 B2 B3 L1 tura 2000 Site	C1 M1 M2 M3 PHH2 B1 B2 B3 S1 W1 W2 W3 CH1 L1
Interactions with RPM: GA092-021001 Graveyard, GA092-021 Church Interactions with architectural designations: Church/Chapel (30327012) Interactions with landscape designations: Area of Medium to High Landscape Value Trá na gCeann Potential conflict with Galway Bay Complex SAC (000268), Inner Galway Bay SPA (004031) Na Interactions with landscape designations: Area of High Landscape Value	PHH1 B1 B2 B3 L1 tura 2000 Site	C1 M1 M2 M3 PHH2 B1 B2 B3 S1 W1 W2 W3 CH1 L1 C1 M1 M2 M3
Interactions with RPM: GA092-021001 Graveyard, GA092-021 Church (Interactions with architectural designations: Church/Chapel (30327012) (Interactions with landscape designations: Area of Medium to High Landscape Value (Interactions with landscape designations: Area of Medium to High Landscape Value (Interactions with Galway Bay Complex SAC (000268), Inner Galway Bay SPA (004031) Natheractions with landscape designations: Area of High Landscape Value (Interactions with Galway Bay SPA (004031) Natheractions with landscape designations: Area of High Landscape Value (Interactions with Galway Bay SPA (004031) Natheractions with landscape designations: Area of High Landscape Value (Interactions with Galway Bay SPA (004031) Natheractions with landscape designations: Area of High Landscape Value (Interactions with Galway Bay SPA (004031) Natheractions with Galway Bay SPA (004031)	PHH1 B1 B2 B3 L1 tura 2000 Site PHH1 B1 B2 B3 L1	C1 M1 M2 M3 PHH2 B1 B2 B3 S1 W1 W2 W3 CH1 L1 C1 M1 M2 M3 PHH2 B1 B2 B3
Interactions with RPM: GA092-021001 Graveyard, GA092-021 Church Interactions with architectural designations: Church/Chapel (30327012) Interactions with landscape designations: Area of Medium to High Landscape Value Frá na gCeann Potential conflict with Galway Bay Complex SAC (000268), Inner Galway Bay SPA (004031) Na Interactions with landscape designations: Area of High Landscape Value Salthill Promenade Potential conflict with Galway Bay Complex SAC (000268), Inner Galway Bay SPA (004031) Na Interactions with architectural designations: Miscellaneous Building (30324003)	PHH1 B1 B2 B3 L1 tura 2000 Site PHH1 B1 B2 B3 L1	C1 M1 M2 M3 PHH2 B1 B2 B3 S1 W1 W2 W3 CH1 L1 C1 M1 M2 M3 PHH2 B1 B2 B3 S1 W1 W2 W3
Interactions with RPM: GA092-021001 Graveyard, GA092-021 Church Interactions with architectural designations: Church/Chapel (30327012) Interactions with landscape designations: Area of Medium to High Landscape Value Trá na gCeann Potential conflict with Galway Bay Complex SAC (000268), Inner Galway Bay SPA (004031) Na Interactions with landscape designations: Area of High Landscape Value Salthill Promenade Potential conflict with Galway Bay Complex SAC (000268), Inner Galway Bay SPA (004031) Na Interactions with architectural designations: Miscellaneous Building (30324003) Interactions with landscape designations: Area of High Landscape Value	PHH1 B1 B2 B3 L1 tura 2000 Site PHH1 B1 B2 B3 L1 tura 2000 Site	C1 M1 M2 M3 PHH2 B1 B2 B3 S1 W1 W2 W3 CH1 L1 C1 M1 M2 M3 PHH2 B1 B2 B3 S1 W1 W2 W3 CH1 CH2 L1
Interactions with RPM: GA092-021001 Graveyard, GA092-021 Church Interactions with architectural designations: Church/Chapel (30327012) Interactions with landscape designations: Area of Medium to High Landscape Value Frá na gCeann Potential conflict with Galway Bay Complex SAC (000268), Inner Galway Bay SPA (004031) Na Interactions with landscape designations: Area of High Landscape Value Fotential conflict with Galway Bay Complex SAC (000268), Inner Galway Bay SPA (004031) Na Interactions with architectural designations: Miscellaneous Building (30324003) Interactions with landscape designations: Area of High Landscape Value	PHH1 B1 B2 B3 L1 tura 2000 Site PHH1 B1 B2 B3 L1 tura 2000 Site PHH1 B1 B2 B3	C1 M1 M2 M3 PHH2 B1 B2 B3 S1 W1 W2 W3 CH1 L1 C1 M1 M2 M3 PHH2 B1 B2 B3 S1 W1 W2 W3 CH1 CH2 L1 C1 M1 M2 M3
Interactions with RPM: GA092-021001 Graveyard, GA092-021 Church Interactions with architectural designations: Church/Chapel (30327012) Interactions with landscape designations: Area of Medium to High Landscape Value Trá na gCeann Potential conflict with Galway Bay Complex SAC (000268), Inner Galway Bay SPA (004031) Na Interactions with landscape designations: Area of High Landscape Value Salthill Promenade Potential conflict with Galway Bay Complex SAC (000268), Inner Galway Bay SPA (004031) Na Interactions with architectural designations: Miscellaneous Building (30324003)	PHH1 B1 B2 B3 L1 tura 2000 Site PHH1 B1 B2 B3 L1 tura 2000 Site	C1 M1 M2 M3 PHH2 B1 B2 B3 S1 W1 W2 W3 CH1 L1 C1 M1 M2 M3 PHH2 B1 B2 B3 S1 W1 W2 W3 CH1 CH2 L1 C1 M1 M2 M3 PHH2 B1 B2 B3 S1 W1 W2 W3 CH1 CH2 L1
Interactions with RPM: GA092-021001 Graveyard, GA092-021 Church Interactions with architectural designations: Church/Chapel (30327012) Interactions with landscape designations: Area of Medium to High Landscape Value Trá na gCeann Potential conflict with Galway Bay Complex SAC (000268), Inner Galway Bay SPA (004031) Na Interactions with landscape designations: Area of High Landscape Value Salthill Promenade Potential conflict with Galway Bay Complex SAC (000268), Inner Galway Bay SPA (004031) Na Interactions with architectural designations: Miscellaneous Building (30324003) Interactions with landscape designations: Area of High Landscape Value	PHH1 B1 B2 B3 L1 tura 2000 Site PHH1 B1 B2 B3 L1 tura 2000 Site PHH1 B1 B2 B3	C1 M1 M2 M3 PHH2 B1 B2 B3 S1 W1 W2 W3 CH1 L1 C1 M1 M2 M3 PHH2 B1 B2 B3 S1 W1 W2 W3 CH1 CH2 L1 C1 M1 M2 M3

	PHH1 B1 B2 B3	C1 M1 M2 M3
aught Beach	L1	PHH2 B1 B2 B3
	LI	S1 W1 W2 W3
		CH1 L1
stantial conflict with Column Pay Complay CAC (000200) Innov Column Pay CDA (0040	121) Notice 2000 Cita	CHILI
otential conflict with Galway Bay Complex SAC (000268), Inner Galway Bay SPA (0040 nteractions with landscape designations: Area of High Landscape Value	31) Natura 2000 Site	
Clare		
	PHH1 B1 B2 B3	C1 M1 M2 M3
laggy Shore	=	
	L1	PHH2 B1 B2 B3
		S1 W1 W2 W3
	224) 14 4 2222 211	CH1 L1
otential conflict with Galway Bay Complex SAC (000268), Inner Galway Bay SPA (0040) onteractions with Unique landscape designations, Unique Landscape Sensitivity and Vu		
nteractions with onlique handscape designations, onlique Landscape sensitivity and vu Ballyvaughan Pier	PHH1 B1 B2 B3	C1 M1 M2 M3
aliyvaughan Pier	L1	PHH2 B1 B2 B3
	LI	
		S1 W1 W2 W3
		CH1 L1
Potential conflict with Galway Bay Complex SAC (000268), Inner Galway Bay SPA (0040	31) Natura 2000 Site	
nteractions with RPM: CL-002-005 Quay		
nteractions with Unique landscape designations, Unique Landscape Sensitivity and Vu		
1urrooghtoohy	PHH1 B1 B2 B3	C1 M1 M2 M3
	L1	PHH2 B1 B2 B3
		S1 W1 W2 W3
		CH1 L1
Potential conflict with Blackhead-Poulsallagh Complex SAC (000020), Inner Galway Bay		
nteractions with RPM:CL001-007002 Fulacht fia, CL001-009 Ringfort – cashel, CL001-0		
		.001-007001 House - 18th/19th century, CL0
Ringfort – cashel, CL001-003 Redundant record, CL001-002 Fulacht fia, CL001-002001 I	Kiln – lime, CL001-005 Fulacht fia	001-007001 House - 18th/19th century, CL0
Ringfort – cashel, CL001-003 Redundant record, CL001-002 Fulacht fia, CL001-002001 Interactions with Unique landscape designations, Unique Landscape Sensitivity and Vu	Kiln – lime, CL001-005 Fulacht fia Ilnerable Landscape Classification	
Ringfort – cashel, CL001-003 Redundant record, CL001-002 Fulacht fia, CL001-002001 I	Kiln – lime, CL001-005 Fulacht fia	001-007001 House - 18th/19th century, CL0 C1 M1 M2 M3
Ringfort – cashel, CL001-003 Redundant record, CL001-002 Fulacht fia, CL001-002001 Interactions with Unique landscape designations, Unique Landscape Sensitivity and Vu	Kiln – lime, CL001-005 Fulacht fia Ilnerable Landscape Classification	C1 M1 M2 M3 PHH2 B1 B2 B3
Ringfort – cashel, CL001-003 Redundant record, CL001-002 Fulacht fia, CL001-002001 Interactions with Unique landscape designations, Unique Landscape Sensitivity and Vu	Kiln – lime, CL001-005 Fulacht fia Ilnerable Landscape Classification PHH1 B1 B2 B3	C1 M1 M2 M3
Ringfort – cashel, CL001-003 Redundant record, CL001-002 Fulacht fia, CL001-002001 Interactions with Unique landscape designations, Unique Landscape Sensitivity and Vu	Kiln – lime, CL001-005 Fulacht fia Ilnerable Landscape Classification PHH1 B1 B2 B3	C1 M1 M2 M3 PHH2 B1 B2 B3
Ringfort – cashel, CL001-003 Redundant record, CL001-002 Fulacht fia, CL001-002001 Interactions with Unique landscape designations, Unique Landscape Sensitivity and Vustanore Beach	Kiln – lime, CL001-005 Fulacht fia ulnerable Landscape Classification PHH1 B1 B2 B3 L1	C1 M1 M2 M3 PHH2 B1 B2 B3 S1 W1 W2 W3
Ringfort – cashel, CL001-003 Redundant record, CL001-002 Fulacht fia, CL001-002001 Interactions with Unique landscape designations, Unique Landscape Sensitivity and Vu	Kiln – lime, CL001-005 Fulacht fia ulnerable Landscape Classification PHH1 B1 B2 B3 L1	C1 M1 M2 M3 PHH2 B1 B2 B3 S1 W1 W2 W3
Ringfort – cashel, CL001-003 Redundant record, CL001-002 Fulacht fia, CL001-002001 Interactions with Unique landscape designations, Unique Landscape Sensitivity and Vularance Beach Potential conflict with Blackhead-Poulsallagh Complex SAC (000020), Inner Galway Bay Interactions with RPM:CL001-001 Hut site	Kiln – lime, CL001-005 Fulacht fia ulnerable Landscape Classification PHH1 B1 B2 B3 L1 SPA (004031) Natura 2000 Site	C1 M1 M2 M3 PHH2 B1 B2 B3 S1 W1 W2 W3
Ringfort – cashel, CL001-003 Redundant record, CL001-002 Fulacht fia, CL001-002001 Interactions with Unique landscape designations, Unique Landscape Sensitivity and Vularance Beach Potential conflict with Blackhead-Poulsallagh Complex SAC (000020), Inner Galway Bay Interactions with RPM:CL001-001 Hut site Interactions with Unique landscape designations, Unique Landscape Sensitivity and Vularance Interactions with Unique landscape designations, Unique Landscape Sensitivity and Vularance Interactions with Unique landscape designations, Unique Landscape Sensitivity and Vularance Interactions with Unique landscape designations, Unique Landscape Sensitivity and Vularance Interactions with Unique Interactions with Un	Kiln – lime, CL001-005 Fulacht fia ulnerable Landscape Classification PHH1 B1 B2 B3 L1 SPA (004031) Natura 2000 Site	C1 M1 M2 M3 PHH2 B1 B2 B3 S1 W1 W2 W3
Ringfort – cashel, CL001-003 Redundant record, CL001-002 Fulacht fia, CL001-002001 Interactions with Unique landscape designations, Unique Landscape Sensitivity and Vularance Beach Potential conflict with Blackhead-Poulsallagh Complex SAC (000020), Inner Galway Bay Interactions with RPM:CL001-001 Hut site	Kiln – lime, CL001-005 Fulacht fia ulnerable Landscape Classification PHH1 B1 B2 B3 L1 SPA (004031) Natura 2000 Site ulnerable Landscape Classification PHH1 B1 B2 B3	C1 M1 M2 M3 PHH2 B1 B2 B3 S1 W1 W2 W3 CH1 L1
Ringfort – cashel, CL001-003 Redundant record, CL001-002 Fulacht fia, CL001-002001 Interactions with Unique landscape designations, Unique Landscape Sensitivity and Vularance Beach Potential conflict with Blackhead-Poulsallagh Complex SAC (000020), Inner Galway Bay Interactions with RPM:CL001-001 Hut site Interactions with Unique landscape designations, Unique Landscape Sensitivity and Vularance Interactions with Unique landscape designations, Unique Landscape Sensitivity and Vularance Interactions with Unique landscape designations, Unique Landscape Sensitivity and Vularance Interactions with Unique landscape designations, Unique Landscape Sensitivity and Vularance Interactions with Unique Interactions with Un	Kiln – lime, CL001-005 Fulacht fia ulnerable Landscape Classification PHH1 B1 B2 B3 L1 SPA (004031) Natura 2000 Site ulnerable Landscape Classification	C1 M1 M2 M3 PHH2 B1 B2 B3 S1 W1 W2 W3 CH1 L1 C1 M1 M2 M3 PHH2 B1 B2 B3
Ringfort – cashel, CL001-003 Redundant record, CL001-002 Fulacht fia, CL001-002001 Interactions with Unique landscape designations, Unique Landscape Sensitivity and Vularance Beach Potential conflict with Blackhead-Poulsallagh Complex SAC (000020), Inner Galway Bay Interactions with RPM:CL001-001 Hut site Interactions with Unique landscape designations, Unique Landscape Sensitivity and Vularance Interactions with Unique landscape designations, Unique Landscape Sensitivity and Vularance Interactions with Unique landscape designations, Unique Landscape Sensitivity and Vularance Interactions with Unique landscape designations, Unique Landscape Sensitivity and Vularance Interactions with Unique Interactions with Un	Kiln – lime, CL001-005 Fulacht fia ulnerable Landscape Classification PHH1 B1 B2 B3 L1 SPA (004031) Natura 2000 Site ulnerable Landscape Classification PHH1 B1 B2 B3	C1 M1 M2 M3 PHH2 B1 B2 B3 S1 W1 W2 W3 CH1 L1 C1 M1 M2 M3 PHH2 B1 B2 B3 S1 W1 W2 W3
Ringfort – cashel, CL001-003 Redundant record, CL001-002 Fulacht fia, CL001-002001 Interactions with Unique landscape designations, Unique Landscape Sensitivity and Vularore Beach Potential conflict with Blackhead-Poulsallagh Complex SAC (000020), Inner Galway Bay Interactions with RPM:CL001-001 Hut site Interactions with Unique landscape designations, Unique Landscape Sensitivity and Vularore (Embarkation Point for 98,99,100)	Kiln – lime, CL001-005 Fulacht fia ulnerable Landscape Classification PHH1 B1 B2 B3 L1 SPA (004031) Natura 2000 Site ulnerable Landscape Classification PHH1 B1 B2 B3 L1	C1 M1 M2 M3 PHH2 B1 B2 B3 S1 W1 W2 W3 CH1 L1 C1 M1 M2 M3 PHH2 B1 B2 B3
Ringfort – cashel, CL001-003 Redundant record, CL001-002 Fulacht fia, CL001-002001 Interactions with Unique landscape designations, Unique Landscape Sensitivity and Vularore Beach Potential conflict with Blackhead-Poulsallagh Complex SAC (000020), Inner Galway Bay interactions with RPM:CL001-001 Hut site interactions with Unique landscape designations, Unique Landscape Sensitivity and Vularore (Embarkation Point for 98,99,100) Potential conflict with Blackhead-Poulsallagh Complex SAC (000020) and Cliffs of Moher	Kiln – lime, CL001-005 Fulacht fia ulnerable Landscape Classification PHH1 B1 B2 B3 L1 SPA (004031) Natura 2000 Site ulnerable Landscape Classification PHH1 B1 B2 B3 L1	C1 M1 M2 M3 PHH2 B1 B2 B3 S1 W1 W2 W3 CH1 L1 C1 M1 M2 M3 PHH2 B1 B2 B3 S1 W1 W2 W3
Ringfort – cashel, CL001-003 Redundant record, CL001-002 Fulacht fia, CL001-002001 Interactions with Unique landscape designations, Unique Landscape Sensitivity and Vularore Beach Potential conflict with Blackhead-Poulsallagh Complex SAC (000020), Inner Galway Bay Interactions with RPM:CL001-001 Hut site Interactions with Unique landscape designations, Unique Landscape Sensitivity and Vularore (Embarkation Point for 98,99,100)	Kiln – lime, CL001-005 Fulacht fia ulnerable Landscape Classification PHH1 B1 B2 B3 L1 SPA (004031) Natura 2000 Site ulnerable Landscape Classification PHH1 B1 B2 B3 L1 SPA (004005) Natura 2000 Site	C1 M1 M2 M3 PHH2 B1 B2 B3 S1 W1 W2 W3 CH1 L1 C1 M1 M2 M3 PHH2 B1 B2 B3 S1 W1 W2 W3

Cliffs of Moher	PHH1 B1 B2 B3	C1 M1 M2 M3
	L1	PHH2 B1 B2 B3
		S1 W1 W2 W3
		CH1 CH2 L1
2. t !	CDA (00400E) Nishara 2000 Cita	CHI CHZ LI
Potential conflict with Blackhead-Poulsallagh Complex SAC (000020) and Cliffs of Moh	er SPA (004005) Natura 2000 Site	
interactions with RPM:CL014-003 Promontory Fort - Coastal		
Interactions with architectural designations: O'Briens Tower (20101408)		
Interactions with Highly Sensitive landscape designations, Unique Landscape Sensitiv		
Clahane	PHH1 B1 B2 B3	C1 M1 M2 M3
	L1	PHH2 B1 B2 B3
		S1 W1 W2 W3
		CH1 L1
Potential conflict with the Inagh River Estuary SAC (000036), Cliffs of Moher SPA (004	1005) Natura 2000 Site	
Interactions with RPM:CL022-002 Ringfort - Cashel	1003) Natara 2000 Site	
Interactions with Highly Sensitive landscape designations, Special Landscape Sensitivi	ty Sancitive/Vulnerable Landscape Classification	
Lehinch Beach	PHH1 B1 B2 B3	C1 M1 M2 M3
Lennich Deach		
	L1	PHH2 B1 B2 B3 S1 W1 W2 W3
		CH1 L1
Potential conflict with the Inagh River Estuary SAC (000036), Cliffs of Moher SPA (004		
Interactions with Highly Sensitive landscape designations, Special Landscape Sensitiv		
Spanish Point	PHH1 B1 B2 B3	C1 M1 M2 M3
	L1	PHH2 B1 B2 B3
		S1 W1 W2 W3
		CH1 CH2 L1
Potential conflict with Carrowmore Point to Spanish Point and Islands SAC (001021), N	Mid-Clare Coast SPA (004182) Natura 2000 Site	<u> </u>
Interactions with architectural designations: Stellas Maris House (20403019), The Reti		
Interactions with Special Landscape Sensitivity, Vulnerable Landscape Classification	(======)	
Doughmore Bay	PHH1 B1 B2 B3	C1 M1 M2 M3
bouginnoic buy	L1	PHH2 B1 B2 B3
		S1 W1 W2 W3
		CH1 L1
Detection conflict with Commence Duran CAC (002250) Mid Claus Coast CDA (00410)	2) National 2000 City	CHILI
Potential conflict with Carrowmore Dunes SAC (002250), Mid-Clare Coast SPA (004182		
Interactions with Special Landscape Sensitivity and Vulnerable Landscape Classificatio		
Kilkee Cliffs	PHH1 B1 B2 B3	C1 M1 M2 M3
	L1	PHH2 B1 B2 B3
		S1 W1 W2 W3
		CH1 L1
Potential conflict with Kilkee Reefs SAC (002264), Illaunonearaun SPA (004114) Natur	ra 2000 Site	<u> </u>
Interactions with RPM:CL055-002 Promontory Fort - Coastal		
Interactions with Special Landscape Sensitivity, Vulnerable Landscape Classification		
Interactions that openial Europeape Sensitively Full Clubic Europeape Clubshicution		

	TOI THE WIID AUGITUE Way Operational Programme	Ţ
Bridges of Ross	PHH1 B1 B2 B3	C1 M1 M2 M3
	L1	PHH2 B1 B2 B3
		S1 W1 W2 W3
		CH1 L1
Potential conflict with Lower River Shannon SAC (002165), Loop Head SPA (004119) Na	tura 2000 Site	
Interactions with Special Landscape Sensitivity, Vulnerable Landscape Classification	tura 2000 Site	
Loop Head	PHH1 B1 B2 B3	C1 M1 M2 M3
•	L1	PHH2 B1 B2 B3
		S1 W1 W2 W3
		CH1 L1
Potential conflict with Lower River Shannon SAC (002165), Loop Head SPA (004119) Na	tura 2000 Site	
Interactions with RPM:CL071-001001 Promontory Fort-Coastal, CL071-001002 Standing		oth Redundant Records
Interactions with Unique Landscape Sensitivity, Vulnerable Landscape Classification	Storie, CEO71 002 Eighthouse, CEO71 003 CEO71 002 D	oth Redundant Records
Carrigaholt Bay	PHH1 B1 B2 B3	C1 M1 M2 M3
sairiganoic bay	L1	PHH2 B1 B2 B3
		S1 W1 W2 W3
		CH1 L1
Determinal conflict with Lawer Diver Channen CAC (0021CE) Diver Channen and Diver Con	Save Februaries CDA (004077) Netrum 2000 Cite	CHILI
Potential conflict with Lower River Shannon SAC (002165), River Shannon and River Fer	gus Estuaries SPA (004077) Natura 2000 Site	
Interactions with RPM:CL065-100002 Gateway, CL065-100001 Castle Tower House, CL0		
Interactions with Special Landscape Sensitivity, Vulnerable-Sensitive Landscape Classific		
Kilrush Marina (Embarkation Point for 111)	PHH1 B1 B2 B3	C1 M1 M2 M3
	L1	PHH2 B1 B2 B3
		S1 W1 W2 W3
		CH1 L1
Potential conflict with Lower River Shannon SAC (002165), River Shannon and River Fer	gus Estuaries SPA (004077) Natura 2000 Site	
Interactions with Highly Sensitive landscape designation		
Cappagh Pier	PHH1 B1 B2 B3	C1 M1 M2 M3
	L1	PHH2 B1 B2 B3
		S1 W1 W2 W3
		CH1 L1
Potential conflict with Lower River Shannon SAC (002165), River Shannon and River Fer-	gus Estuaries SPA (004077) Natura 2000 Site	,
Interactions with Highly Sensitive landscape designation	J	
Scattery Island		
Potential conflict with Lower River Shannon SAC (002165), River Shannon and River Fer-	rous Estuaries SPA (004077) Natura 2000 Site	
Interactions with RPM: CL067-024010 Church, CL067-024008 Church, CL067-024004 Gr		site - holy well CL067-024011 Church CL067-
024012 Graveyard, CL067-024018 Burnt mound, CL067-024024 Habitation site, CL067-		sice fiely well, cloor of for charen, cloor
Interactions with Highly Sensitive landscape designation	-02+009 Castle - dilclassified	
interactions with riighty Sensitive landscape designation		
Killimer to Tarbert Ferry		
Potential conflict with Lower River Shannon SAC (002165), River Shannon and River Fer	gus Estuarios SDA (004077) Natura 2000 Sito	
	gus Escudires SPA (004077) Nacura 2000 Sile	
Interactions with Highly Sensitive landscape designation	BUUL D4 D2 D2	C4 N4 N3 ***
Killimer Port (Killimer to Tarbert Ferry)	PHH1 B1 B2 B3	C1 M1 M2 M3
	L1	PHH2 B1 B2 B3
		S1 W1 W2 W3
		CH1 L1

Interactions with Highly Sensitive landscape designation Tarbert Port (Killimer to Tarbert Ferry)	PHH1 B1 B2 B3	C1 M1 M2 M3
	L1	PHH2 B1 B2 B3
		S1 W1 W2 W3
		CH1 L1
Potential conflict with Lower River Shannon SAC (002165), River Shannon ar	nd River Fergus Estuaries SPA (004077) Natura 2000 Site	<u> </u>
Interactions with RPM:KE003-002 Battery	• , ,	
Interactions with Highly Sensitive landscape designation		
Limerick		
Foynes Island Viewpoint	PHH1 B1 B2 B3	C1 M1 M2 M3
	L1	PHH2 B1 B2 B3
		S1 W1 W2 W3
		CH1 CH2 L1
Potential conflict with Lower River Shannon SAC (002165), River Shannon ar		
Interactions with architectural designations: Shannon Foynes Port Company	– Millers House (21829003)	
Kerry		
Carrigafoyle Castle	PHH1 B1 B2 B3	C1 M1 M2 M3
	L1	PHH2 B1 B2 B3
		S1 W1 W2 W3
Potential conflict with Lower River Shannon SAC (002165), River Shannon ar Interactions with RPM:KE002-045 Castle – Tower, KE002-044 Enclosure, KE0 Interactions with architectural designations: Kielton Farm Yard Complex (213)	002-043001 Church, KE002-043002 Enclosure	CH1 CH2 L1
Interactions with RPM:KE002-045 Castle – Tower, KE002-044 Enclosure, KE0 Interactions with architectural designations: Kielton Farm Yard Complex (213 Interactions with Sensitive Landscape Area	002-043001 Church, KE002-043002 Enclosure 300207)	CH1 CH2 L1
Interactions with RPM:KE002-045 Castle – Tower, KE002-044 Enclosure, KE0 Interactions with architectural designations: Kielton Farm Yard Complex (213	002-043001 Church, KE002-043002 Enclosure 800207) PHH1 B1 B2 B3	C1 M1 M2 M3
Interactions with RPM:KE002-045 Castle – Tower, KE002-044 Enclosure, KE0 Interactions with architectural designations: Kielton Farm Yard Complex (213 Interactions with Sensitive Landscape Area	002-043001 Church, KE002-043002 Enclosure 300207)	C1 M1 M2 M3 PHH2 B1 B2 B3
Interactions with RPM:KE002-045 Castle – Tower, KE002-044 Enclosure, KE0 Interactions with architectural designations: Kielton Farm Yard Complex (213 Interactions with Sensitive Landscape Area	002-043001 Church, KE002-043002 Enclosure 800207) PHH1 B1 B2 B3	C1 M1 M2 M3 PHH2 B1 B2 B3 S1 W1 W2 W3
Interactions with RPM:KE002-045 Castle – Tower, KE002-044 Enclosure, KE0 Interactions with architectural designations: Kielton Farm Yard Complex (213 Interactions with Sensitive Landscape Area Beale Strand	002-043001 Church, KE002-043002 Enclosure 800207) PHH1 B1 B2 B3 L1	C1 M1 M2 M3 PHH2 B1 B2 B3
Interactions with RPM:KE002-045 Castle – Tower, KE002-044 Enclosure, KE0 Interactions with architectural designations: Kielton Farm Yard Complex (213 Interactions with Sensitive Landscape Area Beale Strand Potential conflict with Lower River Shannon SAC (002165), River Shannon ar	002-043001 Church, KE002-043002 Enclosure 800207) PHH1 B1 B2 B3 L1	C1 M1 M2 M3 PHH2 B1 B2 B3 S1 W1 W2 W3
Interactions with RPM:KE002-045 Castle – Tower, KE002-044 Enclosure, KE0 Interactions with architectural designations: Kielton Farm Yard Complex (213 Interactions with Sensitive Landscape Area Beale Strand Potential conflict with Lower River Shannon SAC (002165), River Shannon ar Interactions with Sensitive Landscape Area	002-043001 Church, KE002-043002 Enclosure 800207) PHH1 B1 B2 B3 L1	C1 M1 M2 M3 PHH2 B1 B2 B3 S1 W1 W2 W3 CH1 L1
Interactions with RPM:KE002-045 Castle – Tower, KE002-044 Enclosure, KE0 Interactions with architectural designations: Kielton Farm Yard Complex (213 Interactions with Sensitive Landscape Area Beale Strand Potential conflict with Lower River Shannon SAC (002165), River Shannon ar	002-043001 Church, KE002-043002 Enclosure 800207) PHH1 B1 B2 B3 L1 and River Fergus Estuaries SPA (004077) Natura 2000 Site	C1 M1 M2 M3 PHH2 B1 B2 B3 S1 W1 W2 W3
Interactions with RPM:KE002-045 Castle – Tower, KE002-044 Enclosure, KE0 Interactions with architectural designations: Kielton Farm Yard Complex (213 Interactions with Sensitive Landscape Area Beale Strand Potential conflict with Lower River Shannon SAC (002165), River Shannon ar Interactions with Sensitive Landscape Area	002-043001 Church, KE002-043002 Enclosure 800207) PHH1 B1 B2 B3 L1 and River Fergus Estuaries SPA (004077) Natura 2000 Site PHH1 B1 B2 B3	C1 M1 M2 M3 PHH2 B1 B2 B3 S1 W1 W2 W3 CH1 L1 C1 M1 M2 M3
Interactions with RPM:KE002-045 Castle – Tower, KE002-044 Enclosure, KE0 Interactions with architectural designations: Kielton Farm Yard Complex (213 Interactions with Sensitive Landscape Area Beale Strand Potential conflict with Lower River Shannon SAC (002165), River Shannon ar Interactions with Sensitive Landscape Area Ballybunion Beach	PHH1 B1 B2 B3 L1	C1 M1 M2 M3 PHH2 B1 B2 B3 S1 W1 W2 W3 CH1 L1 C1 M1 M2 M3 PHH2 B1 B2 B3
Interactions with RPM:KE002-045 Castle – Tower, KE002-044 Enclosure, KE0 Interactions with architectural designations: Kielton Farm Yard Complex (213 Interactions with Sensitive Landscape Area Beale Strand Potential conflict with Lower River Shannon SAC (002165), River Shannon ar Interactions with Sensitive Landscape Area Ballybunion Beach Potential conflict with Lower River Shannon SAC (002165), Kerry Head SPA (PHH1 B1 B2 B3 L1 O04189) Natura 2000 Site	C1 M1 M2 M3 PHH2 B1 B2 B3 S1 W1 W2 W3 CH1 L1 C1 M1 M2 M3 PHH2 B1 B2 B3 S1 W1 W2 W3
Interactions with RPM:KE002-045 Castle – Tower, KE002-044 Enclosure, KE0 Interactions with architectural designations: Kielton Farm Yard Complex (213 Interactions with Sensitive Landscape Area Beale Strand Potential conflict with Lower River Shannon SAC (002165), River Shannon ar Interactions with Sensitive Landscape Area Ballybunion Beach Potential conflict with Lower River Shannon SAC (002165), Kerry Head SPA (Interactions with RPM:KE004031005 Caste/Tower, KE004-031003 Souterrain	PHH1 B1 B2 B3 L1 O04189) Natura 2000 Site	C1 M1 M2 M3 PHH2 B1 B2 B3 S1 W1 W2 W3 CH1 L1 C1 M1 M2 M3 PHH2 B1 B2 B3 S1 W1 W2 W3
Interactions with RPM:KE002-045 Castle – Tower, KE002-044 Enclosure, KE0 Interactions with architectural designations: Kielton Farm Yard Complex (213 Interactions with Sensitive Landscape Area Beale Strand Potential conflict with Lower River Shannon SAC (002165), River Shannon ar Interactions with Sensitive Landscape Area Ballybunion Beach Potential conflict with Lower River Shannon SAC (002165), Kerry Head SPA (Interactions with RPM:KE004031005 Caste/Tower, KE004-031003 Souterrain Interactions with architectural designations: Church/Chapel (21400118)	PHH1 B1 B2 B3 L1 O04189) Natura 2000 Site	C1 M1 M2 M3 PHH2 B1 B2 B3 S1 W1 W2 W3 CH1 L1 C1 M1 M2 M3 PHH2 B1 B2 B3 S1 W1 W2 W3
Interactions with RPM:KE002-045 Castle – Tower, KE002-044 Enclosure, KE0 Interactions with architectural designations: Kielton Farm Yard Complex (213 Interactions with Sensitive Landscape Area Beale Strand Potential conflict with Lower River Shannon SAC (002165), River Shannon ar Interactions with Sensitive Landscape Area Ballybunion Beach Potential conflict with Lower River Shannon SAC (002165), Kerry Head SPA (Interactions with RPM:KE004031005 Caste/Tower, KE004-031003 Souterrain Interactions with architectural designations: Church/Chapel (21400118) Interactions with Sensitive Landscape Area	PHH1 B1 B2 B3	C1 M1 M2 M3 PHH2 B1 B2 B3 S1 W1 W2 W3 CH1 L1 C1 M1 M2 M3 PHH2 B1 B2 B3 S1 W1 W2 W3 CH1 CH2 L1
Interactions with RPM:KE002-045 Castle – Tower, KE002-044 Enclosure, KE0 Interactions with architectural designations: Kielton Farm Yard Complex (213 Interactions with Sensitive Landscape Area Beale Strand Potential conflict with Lower River Shannon SAC (002165), River Shannon ar Interactions with Sensitive Landscape Area Ballybunion Beach Potential conflict with Lower River Shannon SAC (002165), Kerry Head SPA (Interactions with RPM:KE004031005 Caste/Tower, KE004-031003 Souterrain Interactions with architectural designations: Church/Chapel (21400118)	PHH1 B1 B2 B3 L1 PHH1 B1 B2 B3 PHH1	C1 M1 M2 M3 PHH2 B1 B2 B3 S1 W1 W2 W3 CH1 L1 C1 M1 M2 M3 PHH2 B1 B2 B3 S1 W1 W2 W3 CH1 CH2 L1 C1 M1 M2 M3
Interactions with RPM:KE002-045 Castle – Tower, KE002-044 Enclosure, KE0 Interactions with architectural designations: Kielton Farm Yard Complex (213 Interactions with Sensitive Landscape Area Beale Strand Potential conflict with Lower River Shannon SAC (002165), River Shannon ar Interactions with Sensitive Landscape Area Ballybunion Beach Potential conflict with Lower River Shannon SAC (002165), Kerry Head SPA (Interactions with RPM:KE004031005 Caste/Tower, KE004-031003 Souterrain Interactions with architectural designations: Church/Chapel (21400118) Interactions with Sensitive Landscape Area	PHH1 B1 B2 B3	C1 M1 M2 M3 PHH2 B1 B2 B3 S1 W1 W2 W3 CH1 L1 C1 M1 M2 M3 PHH2 B1 B2 B3 S1 W1 W2 W3 CH1 CH2 L1 C1 M1 M2 M3 PHH2 B1 B2 B3 S1 W1 W2 W3 CH1 CH2 L1
Interactions with RPM:KE002-045 Castle – Tower, KE002-044 Enclosure, KE0 Interactions with architectural designations: Kielton Farm Yard Complex (213 Interactions with Sensitive Landscape Area Beale Strand Potential conflict with Lower River Shannon SAC (002165), River Shannon ar Interactions with Sensitive Landscape Area Ballybunion Beach Potential conflict with Lower River Shannon SAC (002165), Kerry Head SPA (Interactions with RPM:KE004031005 Caste/Tower, KE004-031003 Souterrain Interactions with architectural designations: Church/Chapel (21400118) Interactions with Sensitive Landscape Area	PHH1 B1 B2 B3 L1 PHH1 B1 B2 B3 PHH1	C1 M1 M2 M3 PHH2 B1 B2 B3 S1 W1 W2 W3 CH1 L1 C1 M1 M2 M3 PHH2 B1 B2 B3 S1 W1 W2 W3 CH1 CH2 L1 C1 M1 M2 M3

	D11114 D4 D0 D0	04 144 140 140
Banna Strand	PHH1 B1 B2 B3	C1 M1 M2 M3
	L1	PHH2 B1 B2 B3
		S1 W1 W2 W3
		CH1 L1
Potential conflict with Akeragh, Banna and Barrow Harbour SAC (000332), Tralee Bay Complex SPA Interactions with Sensitive Landscape Area	A (004188) Natura 2000 Site	
Fenit Beach (Embarkation Point for 119)	PHH1 B1 B2 B3	C1 M1 M2 M3
	L1	PHH2 B1 B2 B3
		S1 W1 W2 W3
		CH1 L1
Potential conflict with Tralee Bay and Magharees Peninsula, West to Cloghane SAC (002070), Trale	ee Bay Complex SPA (004188) Natura 2000 S	
Interactions with Sensitive Landscape Area Samphire Island		
Samphire Island Potential conflict with Tralee Bay and Magharees Peninsula, West to Cloghane SAC (002070), Trale	as Pay Campley CDA (004100) Natura 2000 C	ita
Interactions with Sensitive Landscape Area		
Castlegregory Beach	PHH1 B1 B2 B3	C1 M1 M2 M3
	L1	PHH2 B1 B2 B3
		S1 W1 W2 W3
		CH1 L1
Potential conflict with Tralee Bay and Magharees Peninsula, West to Cloghane SAC (002070), Trale Interactions with Sensitive Landscape Area	ee Bay Complex SPA (004188) Natura 2000 S	ite
Sròn Bhroin	PHH1 B1 B2 B3	C1 M1 M2 M3
	L1	PHH2 B1 B2 B3
		S1 W1 W2 W3
		CH1 L1
Potential conflict with Mount Brandon SAC (000375), Dingle Peninsula SPA (004153) Natura 2000 s Interactions with Sensitive Landscape Area	site	
An Chonair	PHH1 B1 B2 B3	C1 M1 M2 M3
ar choran	L1	PHH2 B1 B2 B3
		S1 W1 W2 W3
		CH1 L1
Potential conflict with Mount Brandon SAC (000375), Dingle Peninsula SPA (004153) Natura 2000 s	site	CHILI
Interactions with Sensitive Landscape Area		
Ceann Sléibhe	PHH1 B1 B2 B3	C1 M1 M2 M3
	L1	PHH2 B1 B2 B3
		S1 W1 W2 W3
		CH1 L1
Potential conflict with Blasket Islands SAC (002172), Dingle Peninsula SPA (004153) Natura 2000 S	Site	
Interactions with RPM: KE052-18802 Southerrain, KE052-188005, KE052-188006, KE052-188007, J		88003 Cross-slah
Interactions with Kersi Reosz 1992 Southerfalli, Reosz 1990, Reosz	12002 100000, 112002 100 Clocking 112002 1	55555 51655 5165/
Radharc na mBlascaodaí	PHH1 B1 B2 B3	C1 M1 M2 M3
kannarc na mkiascannai		PHH2 B1 B2 B3
Kadnarc na mbiascaodai	1	
KAGNATC NA MBIASCAGGAI	L1	
Kagnarc na mbiascaogai	Li	S1 W1 W2 W3 CH1 L1

Potential conflict with Blasket Islands SAC (002172), Dingle Peninsula SPA (004153) Natura 2000 Site Interactions with RPM: KE052-019 Promontory Fort - Coastal Interactions with Sensitive Landscape Area An Biascaod Mór PhH1 B1 B2 B3 C1 M1 M2 M3 Potential conflict with Blasket Islands SAC (002172) and Blasket Islands SPA (00408) Natura 2000 Site Interactions with RPM: KE051-0040 House - 18th/19th century, KE051-003 His ste, KE051-009001 His ste, KE051-009002 His ste, KE051-006001 Clochan, KE051-006002 Clochan, KE051-006002 Clochan, KE051-006002 Clochan, KE051-006000 Clochan, KE051-006002 Clochan, KE051-006002 Clochan, KE051-006000 Clochan, KE051-006	Interactions with Sensitive Landscape Area Cé Dhún Chaoin (Embarkation Point for 125)	PHH1 B1 B2 B3	C1 M1 M2 M3
Petential conflict with Blasket Islands SAC (002172), Dingle Peninsula SPA (004153) Natura 2000 Site Interactions with RPM: KE052-019 Promontory Fort - Coastal Interactions with Sensitive Landscape Area An Blascaod Mór Potential conflict with Blasket Islands SAC (002172) and Blasket Islands SPA (00408) Natura 2000 Site Interactions with RPM: KE051-0014 House - 18th/19th century, KE051-003 Hut site, KE051-009002 Hut site, KE051-000001 Clochan, KE051-000000 Clochan, KE051-000000 Clochan, KE051-000000 Clochan, KE051-0000000 Clochan, KE051-0000000 Clochan, KE051-00000000 Clochan, KE051-0000000 Clochan, KE051-000000 Clochan, KE051-0000000 Clochan, KE051-000000 Clochan, KE051-000000 Clochan, KE051-0000000 Clochan, KE051-000000 Clochan, KE051-00000 Clochan, KE051-000000 Clochan, KE051-00000 Clochan, KE0	Ce Diluii Cilaolii (Eliibarkatioli Poliit ioi 125)		
Potential conflict with Blasket Islands SAC (002172), Dingle Peninsula SPA (004153) Natura 2000 Site Interactions with RPM: KE052-019 Promontory Fort - Coastal Interactions with Sensitive Landscape Area An Blascaod Mór PHH1 B1 B2 B3		LI	
Potential conflict with Blasket Islands SAC (002172), Dingle Peninsula SPA (004153) Natura 2000 Site Interactions with Sensitive Landscape Area An Biascaod Mór PhH1 B1 B2 B3 L1 M1 M2 M3 PPH2 B1 B2 B3 L1 M1			
Interactions with RPM: KE052-019 Promontory Fort - Coastal Interactions with Sensitive Landscape Area An Biascaod Mór An Bi			CH1 L1
PHH1 B1 B2 B3		tura 2000 Site	
Presential conflict with Blasket Islands SAC (002172) and Blasket Islands SPA (004008) Natura 2000 Site Interactions with RPM: KE051-014 House - 18th/19th century, KE051-00030 Clochan, KE051-002003 Cloidran, KE051-00203 Cloidran, KE051-00200			
Potential conflict with Blasket Islands SAC (002172) and Blasket Islands SPA (004008) Natura 2000 Site Interactions with RPM: KE051-014 House - 18th/19th century, KE051-003 Hut site, KE051-009001 Plut site, KE051-009001 Clochan, KE051-002003 Clochan, KE051-002003 Children's burial ground, KE051-00200 Clochan, KE051-002001 Castler - unclassified, KE051-002002 Church, KE051-00300 Clochan, KE051-002003 Children's burial ground, KE051-00200 Redundant record, KE051-002001 Castler - unclassified, KE051-002002 Church, KE051-00300 Plut site, KE051-00300			
Potential conflict with Blasket Islands SAC (002172) and Blasket Islands SPA (004008) Natura 2000 Site Interactions with RPM: KE051-014 House - 18th/19th century, KE051-003 Hut site, KE051-000000 Clochan, KE051-0060001 Clochan, KE051-0060001 Clochan, KE051-000000 Clochan, KE051-0000000 Clochan, KE051-000000 Clochan, KE051-00000	An Blascaod Mór	PHH1 B1 B2 B3	
CHI CH2 L1		L1	
Potential conflict with Blasket Islands SAC (002172) and Blasket Islands SPA (00408) Natura 2000 Stet Interactions with Sensitive Landscape Area Cuan an Daingin (Embarkation Point for 125) Potential conflict with Blasket Islands SAC (002172), Dingle Peninsula SPA (004153) Natura 2000 site Interactions with Sensitive Landscape Area Ci M1 M2 M3 Potential conflict with Mount Brandon SAC (000343) Natura 2000 Sites Interactions with Sensitive Landscape Area Ci M1 M2 M3 Potential conflict with Castlemaine Harbour SAC (000343) Natura 2000 Sites Interactions with Sensitive Landscape Area Ci M1 M2 M3 Potential conflict with Castlemaine Harbour SAC (000343) Natura 2000 Sites Interactions with RPM: KE045-087 Ringfort-Rath Interactions with RPM: KE045-087 Ringfort-Rath Interactions with Sensitive Landscape Area Consider Strand PHH1 B1 B2 B3 Ci M1 M2 M3 PHH2 B1 B2 B3 Si W1 W2 W3 Ci M1 M2 M3 PHH1 B1 B2 B3 L1 Ci M1 M2 M3 PHH1 B1 B2 B3 L1 Ci M1 M2 M3 PHH1 B1 B2 B3 L1 PHH1 B1 B2 B3 L1 Ci M1 M2 M3 PHH2 B1 B2 B3 Si W1 W2 W3 CH1 L1 Potential conflict with Basket Islands SAC (000343) Natura 2000 Sites Interactions with RPM: KE045-087 Ringfort-Rath Interactions with Sensitive Landscape Area Council Consider Area PHH1 B1 B2 B3 L1 C1 M1 M2 M3 PHH2 B1 B2 B3 S1 W1 W2 W3 CH1 L1 Phetential conflict with Costlemaine Harbour SAC (000343) Natura 2000 Sites Interactions with Sensitive Landscape Area Council Consider Area Council Council Consider Area Council			S1 W1 W2 W3
Interactions with RPM: KE051-014 House - 18th/19th century, KE051-003 Hut site, KE051-009002 Livit site, KE051-006002 Clochan, KE051-006002 Clochan, KE051-006002 Clochan, KE051-006002 Clochan, KE051-006002 Clochan, KE051-006003 Lochan, KE051-007001 Lochan, KE051-006003 Lochan, KE051-007003 Lochan, KE051-007003 Lochan, KE051-006003 Lochan, KE051-007003 Lochan, KE051-007003 Lochan, KE051-006003 Lochan, KE05			CH1 CH2 L1
Interactions with RPM: KE051-014 House - 18th/19th century, KE051-003 Hut site, KE051-009002 Livit site, KE051-006002 Clochan, KE051-006002 Clochan, KE051-006002 Clochan, KE051-006002 Clochan, KE051-006002 Clochan, KE051-006003 Lochan, KE051-007001 Lochan, KE051-006003 Lochan, KE051-007003 Lochan, KE051-007003 Lochan, KE051-006003 Lochan, KE051-007003 Lochan, KE051-007003 Lochan, KE051-006003 Lochan, KE05	Potential conflict with Blasket Islands SAC (002172) and Blasket Islands SPA (004008) [Natura 2000 Site	·
005002 Clochan, KE051-005003 Clochan, KE051-002003 Children's burial ground, KE051-00200 Clochan, KE051-002002 Church, KE051-002002 Church, KE051-004004 Chochan, KE051-002002 Church, KE051-002002 Church, KE051-005004 Chochan, KE051-002002 Church, KE051-005005 Clochan, KE051-008003 Hut site, KE051-005004 Hut site, KE051-005004 Hut site, KE051-005004 Hut site, KE051-008004 Hut site, KE051-008002 Hut site, KE051-008002 Hut site, KE051-008003 Hut site, KE051-007003 Hut site, KE051-			001 Clochan, KE051-006002 Clochan, KE051-
- holy well, KE051-004001 Cross-inscribed stone, KE051-005 Cliff-edge fort, KE051-008 Hut site, KE051-008001 Hut site, KE051-0080005 Souterrain, KE051-008001 Hut site, KE051-008000 Hut site, KE051-007001 Hut site, KE051-007003 Hut site, KE051-007001 Hut site, KE051-007000 Hut site, KE051-007000 Hut site, KE051-007000 Souterrain, KE051-008006 Hut site, KE051-007001 Hut site, KE051-007000 Souterrain, KE051-008006 Hut site, KE051-007001 Hut site, KE051-007000 Souterrain, KE051-008006 Hut site, KE051-007001 Hut site, KE051-007001 Hut site, KE051-007000 Souterrain, KE051-008006 Hut site, KE051-007000 Souterrain, KE051-008006 Hut site, KE051-007001 Hut site, KE051-007000 Souterrain, KE051-007000 Hut site, KE051-007000 Hut site, KE051-007000 Souterrain, KE051-007000 Hut site, KE051-007000 Hut site, KE051-007000 Souterrain, KE051-007000 Hut site, KE051-007000 H	005002 Clochan, KE051-005003 Clochan, KE051-002003 Children's burial ground, KE05	1-002 Redundant record, KE051-002001 Castle – unclas	sified, KF051-002002 Church, KF051-004 Ritual s
KEOS1-008001 Hut site, KEOS1-008002 Hut site, KEOS1-008003 Hut site, KEOS1-008004 Hut site, KEOS1-0017 Hut site, KEOS1-012 House - 18th/19th century, KEOS1-013 House - 18th/19th century, KEOS1-007002 Hut site, KEOS1-007002 Hut site, KEOS1-007005 Hut site, KEOS1-007005 Souterrain, KEOS1-008005 Hut site, KEOS1-008006 Hut site, KEOS1-007003 Hut site, KEOS1-015 Standing stone, KEOS1-016 Megalithic structure Interactions with architectural designations: Peig Sayer's House (21305101), An Dail House (21305103), The Kings House (21305106), House (21305104), Puicin Bui House (21305105), House (21305107), H	- holy well KE051-004001 Cross-inscribed stone KE051-005 Cliff-edge fort KE051-006	Clochan KF051-008 Hut site KF051-009 Hut site KF05	1-005004 Hut site KE051-005005 Souterrain
century, KE051-005001 Cliff-edge fort, KE051-007001 Hut site, KE051-007002 Hut site, KE051-007005 Hut site, KE051-007006 Souterrain, KE051-008005 Hut site, KE051-007008 Hut site, KE051-007003 Hut site, KE051-015 Standing stone, KE051-016 Megalithic structure Interactions with architectural designations: Peig Sayer's House (21305101), An Dail House (21305103), The Kings House (21305106), House (21305104), Puicin Bui House (21305105), House 21305107, School (21305108) Interactions with Sensitive Landscape Area Ionad an Bhlascaoid Mhoir Phill B1 B2 B3 L1 Protential conflict with Blasket Islands SAC (002172), Dingle Peninsula SPA (004153) Natura 2000 Site Interactions with Sensitive Landscape Area Cuan an Daingin (Embarkation Point for 125) Phill B1 B2 B3 L1 Phill B1 B2 B3 L1 Phill B1 B2 B3 S1 W1 W2 W3 CH1 L1 Phill B1 B2 B3 S1 W1 W2 W3 CH1 L1 Potential conflict with Mount Brandon SAC (000375), Dingle Peninsula SPA (004153) Natura 2000 site Interactions with Sensitive Landscape Area Inch Strand Phill B1 B2 B3 S1 W1 W2 W3 CH1 L1 Potential conflict with Castlemaine Harbour SAC (000343) Natura 2000 Sites Interactions with RPM:KE045-087 Ringfort-Rath Interactions with Sensitive Landscape Area Rossbeigh Strand Phill B1 B2 B3 L1 Phill B1 B2 B3 L1 C1 M1 M2 M3 Phill B1 B2 B3 S1 W1 W2 W3 CH1 L1 Phill B1 B2 B3 S1 W1 W2 W3 CH1 L1 Phill B1 B2 B3 S1 W1 W2 W3 CH1 L1 Phill B1 B2 B3 S1 W1 W2 W3 CH1 L1 Phill B1 B2 B3 S1 W1 W2 W3	KENS1-008001 Hut site KENS1-008002 Hut site KENS1-008003 Hut site KENS1-008004	Hut site KE051-007 Hut site, KE051-007 Hat site, KE05	10th century KE051-013 House - 18th/10th
KEOS1-008006 Hut site, KEOS1-007003 Hut site, KEOS1-015 Standing stone, KEOS1-016 Megalithic structure Interactions with architectural designations: Peig Sayer's House (21305101), An Dail House (21305103), The Kings House (21305106), House (21305104), Puicin Bui House (21305105), House 21305107, School (21305108) Interactions with Sensitive Landscape Area Ionad an Bhlascaoid Mhoir Potential conflict with Blasket Islands SAC (002172), Dingle Peninsula SPA (004153) Natura 2000 Site Interactions with Sensitive Landscape Area Cuan an Daingin (Embarkation Point for 125) Potential conflict with Mount Brandon SAC (000375), Dingle Peninsula SPA (004153) Natura 2000 site Interactions with Sensitive Landscape Area Inch Strand PHH1 B1 B2 B3 C1 M1 M2 M3 PHH2 B1 B2 B3 C1 M1 M2 W3 CH1 L1 Potential conflict with Castlemaine Harbour SAC (000343) Natura 2000 Sites Interactions with Sensitive Landscape Area Rossbeigh Strand PHH1 B1 B2 B3 L1 PHH1 B1 B2 B3 C1 M1 M2 M3 PHH2 B1 B2 B3 S1 W1 W2 W3 CH1 L1 PHH1 B1 B2 B3 S1 W1 W2 W3 C1 M1 M2 M3 PHH2 B1 B2 B3 S1 W1 W2 W3 C1 M1 M2 M3 PHH2 B1 B2 B3 S1 W1 W2 W3 C1 M1 M2 M3 PH12 B1 B2 B3 S1 W1 W2 W3 C1 M1 M2 M3 PH12 B1 B2 B3 S1 W1 W2 W3 C1 M1 M2 M3 PH12 B1 B2 B3 S1 W1 W2 W3 C1 M1 M2 M3 PH12 B1 B2 B3 S1 W1 W2 W3 C1 M1 W2 W3 C1 W1 W2 W3 C			
Interactions with architectural designations: Peig Sayer's House (21305101), An Dail House (21305103), The Kings House (21305106), House (21305104), Puicin Bui House (21305105), House (21305106), House (21305104), Puicin Bui House (21305105), House (21305106), Hou			-007000 Souterrain, NE051-006005 Hut Site,
A philips and an			(21205104)
Interactions with Sensitive Landscape Area Tonad an Bhlascaoid Mhoir PHH1 B1 B2 B3 L1 PHH1 B1 B2 B3 S1 W1 W2 W3 CH1 L1 Potential conflict with Blasket Islands SAC (002172), Dingle Peninsula SPA (004153) Natura 2000 Site Interactions with Sensitive Landscape Area Cuan an Daingin (Embarkation Point for 125) PHH1 B1 B2 B3 S1 W1 W2 W3 CH1 L1 Potential conflict with Mount Brandon SAC (000375), Dingle Peninsula SPA (004153) Natura 2000 site Interactions with Sensitive Landscape Area Inter Strand PHH1 B1 B2 B3 L1 PHH1 B1 B2 B3 C1 M1 M2 M3 PHH2 B1 B2 B3 S1 W1 W2 W3 CH1 L1 Potential conflict with Castlemaine Harbour SAC (000343) Natura 2000 Sites Interactions with RPM:KE045-087 Ringfort-Rath Interactions with Sensitive Landscape Area Rossbeigh Strand PHH1 B1 B2 B3 L1 PHH1 B1 B2 B3 L1 C1 M1 M2 M3 PHH2 B1 B2 B3 S1 W1 W2 W3 CH1 L1 PHH1 B1 B2 B3 L1 C1 M1 M2 M3 PHH2 B1 B2 B3 S1 W1 W2 W3 CH1 L1 PHH1 B1 B2 B3 L1 C1 M1 M2 M3 PHH2 B1 B2 B3 S1 W1 W2 W3		ouse (21305103), The Kings House (21305106), House ((21305104), Puicin Bui House (21305105), House
Ionad an Bhlascaoid Mhoir PHH1 B1 B2 B3 L1 C1 M1 M2 M3 PHH2 B1 B2 B3 S1 W1 W2 W3 CH1 L1 Potential conflict with Blasket Islands SAC (002172), Dingle Peninsula SPA (004153) Natura 2000 Site Interactions with Sensitive Landscape Area Cuan an Daingin (Embarkation Point for 125) PHH1 B1 B2 B3 L1 C1 M1 M2 M3 PHH2 B1 B2 B3 S1 W1 W2 W3 CH1 L1 Potential conflict with Mount Brandon SAC (000375), Dingle Peninsula SPA (004153) Natura 2000 site Interactions with Sensitive Landscape Area PHH1 B1 B2 B3 L1 PHH1 B1 B2 B3 L1 C1 M1 M2 M3 PHH2 B1 B2 B3 S1 W1 W2 W3 CH1 L1 Potential conflict with Castlemaine Harbour SAC (000343) Natura 2000 Sites Interactions with RPM:KE045-087 Ringfort-Rath Interactions with Sensitive Landscape Area Rossbeigh Strand PHH1 B1 B2 B3 L1 C1 M1 M2 M3 PHH2 B1 B2 B3 S1 W1 W2 W3 CH1 L1 C1 M1 M2 M3 PHH2 B1 B2 B3 S1 W1 W2 W3 C1 M1 M2 M3 PHH2 B1 B2 B3 S1 W1 W2 W3 C1 M1 M2 M3 PHH2 B1 B2 B3 S1 W1 W2 W3 C1 M1 M2 M3 PHH2 B1 B2 B3 S1 W1 W2 W3 CH1 L1 C1 M1 M2 M3 PHH2 B1 B2 B3 S1 W1 W2 W3 CH1 L1 C1 M1 M2 M3 PHH2 B1 B2 B3 S1 W1 W2 W3 CH1 L1 C1 M1 M2 M3 PHH2 B1 B2 B3 S1 W1 W2 W3 CH1 L1 C1 M1 M2 M3 PHH2 B1 B2 B3 S1 W1 W2 W3 CH1 L1 C1 M1 M2 M3 PHH2 B1 B2 B3 S1 W1 W2 W3 CH1 L1 C1 M1 M2 M3 PH42 B1 B2 B3 S1 W1 W2 W3			
Potential conflict with Blasket Islands SAC (002172), Dingle Peninsula SPA (004153) Natura 2000 Site Interactions with Sensitive Landscape Area Cuan an Daingin (Embarkation Point for 125) PHH1 B1 B2 B3 S1 W1 W2 W3 CH1 L1 PHH2 B1 B2 B3 S1 W1 W2 W3 CH1 L1 PHH1 B1 B2 B3 S1 W1 W2 W3 CH1 L1 PHH1 B1 B2 B3 S1 W1 W2 W3 CH1 L1 PHH1 B1 B2 B3 S1 W1 W2 W3 CH1 L1 PHH2 B1 B2 B3 S1 W1 W2 W3 CH1 L1 PHH2 B1 B2 B3 S1 W1 W2 W3 CH1 L1 PHH2 B1 B2 B3 S1 W1 W2 W3 CH1 L1 PHH2 B1 B2 B3 S1 W1 W2 W3 CH1 L1 PHH2 B1 B2 B3 S1 W1 W2 W3 CH1 L1 PHH2 B1 B2 B3 S1 W1 W2 W3 CH1 L1 PHH2 B1 B2 B3 S1 W1 W2 W3 CH1 L1 PHH2 B1 B2 B3 S1 W1 W2 W3 CH1 L1 PHH2 B1 B2 B3 S1 W1 W2 W3 CH1 L1 PHH2 B1 B2 B3 S1 W1 W2 W3 CH1 L1 PHH2 B1 B2 B3 S1 W1 W2 W3 CH1 L1 PHH2 B1 B2 B3 S1 W1 W2 W3 CH1 L1 PHH2 B1 B2 B3 S1 W1 W2 W3 CH1 L1			
Potential conflict with Blasket Islands SAC (002172), Dingle Peninsula SPA (004153) Natura 2000 Site Interactions with Sensitive Landscape Area Cuan an Daingin (Embarkation Point for 125) PHH1 B1 B2 B3 L1 PHH2 B1 B2 B3 S1 W1 W2 W3 CH1 L1 Potential conflict with Mount Brandon SAC (000375), Dingle Peninsula SPA (004153) Natura 2000 site Interactions with Sensitive Landscape Area Inch Strand PHH1 B1 B2 B3 L1 PHH1 B1 B2 B3 L1 PHH1 B1 B2 B3 L1 PHH1 B1 B2 B3 C1 M1 M2 M3 PHH2 B1 B2 B3 S1 W1 W2 W3 CH1 L1 Potential conflict with Castlemaine Harbour SAC (000343) Natura 2000 Sites Interactions with Sensitive Landscape Area Rossbeigh Strand PHH1 B1 B2 B3 L1 PHH1 B1 B2 B3 L1 PHH1 B1 B2 B3 S1 W1 W2 W3	Ionad an Bhlascaoid Mhoir		
Potential conflict with Blasket Islands SAC (002172), Dingle Peninsula SPA (004153) Natura 2000 Site Interactions with Sensitive Landscape Area Cuan an Daingin (Embarkation Point for 125) Potential conflict with Mount Brandon SAC (000375), Dingle Peninsula SPA (004153) Natura 2000 site Interactions with Sensitive Landscape Area Inch Strand PHH1 B1 B2 B3 L1 PHH1 B1 B2 B3 L1 PHH2 B1 B2 B3 S1 W1 W2 W3 CH1 L1 PHH2 B1 B2 B3 S1 W1 W2 W3 CH1 L1 Potential conflict with Castlemaine Harbour SAC (000343) Natura 2000 Sites Interactions with RPM:KE045-087 Ringfort-Rath Interactions with Sensitive Landscape Area Rossbeigh Strand PHH1 B1 B2 B3 L1 PHH1 B1 B2 B3 L1 PHH2 B1 B2 B3 S1 W1 W2 W3 CH1 L1 PHH2 B1 B2 B3 S1 W1 W2 W3 CH1 L1 PHH2 B1 B2 B3 S1 W1 W2 W3 CH1 L1 PHH2 B1 B2 B3 S1 W1 W2 W3 CH1 L1 PHH2 B1 B2 B3 S1 W1 W2 W3 CH1 L1 PHH2 B1 B2 B3 S1 W1 W2 W3 CH1 L1 PHH2 B1 B2 B3 S1 W1 W2 W3 S1 W1 W2 W3		L1	
Potential conflict with Blasket Islands SAC (002172), Dingle Peninsula SPA (004153) Natura 2000 Site Interactions with Sensitive Landscape Area Cuan an Daingin (Embarkation Point for 125) PHH1 B1 B2 B3 L1 PHH1 B1 B2 B3 S1 W1 W2 W3 CH1 L1 Potential conflict with Mount Brandon SAC (000375), Dingle Peninsula SPA (004153) Natura 2000 site Interactions with Sensitive Landscape Area Inch Strand PHH1 B1 B2 B3 L1 PHH1 B1 B2 B3 S1 W1 W2 W3 CH1 L1 Potential conflict with Castlemaine Harbour SAC (000343) Natura 2000 Sites Interactions with RPM:KE045-087 Ringfort-Rath Interactions with Sensitive Landscape Area Rossbeigh Strand PHH1 B1 B2 B3 L1 PHH1 B1 B2 B3 L1 C1 M1 M2 M3 PHH2 B1 B2 B3 S1 W1 W2 W3 CH1 L1 PHH1 B1 B2 B3 L1 PHH1 B1 B2 B3 L1 PHH2 B1 B2 B3 S1 W1 W2 W3 S1 W1 W2 W3			
Interactions with Sensitive Landscape Area Cuan an Daingin (Embarkation Point for 125) PhH1 B1 B2 B3 L1 Potential conflict with Mount Brandon SAC (000375), Dingle Peninsula SPA (004153) Natura 2000 site Interactions with Sensitive Landscape Area Inch Strand PHH1 B1 B2 B3 L1 PHH1 B1 B2 B3 L1 C1 M1 M2 M3 PHH2 B1 B2 B3 S1 W1 W2 W3 CH1 L1 Potential conflict with Castlemaine Harbour SAC (000343) Natura 2000 Sites Interactions with RPM: KE045-087 Ringfort-Rath Interactions with Sensitive Landscape Area Rossbeigh Strand PHH1 B1 B2 B3 L1 C1 M1 M2 M3 PHH2 B1 B2 B3 S1 W1 W2 W3 CH1 L1 C1 M1 M2 M3 PHH2 B1 B2 B3 S1 W1 W2 W3 CH1 L1 C1 M1 M2 M3 PHH2 B1 B2 B3 S1 W1 W2 W3			CH1 L1
Cuan an Daingin (Embarkation Point for 125) PHH1 B1 B2 B3 L1 PHH2 B1 B2 B3 S1 W1 W2 W3 CH1 L1 Potential conflict with Mount Brandon SAC (000375), Dingle Peninsula SPA (004153) Natura 2000 site Interactions with Sensitive Landscape Area Inch Strand PHH1 B1 B2 B3 L1 PHH1 B1 B2 B3 S1 W1 W2 W3 CH1 L1 Potential conflict with Castlemaine Harbour SAC (000343) Natura 2000 Sites Interactions with Sensitive Landscape Area Rossbeigh Strand PHH1 B1 B2 B3 L1 PHH1 B1 B2 B3 S1 W1 W2 W3 CH1 L1 PHH1 B1 B2 B3 S1 W1 W2 W3	Potential conflict with Blasket Islands SAC (002172), Dingle Peninsula SPA (004153) Na	tura 2000 Site	
Cuan an Daingin (Embarkation Point for 125) PHH1 B1 B2 B3 L1 PHH2 B1 B2 B3 S1 W1 W2 W3 CH1 L1 Potential conflict with Mount Brandon SAC (000375), Dingle Peninsula SPA (004153) Natura 2000 site Interactions with Sensitive Landscape Area Inch Strand PHH1 B1 B2 B3 L1 PHH1 B1 B2 B3 S1 W1 W2 W3 CH1 L1 Potential conflict with Castlemaine Harbour SAC (000343) Natura 2000 Sites Interactions with Sensitive Landscape Area Rossbeigh Strand PHH1 B1 B2 B3 L1 PHH1 B1 B2 B3 S1 W1 W2 W3 CH1 L1 PHH1 B1 B2 B3 S1 W1 W2 W3	Interactions with Sensitive Landscape Area		
Potential conflict with Mount Brandon SAC (000375), Dingle Peninsula SPA (004153) Natura 2000 site Interactions with Sensitive Landscape Area PHH1 B1 B2 B3 L1 PHH1 B1 B2 B3 S1 W1 W2 W3 CH1 L1 PHH2 B1 B2 B3 S1 W1 W2 W3 CH1 L1 Potential conflict with Castlemaine Harbour SAC (000343) Natura 2000 Sites Interactions with RPM:KE045-087 Ringfort-Rath Interactions with Sensitive Landscape Area Rossbeigh Strand PHH1 B1 B2 B3 L1 PHH1 B1 B2 B3 L1 PHH1 B1 B2 B3 S1 W1 W2 W3 CH W2		PHH1 B1 B2 B3	C1 M1 M2 M3
Potential conflict with Mount Brandon SAC (000375), Dingle Peninsula SPA (004153) Natura 2000 site Interactions with Sensitive Landscape Area Inch Strand PHH1 B1 B2 B3 L1 Potential conflict with Castlemaine Harbour SAC (000343) Natura 2000 Sites Interactions with RPM: KE045-087 Ringfort-Rath Interactions with Sensitive Landscape Area Rossbeigh Strand PHH1 B1 B2 B3 L1 C1 M1 M2 M3 PHH2 B1 B2 B3 C1 M1 M2 W3 CH1 L1 C1 M1 M2 M3 PHH1 B1 B2 B3 L1 PHH1 B1 B2 B3 L1 PHH1 B1 B2 B3 S1 W1 W2 W3 S1 W1 W2 W3 S1 W1 W2 W3			
Potential conflict with Mount Brandon SAC (000375), Dingle Peninsula SPA (004153) Natura 2000 site Interactions with Sensitive Landscape Area Inch Strand PHH1 B1 B2 B3 L1 Potential conflict with Castlemaine Harbour SAC (000343) Natura 2000 Sites Interactions with RPM: KE045-087 Ringfort-Rath Interactions with Sensitive Landscape Area Rossbeigh Strand PHH1 B1 B2 B3 L1 PHH1 B1 B2 B3 S1 W1 W2 W3 S1 W1 W2 W3 S1 W1 W2 W3 S1 W1 W2 W3			
Potential conflict with Mount Brandon SAC (000375), Dingle Peninsula SPA (004153) Natura 2000 site Interactions with Sensitive Landscape Area PHH1 B1 B2 B3 L1 PHH2 B1 B2 B3 S1 W1 W2 W3 CH1 L1 Potential conflict with Castlemaine Harbour SAC (000343) Natura 2000 Sites Interactions with RPM:KE045-087 Ringfort-Rath Interactions with Sensitive Landscape Area Rossbeigh Strand PHH1 B1 B2 B3 L1 PHH1 B1 B2 B3 L1 C1 M1 M2 M3 PHH2 B1 B2 B3 S1 W1 W2 W3 S1 W1 W2 W3 S1 W1 W2 W3			
Inch Strand PHH1 B1 B2 B3 L1 Potential conflict with Castlemaine Harbour SAC (000343) Natura 2000 Sites Interactions with RPM:KE045-087 Ringfort-Rath Interactions with Sensitive Landscape Area PHH1 B1 B2 B3 L1 PHH1 B1 B2 B3 C1 M1 M2 M3 PHH2 B1 B2 B3 CH1 L1 PHH1 B1 B2 B3 L1 PHH1 B1 B2 B3 L1 PHH1 B1 B2 B3 L1 PHH2 B1 B2 B3 S1 W1 W2 W3 S1 W1 W2 W3	Potential conflict with Mount Prandon CAC (00027E) Dingle Penincula CDA (0041E2) No	atura 2000 cita	CHIEL
PHH1 B1 B2 B3 L1 C1 M1 M2 M3 PHH2 B1 B2 B3 S1 W1 W2 W3 CH1 L1 Potential conflict with Castlemaine Harbour SAC (000343) Natura 2000 Sites Interactions with RPM:KE045-087 Ringfort-Rath Interactions with Sensitive Landscape Area Rossbeigh Strand PHH1 B1 B2 B3 L1 C1 M1 M2 M3 PHH2 B1 B2 B3 S1 W1 W2 W3 S1 W1 W2 W3		atura 2000 Site	
Potential conflict with Castlemaine Harbour SAC (000343) Natura 2000 Sites Interactions with RPM:KE045-087 Ringfort-Rath Interactions with Sensitive Landscape Area Rossbeigh Strand PHH1 B1 B2 B3 L1 C1 M1 M2 M3 PHH2 B1 B2 B3 S1 W1 W2 W3		DILLIA DA DO DO	C4 M4 M2 M2
Potential conflict with Castlemaine Harbour SAC (000343) Natura 2000 Sites Interactions with RPM:KE045-087 Ringfort-Rath Interactions with Sensitive Landscape Area Rossbeigh Strand PHH1 B1 B2 B3 L1 C1 M1 M2 M3 PHH2 B1 B2 B3 S1 W1 W2 W3	Inch Strand		C1 M1 M2 M3
Potential conflict with Castlemaine Harbour SAC (000343) Natura 2000 Sites Interactions with RPM:KE045-087 Ringfort-Rath Interactions with Sensitive Landscape Area Rossbeigh Strand PHH1 B1 B2 B3 L1 C1 M1 M2 M3 PHH2 B1 B2 B3 S1 W1 W2 W3		L1	DUULO D4 D0 D0
Potential conflict with Castlemaine Harbour SAC (000343) Natura 2000 Sites Interactions with RPM:KE045-087 Ringfort-Rath Interactions with Sensitive Landscape Area Rossbeigh Strand PHH1 B1 B2 B3 L1 PHH2 B1 B2 B3 S1 W1 W2 W3			
Interactions with RPM:KE045-087 Ringfort-Rath Interactions with Sensitive Landscape Area Rossbeigh Strand PHH1 B1 B2 B3 L1 C1 M1 M2 M3 PHH2 B1 B2 B3 S1 W1 W2 W3			S1 W1 W2 W3
Interactions with Sensitive Landscape Area Rossbeigh Strand PHH1 B1 B2 B3 L1 PHH2 B1 B2 B3 S1 W1 W2 W3			S1 W1 W2 W3
Rossbeigh Strand PHH1 B1 B2 B3 L1 C1 M1 M2 M3 PHH2 B1 B2 B3 S1 W1 W2 W3			S1 W1 W2 W3
Rossbeigh Strand PHH1 B1 B2 B3 L1 C1 M1 M2 M3 PHH2 B1 B2 B3 S1 W1 W2 W3	Potential conflict with Castlemaine Harbour SAC (000343) Natura 2000 Sites Interactions with RPM:KE045-087 Ringfort-Rath		S1 W1 W2 W3
L1 PHH2 B1 B2 B3 S1 W1 W2 W3	Interactions with RPM:KE045-087 Ringfort-Rath		S1 W1 W2 W3
S1 W1 W2 W3	Interactions with RPM:KE045-087 Ringfort-Rath Interactions with Sensitive Landscape Area		S1 W1 W2 W3 CH1 L1
	Potential conflict with Castlemaine Harbour SAC (000343) Natura 2000 Sites Interactions with RPM:KE045-087 Ringfort-Rath Interactions with Sensitive Landscape Area Rossbeigh Strand	PHH1 B1 B2 B3	S1 W1 W2 W3 CH1 L1
	Interactions with RPM:KE045-087 Ringfort-Rath Interactions with Sensitive Landscape Area	PHH1 B1 B2 B3	C1 M1 M2 M3 PHH2 B1 B2 B3

Mountain Stage	PHH1 B1 B2 B3	C1 M1 M2 M3
	L1	PHH2 B1 B2 B3
		S1 W1 W2 W3
		CH1 L1
Potential conflict with Killarney National Park, Macgillycuddy's Reeks and Caragh R	iver Catchment SAC 000365 Tveragh Peninsula SPA (004154	
Interactions with Sensitive Landscape Area	iver eaterment 5/10 000505/ Iveragit i enimodia 5/71 (00 125 i	,
Bray Head	PHH1 B1 B2 B3	C1 M1 M2 M3
	L1	PHH2 B1 B2 B3
		S1 W1 W2 W3
		CH1 L1
Potential conflict with Valencia Harbour/Portmagee Channel SAC (002262), Iverage	n Peninsula SPA (004154) Natura 2000 Sites	
Interactions with RPM: KE087-081 Anomalous Stone Group, KE087-028 Southerrai		
Interactions with Kern. Keooy-oof Anomalous Stone Group, Keooy-ozo Southerfail	11, 112007 002 Iditual Site Holy Well	
Geokaun Mountain	PHH1 B1 B2 B3	C1 M1 M2 M3
SCORGAIT FIOURCAIN	L1	PHH2 B1 B2 B3
		S1 W1 W2 W3
		CH1 L1
Potential conflict with Valencia Harbour/Portmagee Channel SAC (002262), Iveragi	Denincula SPA (004154) Natura 2000 Sites	CHILLI
Interactions with RPM: KE078-021 Hut Site	Treministra Stra (004154) Natura 2000 Sites	
Interactions with Sensitive Landscape Area		
Portmagee Harbour (Embarkation Point for 131)	PHH1 B1 B2 B3	C1 M1 M2 M3
Fortillagee Harbour (Ellibarkation Follit for 151)	L1	PHH2 B1 B2 B3
		S1 W1 W2 W3
		CH1 L1
Chambiel conflict with Malancia Haubern/Deutweene Champel CAC (002262). Turned	- Device v.l. CDA (004154) Net v. 2000 Cites	CHILI
Potential conflict with Valencia Harbour/Portmagee Channel SAC (002262), Iveragl	i reillisula Sta (004134) Natura 2000 Siles	
Interactions with Sensitive Landscape Area	DIIII4 D4 D2 D2	C1 M1 M2 M2
Sceilg Mhichíl	PHH1 B1 B2 B3	C1 M1 M2 M3
	L1	PHH2 B1 B2 B3
		S1 W1 W2 W3
		CH1 L1

Interactions with RPM: KE104A001069 Cross, KE104A001075 Cross, KE104A001024 Cross-slab, KE104A001023 Cross, KE104A001018 Cross, KE104A001084 Cross, KE104A001085 Cross, KE104A001086 Cross-slab KE104A001022 Steps, KE104A001025 Cross-inscribed stone, KE104A001026 Hut site KE104A001028 Cross, KE104A001041 Cross-slab, KE104A001089 Cross, KE104A001095 Cross, KE104A001096 Cross, KE104A001097 Cross, KE104A001097 Cross, KE104A001097 Cross, KE104A001098 Cross, KE104A001099 Cross, KE104A001099 Cross, KE104A001099 Cross, KE104A001099 Cross, KE104A001099 Cross, KE104A001099 Cross, KE104A001037 Clochan, KE104A001038 Clochan, KE104A001039 Church, KE104A001032 Clochan, KE104A001033 Clochan, KE104A001037 Clochan, KE104A001039 Church, KE104A001039 Church, KE104A001042 Church, KE104A001037 Clochan, KE104A001009 Road - road/trackway, KE104A001010 Terrace, KE104A001012 Cross, KE104A001013 Enclosure, KE104A001014 Road - road/trackway KE104A001015 Cross, KE104A001017 Steps, KE104A001020 Platform, KE104A001040 Leacht, KE104A001050 Leacht, KE104A001050 Leacht, KE104A001051 Latrine, KE104A001053 Leacht KE104A001048 Cross, KE104A001049 Cross-slab, KE104A001056 Cross, KE104A001040 Cross, KE104A001048 Cross, KE104A001049 Cross-slab, KE104A001056 Cross, KE104A001104 Cross, KE104A001040 Cross, KE104A001049 Cross-slab, KE104A001105 Cross, KE104A001104 Burial ground, KE104A001068 Cross-slab, KE104A001109 Cross-slab, KE104A001107 Cross-slab, KE104A0011107 Cross-slab, KE104A001107 Cross-slab, KE104A001107

KE104A001118 Cross, KE104A001100 Cross, KE104A001119 Cross, KE104A001120 Cross, KE104A00 KE104A001125 Cross, KE104A001126 Cross, KE104A001128 Cross, KE104A001129 Cross, KE104A00 KE104A001134 Cross, KE104A001135 Cross, KE104A001136 Cross-slab, KE104A001137 Cross, KE104A0 KE104A001145 Cross, KE104A001147 Cross, KE104A001148 Cross, KE104A001152 Cross, KE104A001154 C KE104A001021 Cross-slab, KE104A001045 Cross, KE104A001001 Church, KE104A001002 Shrine, KE104A Standing stone, KE104A001011 Terrace, KE104A001016 Terrace, KE104A001052 Cross, KE104A0010 KE104A001067 Cross, KE104A001068 Cross, KE104A001070 Cross, KE104A001071 Cross, KE104A00 KE104A001077 Cross, KE104A001078 Cross, KE104A001079 Cross, KE104A001080 Cross, KE104A001 KE104A001162 Church, KE104A001163 Terrace Interactions with Sensitive Landscape Area	1121 Cross, KE104A001122 C 1130 Cross, KE104A001131 C 001138 Cross, KE104A001139 ross, KE104A001143 Cross, KE1 001003 Leacht, KE104A001004 54 Cross, KE104A001064 Cro	Cross, KE104A001132 Cross, KE104A001133 Cross, Cross, KE104A001141 Cross, KE104A001142 Cross, 04A001160 Metalworking site, KE104A001158 Leacht, 4 Cross-slab, KE104A001005 Cistern, KE104A001008 cross, KE104A001065 Cross, KE104A001105 Terrace, Cross, KE104A001074 Cross, KE104A001076 Cross,
Kerry Cliffs	PHH1 B1 B2 B3	C1 M1 M2 M3
nerry emis	L1	PHH2 B1 B2 B3
		S1 W1 W2 W3
		CH1 L1
Determinal conflict with Valoria Harbour/Deutropage Channel CAC (0022C2). Transph Designal CDA (0041C4)	Natura 2000 Citas	CHILI
Potential conflict with Valencia Harbour/Portmagee Channel SAC (002262), Iveragh Peninsula SPA (004154)	vatura 2000 Sites	
Interactions with Sensitive Landscape Area	DINIA DA DO DO	C4 M4 M2 ***
Coomanaspic	PHH1 B1 B2 B3	C1 M1 M2 M3
	L1	PHH2 B1 B2 B3
		S1 W1 W2 W3
		CH1 L1
Potential conflict with Valencia Harbour/Portmagee Channel SAC (002262), Iveragh Peninsula SPA (004154)	Natura 2000 Sites	
Interactions with Sensitive Landscape Area		
Cé Bhaile an Sceilg (Embarkation Point for 131)	PHH1 B1 B2 B3	C1 M1 M2 M3
,	L1	PHH2 B1 B2 B3
		S1 W1 W2 W3
		CH1 L1
Potential conflict with Ballinskelligs Bay and Inny Estuary (000335), Iveragh Peninsula SPA (004154) Natura 2	2000 Sites	CITE
Interactions with Sensitive Landscape Area	2000 Sites	
Bá na Scealg	PHH1 B1 B2 B3	C1 M1 M2 M3
ba iia Sceaig		PHH2 B1 B2 B3
	L1	
		S1 W1 W2 W3
		CH1 L1
Potential conflict with Ballinskelligs Bay and Inny Estuary (000335), Iveragh Peninsula SPA (004154) Natura 2 Interactions with RPM: KE097-034001 Fish Palace, KE097-034 Castle-Tower House Interactions with Sensitive Landscape Area	2000 Sites	
Com an Chiste	PHH1 B1 B2 B3	C1 M1 M2 M3
	L1	PHH2 B1 B2 B3
		S1 W1 W2 W3
		CH1 L1
Potential conflict with Killarney National Park, Macgillycuddy's Reeks and Caragh River Catchment SAC 00036 Interactions with Sensitive Landscape Area	5, Iveragh Peninsula SPA (0041	
Cé Bhun an Bhaile (Embarkation Point for 131)	PHH1 B1 B2 B3	C1 M1 M2 M3
Ce biluli ali bilalle (Ellibalkativii Pvilit IVI 131)	L1	PHH2 B1 B2 B3
	FI	
		S1 W1 W2 W3
		CH1 L1

Teach Dhoire Fhíonáin	PHH1 B1 B2 B3 L1	C1 M1 M2 M3 PHH2 B1 B2 B3 S1 W1 W2 W3 CH1 CH2 L1
Potential conflict with Kenmare River SAC (002158), Iveragh Peninsula SPA (004154) Interactions with RPM: KE106-122, KE106-073001 Southerrain, KE106-074 Country H Interactions with architectural designations: Derrynane Abbey Gatelodge (21310602), Interactions with Sensitive Landscape Area	louse, KE106-073	
Kilmakilloge	PHH1 B1 B2 B3 L1	C1 M1 M2 M3 PHH2 B1 B2 B3 S1 W1 W2 W3 CH1 L1
Potential conflict with Kenmare River SAC (002158), Beara Peninsula SPA (004155) N Interactions with Sensitive Landscape Area	atura 2000 sites	
Cork		
Kenmare River View	PHH1 B1 B2 B3 L1	C1 M1 M2 M3 PHH2 B1 B2 B3 S1 W1 W2 W3 CH1 L1
Potential conflict with Kenmare River SAC (002158), Iveragh Peninsula SPA (004154) Interactions with Nationally Important, and Very High Value landscape designations	Natura 2000 Site	
Dooneen	PHH1 B1 B2 B3 L1	C1 M1 M2 M3 PHH2 B1 B2 B3 S1 W1 W2 W3 CH1 L1
Potential conflict with Kenmare River SAC (002158), Beara Peninsula SPA (004155) N Interactions with RPM:CO114-022004 Promontory Fort – Coastal, C0114-022001 Indu Interactions with Nationally Important, and Very High Value landscape designations		
Garinish Point (Embarkation Point for 139)	PHH1 B1 B2 B3 L1	C1 M1 M2 M3 PHH2 B1 B2 B3 S1 W1 W2 W3 CH1 L1
Potential conflict with Kenmare River SAC (002158), Beara Peninsula SPA (004155) N Interactions with Nationally Important, and Very High Value landscape designations	atura 2000 sites	· ·
Dursey Island	PHH1 B1 B2 B3 L1	C1 M1 M2 M3 PHH2 B1 B2 B3 S1 W1 W2 W3

SEA Environmental Report for the		
Gour	PHH1 B1 B2 B3	C1 M1 M2 M3
	L1	PHH2 B1 B2 B3
		S1 W1 W2 W3
		CH1 L1
otential conflict with Kenmare River SAC (002158), Beara Peninsula SPA (004155) Natura 200	0 sites	
nteractions with Nationally Important, and Very High Value landscape designations	DINIA DA DO DO	C4 M4 M2 M2
astletownbere Harbour (Embarkation Point for 141)	PHH1 B1 B2 B3	C1 M1 M2 M3
	L1	PHH2 B1 B2 B3
		S1 W1 W2 W3
		CH1 CH2 L1
otential conflict with Kenmare River SAC (002158), Beara Peninsula SPA (004155) Natura 200		
nteractions with architectural designations: Issie's (House) (20835015), House (20835016), House	ouse (20835017), House (20835018)	
nteractions with Nationally Important, and Very High Value landscape designations		
ontoon Pier (Embarkation Point for 141)	PHH1 B1 B2 B3	C1 M1 M2 M3
	L1	PHH2 B1 B2 B3
		S1 W1 W2 W3
		CH1 L1
Otential conflict with Glanmore Bog SAC (001879), Beara Peninsula SPA (004155) Natura 2000	O site	
nteractions with Nationally Important, and Very High Value landscape designations		
ere Island (west end pier)	PHH1	C1 M1 M2 M3
	B2 B3 L1	PHH2 B2 B3 S1
		W1 W2 W3
		CH1 L1
Potential conflict with Beara Peninsula SPA (004155) Natura 2000 site		CHILI
nteractions with Nationally Important, and Very High Value landscape designations		
ere Island (east end pier)	PHH1 B1 B2 B3	C1 M1 M2 M3
ere Island (east end pier)	L1	PHH2 B1 B2 B3
	L1	S1 W1 W2 W3
		CH1 CH2 L1
	-th-	CHI CHZ LI
Potential conflict with Sheep's Head SAC (000102), Beara Peninsula SPA (004155) Natura 2000	SITE	
nteractions with architectural designations: Boathouse (20912831)		
nteractions with Nationally Important, and Very High Value landscape designations		
Vhiddy Island View	PHH1 B2 B3 L1	C1 M1 M2 M3
		PHH2 B2 B3 S1
		W1 W2 W3
		CH1 L1
nteractions with Nationally Important, and Very High Value landscape designations		
llengarriff Harbour (Embarkation Point for 143)	PHH1 B1 B2 B3	C1 M1 M2 M3
•	L1	PHH2 B1 B2 B3
		S1 W1 W2 W3
		CH1CH2 L1

Blue Pool (Embarkation Point for 143)		
Potential conflict with Glengarriff Harbour and Woodland SAC (000090), Beara Peninsu	ula SPA (004155) Natura 2000 sites	
Interactions with RPM: CO104-002 Midden, CO104-038001 Midden, CO104-038002 Mi		
interactions with Nationally Important, and Very High Value landscape designations	duen, CO10+039 Midden,	
Garinish Island	L CDA (00.4455) N + 2000 II	
Potential conflict with Glengarriff Harbour and Woodland SAC (000090), Beara Peninsu	ula SPA (004155) Natura 2000 sites	
interactions with Nationally Important, and Very High Value landscape designations		
Bantry Harbour (Embarkation Point for 144)	PHH1 B2 B3 L1	C1 M1 M2 M3
		PHH2 B2 B3 S1
		W1 W2 W3
		CH1 L1
Potential conflict with Glengarriff Harbour and Woodland SAC (000090), Sheep's Head	to Toe Head SPA (004156) Natura 2000 site	
interactions with Nationally Important, and Very High Value landscape designations	,	
Whiddy Island	PHH1	C1 M1 M2 M3
·· / · · · ·	B2 B3 L1	PHH2 B2 B3 S1
		W1 W2 W3
		CH1 L1
Potential conflict with Caha Mountains SAC (000093), Beara Peninsula SPA (004155) N	Jatura 2000 sites	VII.2 12.2
Interactions with Nationally Important, and Very High Value landscape designations	ideard 2000 Sites	
Seefin Viewpoint	PHH1 B1 B2 B3	C1 M1 M2 M3
ceim viewpoint	L1	PHH2 B1 B2 B3
		S1 W1 W2 W3
		CH1 L1
Potential conflict with Sheep's Head SAC (000102), Sheep's Head to Toe Head SPA (00	241 F.C.) Natura 2000 eita	CHILI
Interactions with Nationally Important, and Very High Value landscape designations	14130) Natura 2000 Site	
	PHH1 B1 B2 B3	C1 M1 M2 M3
Sheep's Head		
	L1	PHH2 B1 B2 B3
		S1 W1 W2 W3
		CH1 L1
Potential conflict with Sheep's Head SAC (000102), Sheep's Head to Toe Head SPA (00	04156) Natura 2000 site	
interactions with Nationally Important, and Very High Value landscape designations		
Altar	PHH1 B1 B2 B3	C1 M1 M2 M3
	L1	PHH2 B1 B2 B3
		S1 W1 W2 W3
		CH1 L1
Potential conflict with Barley Cove to Ballyrisode Point SAC (001040), Sheep's Head to	Toe Head SPA (004156) Natura 2000 site	
nteractions with Nationally Important, and Very High Value landscape designations	,	
Barley Cove	PHH1	C1 M1 M2 M3
•	B1 B2 B3 L1	PHH2 B1 B2 B3
		S1 W1 W2 W3
		CH1 L1
Potential conflict with Barley Cove to Ballyrisode Point SAC (001040), Sheep's Head to		

Potential conflict with Three Castle Head to Mizen Head SAC (000109), Sheep's Head to Toe Head SPA (0041 Interactions with architectural designations: Mizen Head Signal Tower (20915203), Lighthouse Keeper's House Interactions with Nationally Important, and Very High Value landscape designations Schull Harbour (Embarkation Point for 150,151,152)	PHH1 B1 B2 B3	C1 M1 M2 M2
Interactions with architectural designations: Mizen Head Signal Tower (20915203), Lighthouse Keeper's Hous Interactions with Nationally Important, and Very High Value landscape designations		C1 M1 M2 M3
nteractions with architectural designations: Mizen Head Signal Tower (20915203), Lighthouse Keeper's Housteractions with Nationally Important, and Very High Value landscape designations	L1	PHH2 B1 B2 B3
nteractions with architectural designations: Mizen Head Signal Tower (20915203), Lighthouse Keeper's Houst nteractions with Nationally Important, and Very High Value landscape designations		S1 W1 W2 W3
nteractions with architectural designations: Mizen Head Signal Tower (20915203), Lighthouse Keeper's Housteractions with Nationally Important, and Very High Value landscape designations		CH1 CH2 L1
chull Harbour (Embarkation Point for 150,151,152)		s House (20915206), Building (20915207)
(=====================================	PHH1 B1 B2 B3	C1 M1 M2 M3
	L1	PHH2 B1 B2 B3
		S1 W1 W2 W3
		CH1 L1
otential conflict with Roaring Bay and Islands SAC (000101), Sheep's Head to Toe Head SPA (004156) Natural Nationally Important, and Very High Value landscape designations	ra 2000 sites	
Colla Pier (Embarkation Point for 150a)		
otential conflict with Roaring Bay and Islands SAC (000101), Sheep's Head to Toe Head SPA (004156) Natu	ura 2000 sites	L
nteractions with Nationally Important, and Very High Value landscape designations	ila 2000 sites	
Cape Clear Island	PHH1 B1 B2 B3	C1 M1 M2 M3
upo olear zoiana	L1	PHH2 B1 B2 B3
		S1 W1 W2 W3
		CH1 L1
Potential conflict with Roaring Bay and Islands SAC (000101), Sheep's Head to Toe Head SPA (004156) Natu Interactions with RPM: Church CO153-017002, Ritual Site – Holy Well CO153-018002, Cross-slab CO153-018 Interactions with Nationally Important, and Very High Value landscape designations		
ong Island		
otential conflict with Roaring Bay and Islands SAC (000101), Sheep's Head to Toe Head SPA (004156) Natu	ıra 2000 sites	
nteractions with Nationally Important, and Very High Value landscape designations		
Sherkin Island	PHH1 B1 B2 B3	C1 M1 M2 M3
	L1	PHH2 B1 B2 B3
		S1 W1 W2 W3
		CH1 L1
Potential conflict with Roaring Bay and Islands SAC (000101), Sheep's Head to Toe Head SPA (004156) Natu Interactions with RPM: Promontory Fort – Coastal CO149-018001, Bawn CO149-018003 Interactions with Nationally Important, and Very High Value landscape designations	ra 2000 sites	
Heir Island	PHH1 B1 B2 B3	C1 M1 M2 M3
	L1	PHH2 B1 B2 B3
		S1 W1 W2 W3
		CH1 L1
otential conflict with Roaring Bay and Islands SAC (000101), Sheep's Head to Toe Head SPA (004156) Natu	ra 2000 sites	
nteractions with Nationally Important, and Very High Value landscape designations		
unnamore Pier (Embarkation Point for 152)		
Potential conflict with Roaring Bay and Islands SAC (000101), Sheep's Head to Toe Head SPA (004156) Natu	ra 2000 sites	
interactions with Nationally Important, and Very High Value landscape designations		

SEA Environmental Report for the Wild		
Baltimore Harbour (Embarkation Point for 150,151,152)	PHH1 B1 B2 B3	C1 M1 M2 M3
	L1	PHH2 B1 B2 B3
		S1 W1 W2 W3
		CH1 L1
Potential conflict with Roaring Bay and Islands SAC (000101), Sheep's Head to Toe Head SPA (004:	156) Natura 2000 sites	
Interactions with RPM: Ritual Site – Holy Well CO150-036001	•	
Interactions with Nationally Important, and Very High Value landscape designations		
Inishbeg	PHH1 B1 B2 B3	C1 M1 M2 M3
	L1	PHH2 B1B2 B3
		S1 W1 W2 W3
		CH1 L1
		CHILL
Potential conflict with Lough Hyne Nature Reserve and Environs (000097), Sheep's Head to Toe He	ad SPA (004156) Natura 2000 sites	
Interactions with RPM: Enéosure CO141-114	ad SIA (00 1130) Natara 2000 Sites	
Interactions with Nationally Important, and Very High Value landscape designations		
Lough Hyne	PHH1 B1 B2 B3	C1 M1 M2 M3
Lough nyme	L1	PHH2 B1 B2 B3
	LI	S1 W1 W2 W3
	L CDA (004456) N. I. 2000 'I	CH1 CH2 L1
Potential conflict with Lough Hyne Nature Reserve and Environs (000097), Sheep's Head to Toe He	ad SPA (004156) Natura 2000 sites	
Interactions with architectural designations: Quay/Wharf 20915011		
Interactions with Nationally Important, and Very High Value landscape designations		
Toe Head Bay	PHH1 B1 B2 B3	C1 M1 M2 M3
	L1	PHH2 B1 B2 B3
		S1 W1 W2 W3
		CH1 L1
Potential conflict with Lough Hyne Nature Reserve and Environs (000097), Sheep's Head to Toe He	ad SPA (004156) Natura 2000 sites	
Interactions with Nationally Important, and Very High Value landscape designations	,	
Galley Head	PHH1 B1 B2 B3	C1 M1 M2 M3
•	L1	PHH2 B1 B2 B3
		S1 W1 W2 W3
		CH1 L1
Potential conflict with Kilkeran Lake and Castlefreke Dunes SAC (001061), Galley Head to Duneen F	Point SPA (004190) Natura 2000 sites	
Interactions with Nationally Important, and Very High Value landscape designations	5 5. / (65 1256) Matara 2000 Sites	
Inchydoney Beach	PHH1 B1 B2 B3	C1 M1 M2 M3
anonywoney boddi	L1	PHH2 B1 B2 B3
		S1 W1 W2 W3
		CH1 L1
Potential conflict with Clonakilty Bay SAC (000091), Clonakilty Bay SPA (004081) Natura 2000 sites		CHIEL
Interactions with Nationally Important, and Very High Value landscape designations		
Timoleague Abbey	PHH1 B1 B2 B3	C1 M1 M2 M3
innoicague Abbey	L1	PHH2 B1 B2 B3
	F.1	S1 W1 W2 W3
		CH1 L1
Detertial and interior in Construction February CAC (001220). Construction Brown CAC (001220).	-t 2000 cit	CULTI
Potential conflict with Courtmacsherry Estuary SAC (001230), Courtmacsherry Bay SPA (004219) No	atura 2000 sites	

	the Wha Adamae Way Operational Frogramme	
Interactions with RPM: House - Franciscan Friars CO123-050002, Graveyard CO123-050002	I, Ballaun Stone CO123-050003	
Interactions with Nationally Important, and Very High Value landscape designations		
Old Head of Kinsale	PHH1 B1 B2 B3	C1 M1 M2 M3
	L1	PHH2 B1 B2 B3
		S1 W1 W2 W3
		CH1 CH2 L1
Potential conflict with Courtmacsherry Estuary SAC (001230), Old Head of Kinsale SPA (004	1021) Natura 2000 site	·
Interactions with RPM: Signal Tower CO137-008	•	
Interactions with architectural designations: Signal Tower (20913706)		
Interactions with Nationally Important, and Very High Value landscape designations		